PAYABLE	<i>TO:</i>	VILLAGE OF JOHNSON
MAIL	TO:	PO BOX 603
		JOHNSON VT 05656

TAX BILL

802-635-2611

PARCEL	ID		BILL	DATE	TAX	YEAR
105-040.			09/20	/2023	2023	
Location:	60	ST	JOHNS	ST		

Description: 0.2 AC & DUPLEX

OWNER 1159 FOOTE BROOK ROAD LLC 1159 FOOTE BROOK RD JOHNSON VT 04545

SPAN # 336-104-10886 SCL CODE: 104 TOTAL PARCEL ACRES

0.20

FOR INCOME TAX PURPOSES

	ASSES	SED VALUE								
REAL		162,900								
	TAXABLE VALU									
GRAND	LIST VALUES	1,629.00								
	MUNI	CIPAL TAXES				E	DUCATIO	N TAXES		
TAX RATE	NAME TA	X RATE x GRAND LIST =	TAXE	S TAX	RATE NAME	TA	X RATE	x GRAND I	JIST =	TAXES
VILL TAX		0.1805 x1,629.00=	294.	03	See revers tax rate ca					
					Payments	ĩ				
				1	08/15/2023	EDUCATI	ON STAT	TE PAYMEN	Т	
				2	/ /			AX SUMMA pal + Ed		
		AL MUNICIPAL TAX	294.0		/ /	TOTAL S	-	L TAX AYMENT		294.03
				4	/ /	TOTAT	NET 07			
	MUNIC	IPAL NET TAX DUE					NET TZ	AN DUE		

PAYMENT DUE	TAX YEAR							
08/15/2023	2023							
OWNER NAME	-							
1159 FOOTE BROOK ROAD LLC								
PARCEL ID								
105-040-								
AMOUNT								
DUE								
AMOUNT								
PAID								

PAYABLE	TO:	

MAIL TO:

VILLAGE OF JOHNSON PO BOX 603

JOHNSON VT 05656

TAX BILL

802-635-2611

PARCEL ID	BILL DATE	TAX	YEAR
500-205.	09/20/2023	2023	

Location: 405 RAILROAD ST Description: 4.72 AC, STORE, OB

OWNER 1159 FOOTE BROOK ROAD LLC 1159 FOOTE BROOK ROAD JOHNSON VT 05656

SPAN # 336-104-10879 SCL CODE: 104 TOTAL PARCEL ACRES

4.72

FOR INCOME TAX PURPOSES

	ASSESSED VA	LUE								
REAL		429,800								
TOTAL T	AXABLE VALUE	429,800								
GRAND L	IST VALUES	4,298.00								
=	MUNICIPAL T	AXES				ED	UCATION	N TAXES		
TAX RATE N	NAME TAX RATE	x GRAND LIST =	TAXE	S TA	K RATE NAME	TAX	RATE	x GRAND	LIST =	TAXES
VILL TAX	0.1805	x4,298.00=	775.	79		se side for alculation i				
					Payments	1				
				1	08/15/2023	EDUCATIO	N STAT	E PAYME	NT	
				2	/ /	м		AX SUMM pal + E	ARY ducation	1
	TOTAL MUN	ICIPAL TAX	775.	3 79	/ /		TOTA	L TAX		775.79
	MUNICIPAL STA	FE PAYMENT		4	/ /	TOTAL ST	ATE PA	TWENI.		
	MUNICIPAL N	TTAX DUE				TOTAL	NET TA	X DUE		
	DE									

PAYMENT DUE	TAX YEAR							
08/15/2023	2023							
OWNER NAME								
1159 FOOTE BROOK ROAD LLC								
PARCEL ID								
500-205-								
AMOUNT								
DUE								
AMOUNT								
PAID								

PAYABLE TO: MAIL TO:		VILLA		OF J DX 603	OHNSON	1	
TAX BI	LL			VT 056			
PARCEL ID	BILL DATE	TAX YEAR		JJ 201.	L		
600-119.	09/20/2023	2023					
Location: 221 LO	WER MAIN W	·			\bigcap		
Description: 5.2	1 AC & COMM	I BLDG			SPAN # 336-10	04-11016	SCL CODE:104 5.21
1159	FOOTE BROOI FOOTE BROOI SON VT 056	K RD			FOR I	NCOME TAX	PURPOSES
ASS	ESSED VALUE						
REAL		253,200					
TOTAL TAXABLE VA	LUE	253,200					
GRAND LIST VALUE	S	2,532.00					
M TAX RATE NAME	UNICIPAL TAXES TAX RATE x G		TAXES	TAX RATE		DUCATION TAX X RATE x GR	ES AND LIST = TAXES
VILL TAX	0.1805	x2,532.00=	457.0	3			

See reverse side for education tax rate calculation information.

EDUCATION STATE PAYMENT

TOTAL STATE PAYMENT

TOTAL NET TAX DUE

TOTAL TAX

TAX SUMMARY

Municipal + Education

457.03

Payments

08/15/2023

1 1

1 1

1

2

3

4

DETACH THE STUB BELOW AND RETURN WITH YOUR PAYMENT

457.03

VILLAGE OF JOHNSON

TOTAL MUNICIPAL TAX

MUNICIPAL STATE PAYMENT

MUNICIPAL NET TAX DUE

PAYMENT DUE	TAX YEAR							
08/15/2023	2023							
OWNER NAME								
1159 FOOTE BROOK ROAD LLC								
PARCEL ID								
600-119-								
AMOUNT								
DUE								
AMOUNT								
PAID								

PAYABLE TO: MAIL TO:		VILLA	-	OF J (0X 603	OHNSON	1		
MALL IV.		JOL		VT 056	56			
TAX BI	L.L.			5-2611				
PARCEL ID	BILL DATE	TAX YEAR						
500-105.	09/20/2023	2023						
Location: 139 RA	ILROAD ST			(
Description: 0.2	8 AC & 3 AP	'T BLDG			SPAN # 336-1(FOTAL PARCEL		SCL CC	DDE:104
PO BO	RAILROAD STI OX 337 SON VT 056!							
				l	FOR 1	INCOME TAX	K PURPOSE	'S
ASS	ESSED VALUE							
REAL		159,700						
TOTAL TAXABLE VA	LUE	159,700						
GRAND LIST VALUE	S	1,597.00						
M TAX RATE NAME	UNICIPAL TAXES TAX RATE x G		TAXES	TAX RATE N		DUCATION TA X RATE x G	XES RAND LIST =	= TAXES
				1				

TAX	RATE	NAME	TAX RATE	x GRAND LIST	= TAXES	TAX	RATE NAME	TAX RATE	хG	RAND LIST	=	TAXES
VILL	TAX		0.1805	x1,597.00=	288.26							
								se side for educat alculation informa				
						1	Payments 08/15/2023	EDUCATION STA	TE P.	AYMENT		
						2	/ /			SUMMARY + Educa	ation	
				IICIPAL TAX	288.26	3	/ /	TOT. TOTAL STATE P	AL TZ			288.26
				ATE PAYMENT IET TAX DUE		4	/ /	TOTAL STATE P				
			DET	TACH THE STUB	BELOW AND RE	TURI	WITH YOUR	PAYMENT				

PAYMENT DUE	TAX YEAR							
08/15/2023	2023							
OWNER NAME								
139 RAILROAD STREET LP								
PARCEL ID								
500-105-								
AMOUNT								
DUE								
AMOUNT								
PAID								

PAYABLE (MAIL (JC VILL	AGE PO BO DHNSON)X 6	03	NSON	1		
THY	. D.L.			802-63	85-2	611				
PARCEL	ID	BILL DATE	TAX YEAR)						
500-110.		09/20/2023	2023)						
Location: Descriptio		ILROAD ST 5 AC & 4 AP	PT BLDG				# 336-1(L PARCEL	04-11006 ACRES	SCL CODI	E:104 0.25
OWNER	C/O 1 8306	RRJ LLC PEGGY BROWN WILSHIRE B RLY HILLS C.	LVD #1809							
							FOR 1	INCOME TAX	PURPOSES	
	ASS	ESSED VALUE						-		
REAL TOTAL TAX	ART. F 1/2		217,700 217,700							
GRAND LIS			2,177.00							
		UNICIPAL TAXES						DUCATION TAX		
TAX RATE NAM	E	TAX RATE x G	x2,177.00=	TAXES 392.9	1	RATE NAME	TA	X RATE x GF	AND LIST =	TAXES
							rse side for calculation	education information.		
					1	Payments 08/15/2023	EDUCATI	ON STATE PA	YMENT	
					2	/ /			UMMARY + Educatio	on 392.95
	MUNIC	OTAL MUNICIE CIPAL STATE E NICI <u>PAL NET T</u>	PAYMENT	392.95	4	/ /		TATE PAYMEN <u>N</u> ET TAX DU	IT	
		DETACH	THE STUB BE	LOW AND R	ETURN	WITH YOUR	PAYMENT			

PAYMENT DUE	TAX YEAR						
08/15/2023	2023						
OWNER NAME							
146 RRJ LLC							
PARCEL ID							
500-110-							
AMOUNT							
DUE							
AMOUNT							
PAID							

PAYABLE MAIL			VILL.	AGE PO B OHNSON	OX (503		NSON	1			
	. DLI			802-6	35-2	2613	1					
PARCEL	ID	BILL DA	TE TAX YEAR)								
200-082.		09/20/20	23 2023]								
Location: Descripti				-				# 336-10 L PARCEL			SCL COD	E:104 0.20
OWNER	C/O J 200 W	OUTE 100 ASON KNE HITE BIR SVILLE V	CHT									
								FOR I	NCOME	TAX P	URPOSES	
(ASSE	SSED VAL	ιŪΈ									
REAL TOTAL TAX	ABLE VA	LUE	137,500 137,500	-								
GRAND LIS	T VALUE	S	1,375.00									
\geq	MU	NICIPAL TA	XES	I				Е	DUCATIO	N TAXES		=
TAX RATE NAM	E	TAX RATE 0.1805	x GRAND LIST = x1,375.00=	TAXE		RATE					D LIST =	TAXES
							x rate c	se side for alculation	informat	ion.		
					1	08/1	15/2023	EDUCATIO		E PAYM		
			CIPAL TAX	248.	3		/ /		Munici		Educatio	on 248.19
	MUNIC	IPAL STAT	E PAYMENT	240.	4		/ /	TOTAL ST TOTAL	TATE PA NET TA			
		DETA	CH THE STUB B	LOW AND	RETURN	WIT	H YOUR	PAYMENT				

PAYMENT DUE	TAX YEAR							
08/15/2023	2023							
OWNER NAME								
148 ROUTE 100C LLC								
PARCEL ID	PARCEL ID							
200-082-								
AMOUNT								
DUE								
AMOUNT								
PAID								

Location: 55 LOWER MAIN Description: .27 AC, DWI OWNER 1835 LLC 168 SUMMIT S	ATE TAX YEAR 023 2023 E L & (IA 100-057	802-63 7 .69AC)	85-261	SPAN :	# 336-104-117 PARCEL ACRE:		104
100-059. Location: 55 LOWER MAIN Description: .27 AC, DWI OWNER 1835 LLC 168 SUMMIT S	023 2023 E L & (IA 100-057	7 .69AC)					104
Location: 55 LOWER MAIN Description: .27 AC, DWI OWNER 1835 LLC 168 SUMMIT S	E L & (IA 100-057	7 .69AC)					104
Description: .27 AC, DWI OWNER 1835 LLC 168 SUMMIT S	L & (IA 100-057	7.69AC)					104
168 SUMMIT S							0.96
DUDI TNOTON I	T 05401			1			
BURLINGTON V							
					FOR INCOME	TAX PURPOSES	 د
ASSESSED VA	LUE						$ \longrightarrow$
REAL	249,600						
TOTAL TAXABLE VALUE	249,600						
GRAND LIST VALUES	2,496.00						
MUNICIPAL T TAX RATE NAME TAX RATE		TAXES	TAX RATE	NAME	EDUCATIC	N TAXES x GRAND LIST =	TAXES
VILL TAX 0.1805	x GRAND LIST =	450.53	3 s	ee revers	se side for educat:	ion	IAABS
			Payme 1 08/	15/2023	EDUCATION STA		
MUNICIPAL STA MUNICIPAL N		450.53	3	/ /	Munici TOTA TOTAL STATE PA TOTAL NET TA		450.53

PAYMENT DUE	TAX YEAR							
08/15/2023	2023							
OWNER NAME								
1835 LLC								
PARCEL ID	PARCEL ID							
100-059-								
AMOUNT								
DUE								
AMOUNT								
PAID								

PAYABLE MAIL			JC VILL	AGE PO DHNSO	вох	603		NSON
				802-	635-	2611	L	
PARCEL	ID	BILL DATE	TAX YEAR)				
100-115.		09/20/2023	3 2023					
Location:	201 LO	WER MAIN E	1				\bigcap	
Descripti	on: 0.4	6 AC & STO	DRE/1 APT				SPAN	# 336-104-10128 SCL CODE:104
OWNER	14 SU	IOHNSON LL INSET DR RBURY VT					TOTAL	L PARCEL ACRES 0.46
								FOR INCOME TAX PURPOSES
	ASSI	ESSED VALU	Έ					
			249,100	-				
TOTAL TAX			249,100					
GRAND LIS			2,491.00					
/ TAX RATE NAM		JNICIPAL TAX TAX RATE x	ES GRAND LIST =	TAX	ES TAX	K RATE	NAME	EDUCATION TAXES TAX RATE x GRAND LIST = TAXES
VILL TAX		0.1805	x2,491.00=	44	9.63 1 2 3	tax Paymen	k rate ca	TAX SUMMARY Municipal + Education
	т	OTAL MUNIC	IPAL TAX	449			/ /	TOTAL TAX 449.6.
		IPAL STATE			4		/ /	TOTAL STATE PAYMENT
	MUN	ICIPAL NET						TOTAL NET TAX DUE
		DETAC	H THE STUB BE	CLOW AND	RETUR	RN WITI	H YOUR	R PAYMENT

PAYMENT DUE	TAX YEAR							
08/15/2023	2023							
OWNER NAME								
201 JOHNSON LLC								
PARCEL ID								
100-115-								
AMOUNT								
DUE								
AMOUNT								
PAID								

PAYABLE TO: MAIL TO:		VILL2	AGE (PO BC PHNSON	X 603	3	NSON	
TAX BI			802-63	5-261	L 1		
PARCEL ID	BILL DATE	TAX YEAR					
100-055.	09/20/2023	2023					
Location: 51 LOW Description: .87		ES (MILL)				# 336-104-10571 _ PARCEL ACRES	SCL CODE:104 0.87
	LLC SUMMIT STRE INGTON VT						
						FOR INCOME TA	X PURPOSES
ASS	ESSED VALUE						
		766,600					
TOTAL TAXABLE VA		7,666.00					
	UNICIPAL TAXES					EDUCATION T	AXES
TAX RATE NAME	TAX RATE x G		TAXES	TAX RAT	E NAME	TAX RATE x (
VILL TAX	0.1805	x7,666.00=	1,383.71			se side for education alculation information	
					aents 3/15/2023	EDUCATION STATE P	PAYMENT
				2	/ /	Municipal	SUMMARY + Education
	TOTAL MUNICIE		1,383.71	-	/ /	TOTAL I TOTAL STATE PAYM	• • • • • •
	CIPAL STATE P NICIPAL NET I			4	/ /	TOTAL STATE PAYME TOTAL NET TAX I	
		THE STUB BE	LOW AND RE	STURN WI	TH YOUR)

PAYMENT DUE	TAX YEAR							
08/15/2023	2023							
OWNER NAME								
2023 LLC								
PARCEL ID								
100-055-								
AMOUNT								
DUE								
AMOUNT								
PAID								

PAYABLE TO:

MAIL TO:

VILLAGE OF JOHNSON PO BOX 603

JOHNSON VT 05656

TAX BILL

802-635-2611

PARCEL ID	BILL DATE	TAX YEAR
600-164.	09/20/2023	2023

Location: 384 LOWER MAIN W Description: 1.9 AC & DWL

OWNER 384 LOWER MAIN STREET WEST LLC 50 REEN DR HYDE PARK VT 05655

SPAN # 336-104-11024 SCL CODE: 104 TOTAL PARCEL ACRES

1.90

FOR INCOME TAX PURPOSES

	ASSESSED VA	LUE								
REAL		191,500								
TOTAL T	AXABLE VALUE	191,500								
GRAND L	IST VALUES	1,915.00								
	MUNICIPAL T	AXES				ED	UCATION	TAXES		
TAX RATE N	IAME TAX RATE	x GRAND LIST =	TAXES	S TAX R	ATE NAME	TAX	RATE	x GRAND	LIST =	TAXES
VILL TAX	0.1805	345.	66		se side for alculation i					
				Pa	ayments]				
				1	08/15/2023	EDUCATIO	N STATI	E PAYMEN	IT	
				2	/ /	М		X SUMMA al + Ec	ARY lucation	
		ICIPAL TAX	345.6	56	/ /	TOTAL ST	TOTAI ATE PAY			345.66
	MUNICIPAL STA			4	/ /					
l	MUNICIPAL NI	ET TAX DUE		1		TOTAL 1	NET TA	X DUE		
		ACH THE STUB BELO			WTRH VOID			-		

PAYMENT DUE	TAX YEAR							
08/15/2023	2023							
OWNER NAME								
384 LOWER MAIN STREET WEST LLC								
PARCEL ID	PARCEL ID							
600-164-								
AMOUNT								
DUE								
AMOUNT								
PAID								

PAYABLE MAIL			VI		AGE PO E HNSON	SOX	603		NSON	
					802-6	35-	2611	L		
PARCEL	ID	BILL DA	TE TAX	YEAR						
500-035.		09/20/20	2023 2023	J						
Location: Descripti									# 336-104-11008 SC	L CODE: 104 0.13
OWNER	PO BO	X 33	STREET L	LC						
									FOR INCOME TAX PURE	POSES
	ASSI	ESSED VA	LUE							
REAL				3,500						
TOTAL TAX		-		3,500						
GRAND LIS				35.00						
' TAX RATE NAM		NICIPAL T. TAX RATE	AXES X GRAND L	IST =	TAXE	S TAX	RATE	NAME	EDUCATION TAXES TAX RATE x GRAND LI	IST = TAXES
VILL TAX		0.1805	x1,935	.00=	349	. 27	taz Payme:	k rate ca	se side for education alculation information. EDUCATION STATE PAYMENT	
	MUNIC	IPAL STAT	ICIPAL TAN TE PAYMEN ST TAX DUI ACH THE S	T E	349. LOW AND	4	N WIT	/ / / / / /	TAX SUMMAN Municipal + Edu TOTAL TAX TOTAL STATE PAYMENT TOTAL NET TAX DUE PAYMENT	

PAYMENT DUE	TAX YEAR							
08/15/2023	2023							
OWNER NAME								
59 RAILROAD STREET LLC								
PARCEL ID								
500-035-								
AMOUNT								
DUE								
AMOUNT								
PAID								

PAYABLE TO: MAIL TO: TAX BII		JC JC	AGE PO B DHNSON	OX 6	03	NSON			
			802-6	35-2	611				
PARCEL ID	BILL DATE	TAX YEAR							
500-050.	09/20/2023	2023							
Location: 78 RAII Description: 0.37		BLDG				# 336-104- . PARCEL AC		SCL CODE	:104 0.37
PO BO	ILROAD STRE X 33 TT VT 0568	_							
						FOR INC	OME TAX	PURPOSES	
ASSE	SSED VALUE					•			
REAL TOTAL TAXABLE VAN	LUE —	227,800 227,800							
GRAND LIST VALUES	3	2,278.00							
	NICIPAL TAXES TAX RATE x GH	RAND LIST =	TAXES	5 TAX	RATE NAME	EDUC. TAX R	ATION TAXE	S AND LIST =	TAXES
VILL TAX	0.1805	x2,278.00=	411.	1 2	tax rate c Payments 08/15/2023 / /	se side for edu alculation inf EDUCATION Mun	STATE PAY TAX SU		n
T	OTAL MUNICIPA	AL TAX	411.1	.8	/ /		TOTAL TAX		411.18
	IPAL STATE P. ICI <u>PAL NET T</u> A			4	/ /	TOTAL STAT TOTAL NE	E PAYMENT T TAX DUE		
	DETACH	THE STUB BE	LOW AND	RETURN	WITH YOUR	PAYMENT			

PAYMENT DUE	TAX YEAR						
08/15/2023	2023						
OWNER NAME							
78 RAILROAD STREET LLC							
PARCEL ID							
500-050-							
AMOUNT							
DUE							
AMOUNT							
PAID							

VILLAGE OF JOHNSON PO BOX 603 PAYABLE TO: MAIL TO:

JOHNSON VT 05656

TAX BILL

802-635-2611

PARCEL ID	BILL DATE	TAX	YEAR
105-055.	09/20/2023	2023	

Location: 89 ST JOHNS ST Description: 0.27 AC & 4 APT BLDG

OWNER 89 ST JOHNS STREET LLC PO BOX 33 WOLCOTT VT 05680

SPAN # 336-104-10944 SCL CODE: 104 TOTAL PARCEL ACRES

0.27

FOR INCOME TAX PURPOSES

		ASSESSED VAI	LUE									
REAL			274,000									
-		BLE VALUE	274,000									
GRAND	LIST	VALUES	2,740.00									
TAX RATE	NAME	MUNICIPAL TA TAX RATE	XES x GRAND LIST =	TAX	KES	TAX F	ATE NAME	1	EDUCATIO	ON TAXES x GRAND	LIST =	TAXES
VILL TAX		0.1805	x2,740.00=	49	4.57				for educat on informa			
					-	р 1 2	ayments 08/15/2023 / /	EDUCA		TE PAYMI TAX SUMI		
		TOTAL MUNI MUNICIPAL STAT		494	4.57	3	· · ·	TOTAL	Munici	ipal + 1 AL TAX	Educatio	n 494.57
		MUNICIPAL NE	T TAX DUE						AL NET T	AX DUE		

PAYMENT DUE	TAX YEAR							
08/15/2023	2023							
OWNER NAME	÷							
89 ST JOHNS STREET LLC								
PARCEL ID								
105-055-								
AMOUNT								
DUE								
AMOUNT								
PAID								

PAYABLE	TO:	

MAIL TO:

VILLAGE OF JOHNSON PO BOX 603

JOHNSON VT 05656

TAX BILL

802-635-2611

PARCEL ID	BILL DATE	TAX YEAR
600-010.	09/20/2023	2023
)

Location: 12 LOWER MAIN W Description: 0.12 AC & RESTAURANT/1 APT

OWNER ACE JOHNSON PROPERTIES LLC 998 SOUTH MAIN STREET STOWE VT 05672

SPAN # 336-104-10925 SCL CODE: 104 TOTAL PARCEL ACRES

0.12

FOR INCOME TAX PURPOSES

		ASSESSI	ED VAI	LUE											
REAL				20	6,400										
TOTAL	TAXAI	BLE VALUE	1	20	6,400										
GRAND	LIST	VALUES		2,0	64.00										
		MUNIC	IPAL TA	AXES							EDUCAT	ION TAXES			
TAX RATE	NAME	TAX	RATE	x GRAND I	IST =	TAX	ES 1	TAX R	ATE NAME		TAX RAT	E x GRAN	D LIST	=	TAXES
VILL TAX			0.1805	x2,06	4.00=	37.	2.55		tax rate	erse side calculati					
								Р	ayments						
]	<u>_</u>	08/15/202	3 EDUCA	TION SI	ATE PAYM	ENT		
							2	2	/ .	/	Munio	TAX SUM		tion	
								3	1.	/		TAL TAX			372.55
		-		CIPAL TA		372	.55			TOTAT	-	PAYMENT			
		MUNICIPA		_			4		/ .	/					
		MUNICI	PAL NE	T TAX DU	E					TOT	AL NET	TAX DUE			
			DETA	ACH THE S	TUB BE	LOW AND	RET	URN	WITH YOU	JR PAYME	NT				

PAYMENT DUE	TAX YEAR					
08/15/2023	2023					
OWNER NAME						
ACE JOHNSON PROPERTIES LLC						
PARCEL ID						
600-010-	600-010-					
AMOUNT						
DUE						
AMOUNT						
PAID						

PAYABLE TO:

MAIL TO:

VILLAGE OF JOHNSON PO BOX 603

JOHNSON VT 05656

TAX BILL

 PARCEL ID
 BILL DATE
 TAX YEAR

 410-115.
 09/20/2023
 2023

Location: 299 SCHOOL ST Description: 4.65 AC & DWL

OWNER ALOISIO GIAN J 299 SCHOOL ST JOHNSON VT 05656

(HOUSESITE TAX INFORMATION	1
SPAN # 336-104-10061 SCL COD	E:104
TOTAL PARCEL ACRES	4.65
HOUSESITE VALUE 18	87 , 700
HOUSESITE EDUCATION TAX	
HOUSESITE MUNICIPAL TAX	338.80
HOUSESITE TOTAL TAX	338.80
FOR INCOME TAX PURPOSES	

(A	SSESSED VA	LUE								
REAL			193,500								
		173 T TTP	103 500								
TOTAL	TAXABLE	VALUE	193,500								
GRAND	LIST VA	LUES	1,935.00								
=		MUNICIPAL T	AXES				E	DUCATIO	N TAXES		
TAX RATE	NAME	TAX RATE	x GRAND LIST =	TAX	ES	TAX RATE NAME	TA	X RATE	x GRAND	LIST =	TAXES
VILL TAX		0.1805	x1,935.00=	34	9.27						
						See reve	rse side for	educati	on		

tax rate calculation information.

Payments EDUCATION STATE PAYMENT 08/15/2023 1 2 TAX SUMMARY 1 1 Municipal + Education 3 / / TOTAL TAX 349.27 TOTAL MUNICIPAL TAX 349.27 TOTAL STATE PAYMENT MUNICIPAL STATE PAYMENT 4 MUNICIPAL NET TAX DUE TOTAL NET TAX DUE DETACH THE STUB BELOW AND RETURN WITH YOUR PAYMENT

PAYMENT DUE	TAX YEAR
08/15/2023	2023
OWNER NAME	1
ALOISIO GIAN J	
PARCEL ID	
410-115-	
AMOUNT	
DUE	
AMOUNT	
PAID	

PAYABLE 1 MAIL 1	<i>:</i>		JC VILL	AGE PO BC DHNSON	X	603		NSON	1				
TAX	BII	ملاب		802-63	85-	261	1						
PARCEL :	ID	BILL DATE	E TAX YEAR	١									
109-010.		09/20/2023	3 2023)									
Location:	12 COLI	LINS HILL	RD				\bigcap						
Descriptio	on: 0.92	LAC&DW	1L				SPAN	# 336-10	4-101	87	SCL CO	DE:104	
							TOTAL	PARCEL	ACRES	5		0.91	
OWNER	ALSEN	PETER											
		LLINS HIL											
	JOHNS	ON VT 05	656										
								FOR I	NCOME	TAX P	URPOSES	5	J
	ASSE	SSED VALU	Е										$ \rightarrow$
REAL			62,100										
			,										ĺ
TOTAL TAX	ABLE VA	LUE	62,100										
GRAND LIST	VALUE:	5	621.00										
		NICIPAL TAX							DUCATIO				=
TAX RATE NAME			GRAND LIST =	TAXES	—	RATE	NAME	TA	X RATE	x GRAN	D LIST =	TA	AXES
VILL TAX		0.1805	x621.00=	112.09	9								
								se side for alculation					
						La	x rate ca	alculation	Informat	1011.			
						Payme	nts]					
					1	08/2	15/2023	EDUCATIO	ON STAI	E PAYM	IENT		
					2		/ /			AX SUM			
					1		, ,	7			Educati	on	
					3		/ /	1 🗳		L TAX	Baacac.		2.09
		OTAL MUNICI IPAL STATE		112.09				TOTAL ST	-				
		IPAL STATE			4		/ /		NET TA				
			H THE STUB BE	LOW AND R	FTUR	N WIT	H YOUR						

PAYMENT DUE	TAX YEAR					
08/15/2023	2023					
OWNER NAME						
ALSEN PETER						
PARCEL ID						
109-010-	109-010-					
AMOUNT						
DUE						
AMOUNT						
PAID						

PAYABLE TO: MAIL TO: TAX BI		VILL2 JC	AGE PO BO DHNSON)X 6	03	INSON	1		
IAA DI.			802-63	85-2	2611				
PARCEL ID	BILL DATE	TAX YEAR							
615-059.	09/20/2023	2023							
Location: 97 PAR Description: TIN					SPA	1 # 336-10	04-11922	SCL CODE:1	.04
97 P2	RSON CHRIS N ARK ST SON VT 0565								
						FOR 1	INCOME TAX	PURPOSES	
ASSI	ESSED VALUE								
REAL		36,900							
TOTAL TAXABLE VA	LUE	36,900							
GRAND LIST VALUE	S	369.00							
TAX RATE NAME	JNICIPAL TAXES TAX RATE x G		TAXES		RATE NAME		DUCATION TAX X RATE x GR		TAXES
VILL TAX	0.1805	x369.00=	66.6	-	See reve	erse side for	education		IALD
				1	tax rate Payments 08/15/202	_	information. ON STATE PA		
MUNIC	OTAL MUNICIP IPAL STATE P ICIPAL NET T.	AYMENT	66.60	2 3 4	/ .	TOTAL S		T	66.60
	DETACH	THE STUB BE	LOW AND R	ETURN	WITH YOU	R PAYMENT			

PAYMENT DUE	TAX YEAR						
08/15/2023	2023						
OWNER NAME							
ANDERSON CHRIS V	ANDERSON CHRIS V						
PARCEL ID							
615-059-	615-059-						
AMOUNT							
DUE							
AMOUNT							
PAID							

PAYABLE ' MAIL '			VILL. JC	PO	BOX 6	JOH 03 05656	INSON	1		
		- / - /		802-	635-2	611				
PARCEL	ID	BILL DATE	TAX YEAR	١						
209-020.		09/20/2023	2023							
Location:	88 GIL	LEN AVE				\square	HOUSES	SITE TAX IN	FORMATION	
Descriptio	on: 4.9	8 AC & DWL	99 AC VIL	LAGE		SPAN	1 # 336-1	04-10432	SCL CODE	:104
						TOTA	L PARCEL	ACRES		4.98
OWNER	AUDET	RENE								
	88 GI	LLEN AVE				HOUS	SESITE ED	UCATION TA	x	
	JOHNS	SON VT 050	556					NICIPAL TA	x	
						HOUS	SESITE TO			
							FOR	INCOME TAX	PURPOSES	
REAL	ASSI	ESSED VALU	E 12,400					1		
TOTAL TAX	ABLE VA	LUE -	12,400							
GRAND LIS	T VALUE	S	124.00							
	М	JNICIPAL TAXE	S				E	DUCATION TAXE	IS	
TAX RATE NAM	E	TAX RATE x		TAX		RATE NAME	TA	X RATE X GRA	ND LIST =	TAXES
VILL TAX		0.1805	x124.00=	2	1 2		EDUCATI	r education information. ON STATE PAY TAX SU Municipal 4	JMMARY	n
	т	OTAL MUNICI	PAL TAX	2.2	3	/ /	· · · ·	TOTAL TAX		22.38
		IPAL STATE			4	/ /	TOTAL S	TATE PAYMENT	2	
	MUN	ICIPAL NET	TAX DUE			, , ,	TOTAL	NET TAX DUE	2	
		DETACH	I THE STUB BE	LOW AND	RETURN	WITH YOU	R PAYMENT			

PAYMENT DUE	TAX YEAR						
08/15/2023	2023						
OWNER NAME	÷						
AUDET RENE	AUDET RENE						
PARCEL ID							
209-020-	209-020-						
AMOUNT							
DUE							
AMOUNT							
PAID							

PAYABLE TO:

MAIL TO:

VILLAGE OF JOHNSON PO BOX 603

JOHNSON VT 05656

802-635-2611

TAX BILL

PARCEL ID	BILL DATE	TAX YEAR
500-025.	09/20/2023	2023

Location: 43 RAILROAD ST Description: 0.8 AC & DWL

OWNER AUPPERLEE RICHARD & PAMELA PO BOX 58 JOHNSON VT 05656

HOUSESITE TAX INFORMATION	1
SPAN # 336-104-10034 SCL COD	E:104
TOTAL PARCEL ACRES	0.80
HOUSESITE VALUE 13	35,000
HOUSESITE EDUCATION TAX	
HOUSESITE MUNICIPAL TAX	243.68
HOUSESITE TOTAL TAX	243.68
FOR INCOME TAX PURPOSES	

.68

[ASSESSED V	ALUE							
REAL			135,000							
		BLE VALUE	135,000							
GRAND	LIST	VALUES	1,350.00							
		MUNICIPAL	TAXES				EDUC	ATION	TAXES	
TAX RATE	E NAME	TAX RATE	x GRAND LIST =	TA	XES	TAX RATE NAME	TAX R	ATE 3	K GRAND LIST =	TAXES
VILL TAX		0.1805	x1,350.00=	24	13.68		se side for ec alculation inf			
					-	Payments 1 08/15/2023	EDUCATION			
1					I	2 / /		11/4	Y STIMMARY	

	2 / /	TAX SUMMARY	
		Municipal + Education	
TOTAL MINICIPAL TAX 243.68	3 / /	TOTAL TAX	243.
		TOTAL STATE PAYMENT	
MUNICIPAL STATE PAYMENT	4 / /		
MUNICIPAL NET TAX DUE		TOTAL NET TAX DUE	
DETACH THE STUB BELOW AND RE	STURN WITH YOUR	PAYMENT	

PAYMENT DUE	TAX YEAR					
08/15/2023	2023					
OWNER NAME						
AUPPERLEE RICHARD & PAMELA						
PARCEL ID						
500-025-	500-025-					
AMOUNT						
DUE						
AMOUNT						
PAID						

PAYABLE	TO:	

MAIL TO:

VILLAGE OF JOHNSON PO BOX 603

JOHNSON VT 05656

TAX BILL

802-635-2611

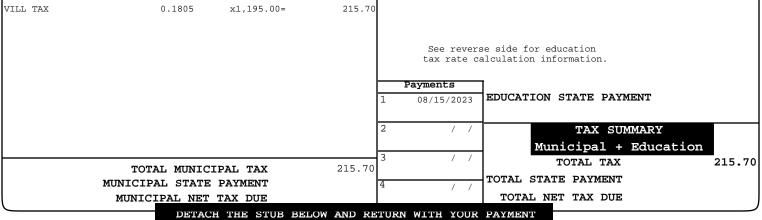
PARCEL ID	BILL DATE	TAX YI	EAR
100-165.	09/20/2023	2023	J

Location: 267 LOWER MAIN E Description: 0.23 AC & DWL

OWNER AUTUMN TERESA DOERING RAKSHA & FREDERICK 267 LOWER MAIN E JOHNSON VT 05656

HOUSESITE TAX INFORMATION	
SPAN # 336-104-10230 SCL CODE: 104	
TOTAL PARCEL ACRES 0.23	
HOUSESITE VALUE 119,500	
HOUSESITE EDUCATION TAX	
HOUSESITE MUNICIPAL TAX 215.70	
HOUSESITE TOTAL TAX 215.70	
FOR INCOME TAX PURPOSES	

ASSESSED	VALUE			
REAL	119,500			
TOTAL TAXABLE VALUE	119,500			
GRAND LIST VALUES	1,195.00			
MUNICIPAI	TAXES		EDUCATION TAXES	
TAX RATE NAME TAX RAT	E x GRAND LIST =	TAXES TAX RATE NAME	TAX RATE x GRAND LIST =	TAXES
VILL TAX 0.18	05 x1 195 00=	215 70		



PAYMENT DUE	TAX YEAR						
08/15/2023	2023						
OWNER NAME							
AUTUMN TERESA	AUTUMN TERESA						
PARCEL ID							
100-165-	100-165-						
AMOUNT							
DUE							
AMOUNT							
PAID							

PAYABLE TO:

MAIL TO:

VILLAGE OF JOHNSON PO BOX 603

JOHNSON VT 05656

TAX BILL

802-635-2611


PARCEL ID	BILL DATE	TAX YEAR
585-005.	09/20/2023	2023

Location: 13 UPPER FRENCH HILL RD Description: 0.78 AC & DW

OWNER BACKUS RALPH E & BARBARA J BACKUS, K, M, T & CHAMBERS, SARAH 13 UPPER FRENCH HILL RD JOHNSON VT 05656

HOUSESITE TAX INFORMATION	1	1
SPAN # 336-104-10040 SCL COD	E:104	
TOTAL PARCEL ACRES	0.78	
HOUSESITE VALUE 12	21,800	
HOUSESITE EDUCATION TAX		
HOUSESITE MUNICIPAL TAX	219.85	
HOUSESITE TOTAL TAX	219.85	
FOR INCOME TAX PURPOSES		

ASSESSED	VALUE			
REAL		121,800		
EXEMPTION				
VETERANS	-	40,000	-	
TOTAL TAXABLE VALUE		81,800		
GRAND LIST VALUES		818.00		



PAYMENT DUE	TAX YEAR							
08/15/2023	2023							
OWNER NAME	OWNER NAME							
BACKUS RALPH E & BARBARA J	BACKUS RALPH E & BARBARA J							
PARCEL ID								
585-005-	585-005-							
AMOUNT								
DUE								
AMOUNT								
PAID								

PAYABLE T MAIL T TAX	0:		VILL.	AGE PO B DHNSON 802-6	OX 6 VT	03 05656	NSON	1		
PARCEL I	D	BILL DATE	TAX YEAR)						
135-010.		09/20/2023	2023							
Location: Description			MH			SPAN		SITE TAX INFO	RMATION SCL CODE:10)4
OWNER	44 CU	R CAROL JRRIER DR SON VT 056	56			HOUSE HOUSE	SITE MU SITE TO	LUE UCATION TAX NICIPAL TAX TAL TAX INCOME TAX PU	19	00 .67 .67
	ASSI	ESSED VALUE	6							
REAL			10,900							
TOTAL TAXA		-	10,900							
	M	JNICIPAL TAXE	S					DUCATION TAXES		\equiv
TAX RATE NAME		TAX RATE x (x109.00=	TAXE 19.		RATE NAME	TA	X RATE x GRAND	LIST =	TAXES
								education information.		
					P 1	Payments 08/15/2023	EDUCATIO	ON STATE PAYME	NT	
					2	/ /	1	TAX SUMM Municipal + B		
		OTAL MUNICI		19.	-		TOTAL S	TOTAL TAX TATE PAYMENT		19.67
	MUN	ICIPAL NET	TAX DUE THE STUB BE					NET TAX DUE		

PAYMENT DUE	TAX YEAR
08/15/2023	2023
OWNER NAME	÷
BAKER CAROL	
PARCEL ID	
135-010-	
AMOUNT	
DUE	
AMOUNT	
PAID	

PAYABLE TO: MAIL TO: TAX BILL	VILL.	PO B DHNSON	OX 6 VT	03 05656	NSON	
		802-6	35-2	611		
PARCEL ID BILL DATE	TAX YEAR)				
200-035. 09/20/2023	2023					
Location: 83 VT RTE 100C Description: 0.18 AC & DWL					# 336-104-11242 L PARCEL ACRES	SCL CODE:104 0.18
OWNER BAKER MARK M BARTON ANGELA						
97 EDEN STREET						
HYDE PARK VT ()5655					
					FOR INCOME TAX	K PURPOSES
ASSESSED VALUE	6					
REAL	217,200					
TOTAL TAXABLE VALUE	217,200					
GRAND LIST VALUES	2,172.00					
MUNICIPAL TAXE TAX RATE NAME TAX RATE X		TAXES	5 TAX F	RATE NAME	EDUCATION TA TAX RATE x G	
VILL TAX 0.1805	x2,172.00=	392.	P	tax rate c	se side for education alculation information.	A VMENT
			1 2 3	08/15/2023	TAX	SUMMARY + Education
TOTAL MUNICI		392.0			TOTAL STATE PAYME	
MUNICIPAL STATE MUNICIPAL NET			4	/ /	TOTAL NET TAX D	
	THE STUB BE	LOW AND	RETURN	WITH YOUR		

PAYMENT DUE	TAX YEAR
08/15/2023	2023
OWNER NAME	
BAKER MARK M	
PARCEL ID	
200-035-	
AMOUNT	
DUE	
AMOUNT	
PAID	

PAYABLE TO: MAIL TO: TAX E	RTT.T.	VILLZ JC	AGE (PO BO DHNSON	X 6	503		NSON	1			
			802-63	5-2	2611						
PARCEL ID	BILL DATE	TAX YEAR									
200-065.	09/20/2023	2023									
	1.51 AC Aker mark m						# 336-10 PARCEL			SCL CODE:	:104 1.51
	7 EDEN STREET YDE PARK VT ()5655									
							FOR	INCOME	TAX PU	IRPOSES	
	ASSESSED VALU	Ξ									
REAL		13,500									
TOTAL TAXABLE	E VALUE	13,500									
GRAND LIST VA	LUES	135.00									
	MUNICIPAL TAXE	S	•				E	DUCATIO	N TAXES		
TAX RATE NAME	TAX RATE x		TAXES	T	RATE 1	IAME	TA	X RATE	x GRAND	LIST =	TAXES
VILL TAX	0.1805	x135.00=	24.37		tax Paymer	rate ca	se side for alculation EDUCATI	informat ON STAI T Munici	ion. 'E PAYME AX SUMM pal + 1		
	TOTAL MUNICI	PAL TAX	24.37	-		, ,			L TAX		24.37
M	UNICIPAL STATE			4		/ /	TOTAL S				
	MUNICIPAL NET							NET TA	X DUE		
	DETACE	I THE STUB BE	LOW AND RE	TURN	WITE	TOUR	PAYMENT				

PAYMENT DUE	TAX YEAR
08/15/2023	2023
OWNER NAME	•
BAKER MARK M	
PARCEL ID	
200-065-	
AMOUNT	
DUE	
AMOUNT	
PAID	

VILLAGE OF JOHNSON PAYABLE TO: MAIL TO: PO BOX 603 JOHNSON VT 05656 TAX BILL 802-635-2611 BILL DATE | TAX YEAR PARCEL ID 09/20/2023 2023 604-270. Location: 970 GOULD HILL HOUSESITE TAX INFORMATION Description: 9.18 AC & DWL (2.52 AC IN VILLAGE) SCL CODE: 104 SPAN #336-104-11570 9.18 TOTAL PARCEL ACRES HOUSESITE VALUE 177,500 OWNER BARCLAY PAULA S HOUSESITE EDUCATION TAX 970 GOULD HILL RD JOHNSON VT 05656 HOUSESITE MUNICIPAL TAX 320.39 HOUSESITE TOTAL TAX 320.39 FOR INCOME TAX PURPOSES ASSESSED VALUE REAL 228,500 228,500 TOTAL TAXABLE VALUE GRAND LIST VALUES 2,285.00 MUNICIPAL TAXES EDUCATION TAXES TAX RATE NAME TAX RATE x GRAND LIST = TAXES TAX RATE NAME TAX RATE x GRAND LIST = TAXES VILL TAX x2,285.00= 412.44 0.1805

See reverse side for education tax rate calculation information.

EDUCATION STATE PAYMENT

TOTAL STATE PAYMENT

TOTAL NET TAX DUE

TAX SUMMARY

Municipal + Education

412.44

TOTAL TAX

Payments

1

2

3

08/15/2023

1 1

1 1

DETACH THE STUB BELOW AND RETURN WITH YOUR PAYMENT

412.44

VILLAGE OF JOHNSON

TOTAL MUNICIPAL TAX

MUNICIPAL STATE PAYMENT MUNICIPAL NET TAX DUE

PAYMENT DUE	TAX YEAR
08/15/2023	2023
OWNER NAME	•
BARCLAY PAULA S	
PARCEL ID	
604-270-	
AMOUNT	
DUE	
AMOUNT	
PAID	

PAYABLE TO: MAIL TO:

134

VILLAGE OF JOHNSON PO BOX 603

JOHNSON VT 05656

802-635-2611

TAX BILL

PARCEL ID	BILL DATE	TAX YEAR
4-115.	09/20/2023	2023

Location: 167 KATY WIN E Description: 2006 REDMAN OAKCREST MH

OWNER BARRY DARREN E & VERONIKA A 167 KATY WIN E JOHNSON VT 05656

TOTAL MUNICIPAL TAX

MUNICIPAL STATE PAYMENT

MUNICIPAL NET TAX DUE

HOUSESITE TAX INFORMATION	1
SPAN # 336-104-11705 SCL COD	E:104
HOUSESITE VALUE	39,500
HOUSESITE EDUCATION TAX	
HOUSESITE MUNICIPAL TAX	71.30
HOUSESITE TOTAL TAX	71.30
FOR INCOME TAX PURPOSES	

EDUCATION STATE PAYMENT

TOTAL STATE PAYMENT

TOTAL NET TAX DUE

TOTAL TAX

TAX SUMMARY

Municipal + Education

71.30

	ASSESSED VA	LUE							
REAL		39,500							
TOTAL TAXAE	BLE VALUE	39,500							
GRAND LIST	VALUES	395.00							
	MUNICIPAL T	AXES			Е	DUCATIO	N TAXES		
TAX RATE NAME	TAX RATE	x GRAND LIST =	TAXES	TAX RATE NAME	TA	X RATE	x GRAND	LIST =	TAXES
VILL TAX	0.1805	x395.00=	71.30						
				See rev	erse side for	educati	lon		
				tax rate	calculation	informat	tion.		

1

2

3

4

71.30

DETACH THE STUB BELOW AND RETURN WITH YOUR PAYMENT

Payments

08/15/2023

1 1

1 1

PAYMENT DUE	TAX YEAR						
08/15/2023	2023						
OWNER NAME							
BARRY DARREN E & VERONIKA A	BARRY DARREN E & VERONIKA A						
PARCEL ID							
134-115-							
AMOUNT							
DUE							
AMOUNT							
PAID							

PAYABLE TO: MAIL TO:		JC VILLZ	AGE PO BO DHNSON	OX 6	03	NSON	
TAX E	BILL		802-6	35-2	611		
PARCEL ID	BILL DATE	TAX YEAR					
581-055.	09/20/2023	2023					
Location: 77- Description:					SPAN	HOUSESITE TAX INFOR # 336-104-11337 SC	MATION CL CODE: 104
7	ARTON JAMES A 7-1 STILL RD OHNSON VT 056	56			HOUSI HOUSI	ESITE VALUE ESITE EDUCATION TAX ESITE MUNICIPAL TAX ESITE TOTAL TAX	139,400 251.62 251.62
	ASSESSED VALUE					FOR INCOME TAX PUR	POSES
REAL		139,400					
TOTAL TAXABLE	E VALUE	139,400					
GRAND LIST VA	LUES	1,394.00					
TAX RATE NAME	MUNICIPAL TAXES TAX RATE x 0		TAXES	TAX F	RATE NAME	EDUCATION TAXES TAX RATE x GRAND I	IST = TAXES
VILL TAX	0.1805	x1,394.00=	251.0	52	See rever	EDUCATION STATE PAYMEN TAX SUMMA Municipal + Education	T
	TOTAL MUNICI	PAL TAX	251.6	3	/ /	TOTAL TAX	251.62
М	UNICIPAL STATE I MUNICIPAL NET I			4	/ /	TOTAL STATE PAYMENT TOTAL NET TAX DUE	
	DETACH	THE STUB BE	LOW AND H	RETURN	WITH YOUR	PAYMENT	

PAYMENT DUE	TAX YEAR
08/15/2023	2023
OWNER NAME	•
BARTON JAMES A	
PARCEL ID	
581-055-	
AMOUNT	
DUE	
AMOUNT	
PAID	

REAL	ASSES	SSED VALUE	E 159,70	00						
REAL			159,70	00						
		_								
TOTAL TAXABI			159,70							
TOTAL TAXABI	VALUES		1,597.							
	VALUES		1,597.0 s	00	AXES TAX	X RATE NAME		DUCATION TAXES		TAXES
GRAND LIST V	VALUES	ICIPAL TAXE	1,597.0 s	00 = T2	AXES TAX 888.26	C RATE NAME				TAXES
GRAND LIST V	VALUES	ICIPAL TAXE	1,597.0 S GRAND LIST	00 = T2		C RATE NAME				TAXES
GRAND LIST V	VALUES	ICIPAL TAXE	1,597.0 S GRAND LIST	00 = T2		See reve	TA erse side for	X RATE X GRAN		TAXES
GRAND LIST V	VALUES	ICIPAL TAXE	1,597.0 S GRAND LIST	00 = T2		See reve tax rate	TA erse side for	X RATE X GRAN		TAXES
GRAND LIST V	VALUES	ICIPAL TAXE	1,597.0 S GRAND LIST	00 = T2	288.26	See reve tax rate Payments	TA erse side for calculation	X RATE X GRAN	ND LIST =	TAXES
GRAND LIST V	VALUES	ICIPAL TAXE	1,597.0 S GRAND LIST	00 = T2		See reve tax rate	TA erse side for calculation	X RATE X GRAN	ND LIST =	TAXES
GRAND LIST V	VALUES	ICIPAL TAXE	1,597.0 S GRAND LIST	00 = T2	288.26	See reve tax rate Payments	TA erse side for calculation 3 EDUCATI	X RATE X GRAN	ND LIST =	TAXES
GRAND LIST V	VALUES	ICIPAL TAXE	1,597.0 S GRAND LIST	00 = T2	288.26	See reve tax rate Payments 08/15/2023	TA erse side for calculation 3 EDUCATIO	X RATE X GRAN c education information. ON STATE PAYM	ND LIST = MENT MMARY	
GRAND LIST V	VALUES MUN T	IICIPAL TAXE AX RATE x (0.1805	1,597.(S GRAND LIST x1,597.00=	00 = T2 = 2	288.26	See reve tax rate Payments 08/15/2023	TA erse side for calculation 3 EDUCATIO	X RATE X GRAN r education information. ON STATE PAYM TAX SUM	ND LIST = MENT MMARY	
GRAND LIST V	VALUES MUN T	ICIPAL TAXE	1,597.(S GRAND LIST x1,597.00=	00 = T2 = 2	288.26	See reve tax rate Payments 08/15/2023	TA erse side for calculation 3 EDUCATI	X RATE X GRAN e education information. ON STATE PAYM TAX SUM Municipal +	ND LIST = MENT MMARY	1

VILLAGE OF JOHNSON PO BOX 603

PAYABLE TO: MAIL TO:

PAYMENT DUE	TAX YEAR
08/15/2023	2023
OWNER NAME	
BASILIERE JENNIFER	
PARCEL ID	
520-045-	
AMOUNT	
DUE	
AMOUNT	
PAID	

PAYABLE TO: MAIL TO:			PO BO)F JOHNSC x 603 vT 05656	N	
TAX B	ILL		802-63	5-2611		
PARCEL ID	BILL DAT	E TAX YEAR				
500-160.	09/20/202	3 2023				
Location: 264	RAILROAD ST			HOUS	SESITE TAX INFORM	MATION
Description: ().58 AC & DWI	L		SPAN # 336	-104-10235 SC	L CODE:104
				TOTAL PARC	EL ACRES	0.58
	ACH GIGI			HOUSESITE	-	86,500
	TVAIN LYDIA				EDUCATION TAX	
	4 RAILROAD S HNSON VT 05			HOUSESITE	MUNICIPAL TAX	156.13
00		10.50			R INCOME TAX PURI	156.13 Poses
A	ASSESSED VALU	IE				
TOTAL TAXABLE	VALUE	155,500				
GRAND LIST VAL	-	1,555.00				
GRAND HIST VAL	MUNICIPAL TAX	-			EDUCATION TAXES	
TAX RATE NAME		GRAND LIST =	TAXES	TAX RATE NAME	TAX RATE x GRAND L	IST = TAXES
VILL TAX	0.1805	x1,555.00=	280.6	See reverse side tax rate calculat:		
				Payments		
				=	TION STATE PAYMENT	ſ
				2 / /	TAX SUMMA Municipal + Ed	
				3 / /		
	TOTAL MUNIC	IPAL TAX	280.6	- , , ,	TOTAL TAX	280.68
	TOTAL MUNIC INICIPAL STATE MUNICIPAL NET	PAYMENT	280.6		TOTAL TAX STATE PAYMENT AL NET TAX DUE	280.68

PAYMENT DUE	TAX YEAR
08/15/2023	2023
OWNER NAME	•
BEACH GIGI	
PARCEL ID	
500-160-	
AMOUNT	
DUE	
AMOUNT	
PAID	

PAYABLE MAIL	<i>TO</i> :		VILL.	AGE PO B DHNSON	OX 6	03	NSON		
TAZ	BII			802-6	35-2	611			
PARCEL	ID	BILL DAT	E TAX YEAR)		-			
604-150.		09/20/202	3 2023]					
Location:	626 GOI	JLD HILL					HOUSESITE T.	AX INFORMATIO	л
Descripti	on: 0.7	9 AC & DWI	L (.73 AC IN	I VIL)		SPAN	# 336-104-105	31 SCL CO	DE:104
						TOTA	L PARCEL ACRES	5	0.79
OWNER	BEACH	I JEFFREY							
	SARGE	INT MORGAN	ſ				ESITE EDUCATIO		
		OULD HILL					ESITE MUNICIPA		
	JOHNS	SON VT 05	656			HOUS	ESITE TOTAL TA		-
							FOR INCOME	TAX PURPOSE:	<u> </u>
REAL	ASSI	ESSED VALU	170,540						
				_					
TOTAL TAX	ABLE VA	LUE	170,540						
GRAND LIS	T VALUE	S	1,705.40						
		NICIPAL TAX					EDUCATIO		
TAX RATE NAM	115	0.1805	GRAND LIST = x1,705.40=	307.		RATE NAME	TAX RATE	x GRAND LIST =	TAXES
					1 2	tax rate	Munici	tion. TE PAYMENT AX SUMMARY .pal + Educat	ion
	Т	OTAL MUNIC	IPAL TAX	307.8	32	/ /	TOTZ	AL TAX	307.82
		IPAL STATE			4	/ /	TOTAL STATE P	AYMENT	
L	MUN	ICIPAL NET	TAX DUE			. ,	TOTAL NET T	AX DUE	J
		DETAC	H THE STUB B	ELOW AND	RETURN	WITH YOU	R PAYMENT		

PAYMENT DUE	TAX YEAR
08/15/2023	2023
OWNER NAME	•
BEACH JEFFREY	
PARCEL ID	
604-150-	
AMOUNT	
DUE	
AMOUNT	
PAID	

PAYABLE TO:

MAIL TO:

VILLAGE OF JOHNSON PO BOX 603

JOHNSON VT 05656

TAX BILL

802-635-2611

PARCEL ID	BILL DATE	TAX YEAR
100-155.	09/20/2023	2023

Location: 261 LOWER MAIN E Description: 0.24 AC & DWL

OWNER BELVAL JOLIE T - LIFE ESTATE PO BOX 278 MORRISVILLE VT 05661

MUNICIPAL NET TAX DUE

HOUSESITE TAX INFORMATION	1
SPAN # 336-104-10731 SCL COD	E:104
TOTAL PARCEL ACRES	0.24
HOUSESITE VALUE	78,100
HOUSESITE EDUCATION TAX	
HOUSESITE MUNICIPAL TAX	140.97
HOUSESITE TOTAL TAX	140.97
FOR INCOME TAX PURPOSES	

TOTAL NET TAX DUE

	ASSES	SED VA	LUE								
REAL			78,100								
	TAXABLE VALU	JE	78,100								
GRAND				l							
TAX RATE		ICIPAL T. X RATE	XXES X GRAND LIST =	TAXE	S TZ	X RATE NAME	2	EDUCATIO	ON TAXES x GRAND LIS	ст =	TAXES
VILL TAX		0.1805	x781.00=	140.	.97	See revers tax rate c					
					1	Payments 08/15/2023	EDUCAT	ION STA	TE PAYMENT		
					2	/ /		Munici	TAX SUMMARY		
	-		ICIPAL TAX FE PAYMENT	140.	-		TOTAL	TOT STATE P	AL TAX AYMENT		140.97

DETACH THE STUB BELOW AND RETURN WITH YOUR PAYMENT

PAI	MENT DUE	TAX YEAR						
08/15/	08/15/2023 2023							
OWNER NAME								
BELVAL JOLIE	C T – LIFE ESTATE							
PARCEL ID								
100-155-								
AMOUNT								
DUE								
AMOUNT								
PAID								

PAYABLE TO: MAIL TO: TAX BI		VILL7 JO	AGE PO BC HNSON	X (603		N		
IAA DI			802-63	5-2	2611				
PARCEL ID	BILL DAT			•					
500-155.	09/20/202	_							
Location: 233 R						UOUCE	SITE TAX INF		
Description: 0.		. (та 515-019	5.53AC	1	CD A	ноозы. N #336-1		SCL CODE:	104
Deberiperoni o.		. (111 515 015		•		AL PARCEI			0.44
OWNER BEN	FORD STEVEN	& JOANN				SESITE VA			,600
233	RAILROAD S	Т			нои	SESITE EI	DUCATION TAX		
JOH	NSON VT 05	656			нои	SESITE MU	JNICIPAL TAX	4	27.06
					нои	SESITE TO			27.06
						FOR	INCOME TAX I	PURPOSES	
AS	SESSED VALU	JE							
TOTAL TAXABLE V	/ALUE	320,000							
GRAND LIST VALU	JES	3,200.00							
	MUNICIPAL TAX						EDUCATION TAXES		
TAX RATE NAME	0.1805	GRAND LIST = x3,200.00=	TAXES	1	RATE NAME	'TA	AX RATE X GRAN	ND LIST =	TAXES
						verse side fo e calculation	r education information.		
					Payments				
				1	08/15/202	23 EDUCATI	ON STATE PAY	MENT	
				2	/	/	TAX SU Municipal +		
	TOTAL MUNIC	ТРАТ. ТАХ	577.60	3	/		TOTAL TAX		577.60
MUN	ICIPAL STATE		577.00	4	/	TOTAL S	TATE PAYMENT		
М	UNICIPAL NET	TAX DUE			/	TOTAL	NET TAX DUE		
	DETAC	H THE STUB BEI	LOW AND RI	TUR	OY HTIW N	UR PAYMENT			

PAYMENT DUE	TAX YEAR							
08/15/2023	2023							
OWNER NAME								
BENFORD STEVEN & JOANN	BENFORD STEVEN & JOANN							
PARCEL ID								
500-155-								
AMOUNT								
DUE								
AMOUNT								
PAID								

PAYABLE MAIL	ТО :	-	VILL.	AGE PO BO DHNSON	XC	603		NSON	1			
TAX	BII			802-63	35-	2611	L					
PARCEL	ID	BILL DATE	E TAX YEAR)								
500-030.		09/20/2023	3 2023]								
Location:	58 RAII	LROAD ST					\bigcap					
Descripti	on: .15	AC, 4 APT	F BLDG				SPAN	# 336-10	04-1049	98 5	SCL CODE	:104
							TOTAL	PARCEL	ACRES			0.15
OWNER	382 L	GHOF PROP ONG BRANC	H CIRCLE									
	MORRI	STOWN VT	05661									
								FOR I	NCOME	TAX PU	IRPOSES	
	ASSE	SSED VALU	E									
REAL			376,300									
TOTAL TAX	ABLE VA	LUE .	376,300	-								
GRAND LIS	T VALUE	5	3,763.00									
\geq	MU	NICIPAL TAX		I				Е	DUCATION	I TAXES		
TAX RATE NAM	E	TAX RATE x	GRAND LIST =	TAXES	TAX	RATE	NAME	TA	X RATE	x GRAND	LIST =	TAXES
VILL TAX		0.1805	x3,763.00=	679.2	22	tax Paymer	rate ca nts .5/2023	se side for alculation	informat	ion. E PAYME		
					3				Municip		MARY Educatio	
		OTAL MUNIC		679.2			, ,		-	L TAX		679.22
		IPAL STATE			4		/ /	TOTAL S				
	MUN	ICIPAL NET							NET TA	X DUE		
		DETAC	H THE STUB BI	ELOW AND R	ETUR	N WITI	H YOUR	PAYMENT				

PAYMENT DUE	TAX YEAR								
08/15/2023	2023								
OWNER NAME	•								
BENINGHOF PROPERTY LLC	BENINGHOF PROPERTY LLC								
PARCEL ID									
500-030-									
AMOUNT									
DUE									
AMOUNT									
PAID									

PAYABLE TO: MAIL TO:	VILLA JO	AGE PO BO PHNSON	OX 60)3	NSON			
TAX BILL		802-6	35-26	511				
PARCEL ID BILL DAT	E TAX YEAR							
133-005. 09/20/202	3 2023							
Location: 39 KATY WIN W								
Description: 1986 HOLLY P.	ARK MH			SPAN	# 336-104	4-10274	SCL CODE:	104
OWNER BENOIT DANIEL 39 KATY WIN W								
JOHNSON VT 05	656							
					FOR IN	ICOME TAX	PURPOSES	
ASSESSED VALU	JE							
REAL	22,400							
EXEMPTION								
VETERANS -	22,400					-		
TOTAL TAXABLE VALUE	0							
GRAND LIST VALUES	0.00							
MUNICIPAL TAX						UCATION TAX		
TAX RATE NAME TAX RATE x	GRAND LIST =	TAXES		ATE NAME	TAX	RATE X GR	AND LIST =	TAXES
					se side for alculation i			
			Ра 1	yments 08/15/2023	EDUCATIO	N STATE PA		
			2	/ /	M		UMMARY + Education	0.00
TOTAL MUNIC		0.0			TOTAL 97	TOTAL TAL ATE PAYMEN		0.00
MUNICIPAL STATE MUNICIPAL NET			4	/ /		NET TAX DU		
	H THE STUB BE	LOW AND	RETURN	WITH YOUR			_	

PAYMENT DUE	TAX YEAR							
08/15/2023	2023							
OWNER NAME	•							
BENOIT DANIEL	ENOIT DANIEL							
PARCEL ID								
133-005-								
AMOUNT								
DUE								
AMOUNT								
PAID								

PAYABLE TO MAIL TO	:	VILLZ JC	PO B	ox e		INSO	N		
TAX	ВТПТ		802-6	35-2	2611				
PARCEL ID	BILL DATE	TAX YEAR							
134-035.	09/20/2023	2023							
Location: 43 Description:					SPAI	1 # 336-1	04-10000	SCL CODE:	104
1	BENOIT JORDAN BENOIT NATASHA 43 KATY WIN E JOHNSON VT 056	556				EOD	TNCOME TAY	DIRDOCEC	
	ASSESSED VALUE	3				FOR .	INCOME TAX	PURPUSES	\longrightarrow
REAL		8,100							
TOTAL TAXABI	LE VALUE	8,100							
GRAND LIST V	ALUES	81.00							
TAX RATE NAME	MUNICIPAL TAXE TAX RATE x (S GRAND LIST =	TAXE	S TAX	RATE NAME		EDUCATION TAX	ES AND LIST =	TAXES
VILL TAX	0.1805	x81.00=	14.		tax rate	erse side fo calculation	r education		
				1	Payments 08/15/202		ON STATE PA		
	TOTAL MUNICI MUNICIPAL STATE		14.	3	/ .	/			14.62
	MUNICIPAL NET		LOW AND		WITH YOU	TOTAL	NET TAX DU		

PAYMENT DUE	TAX YEAR								
08/15/2023	2023								
OWNER NAME									
BENOIT JORDAN	BENOIT JORDAN								
PARCEL ID									
134-035-									
AMOUNT	NT								
DUE									
AMOUNT									
PAID									

PAYABLE T MAIL T TAX		LL	VIL	LAGE PO I JOHNSOI 802-0	BOX 6 N VT	03 05656	NSON			
PARCEL	ID	BILL DAT	E TAX YE	AR						
600-130.		09/20/202	2023							
Location: Descriptio							# 336-104-: PARCEL AC		SCL CODE	:104 0.89
OWNER	C/O (57 R]	STEPHEN CHERRY MT IVER ROAD X JUNCTION	PROPERTIE N VT 0545				FOR INC	ome tax	PURPOSES	
	ASSI	SSED VAL	UE							\longrightarrow
REAL			264,9	00						
TOTAL TAX	ABLE VA	LUE	264,9	00						
GRAND LIST	C VALUE	S	2,649.	00						
TAX RATE NAME		JNICIPAL TAX TAX RATE 2	KES ¢ GRAND LIST	= TAX	ES TAX I	RATE NAME		ATION TAXI ATE X GRA	ES AND LIST =	TAXES
VILL TAX		0.1805	x2,649.00	= 478	3.14 		se side for edu alculation info EDUCATION a	ormation. STATE PA TAX SU	YMENT UMMARY + Educatio	n
	MUNIC	OTAL MUNIC IPAL STATE ICIPAL NET	E PAYMENT TAX DUE	478 3 BELOW AND	4	/ / / /	TOTAL STAT	FOTAL TAX E PAYMEN	K T	478.14

PAYMENT DUE	TAX YEAR								
08/15/2023	2023								
OWNER NAME	•								
BENT STEPHEN	BENT STEPHEN								
PARCEL ID									
600-130-									
AMOUNT									
DUE									
AMOUNT									
PAID									

PAYABLE TO: MAIL TO: TAX E	BILL	VILL.	PO E DHNSON	BOX 6 I VT	03 05656	NSON	
			802-6	535-2	611		
PARCEL ID	BILL DATE	TAX YEAR					
500-040.	09/20/2023	3 2023					
Location: 60 Description:		APT BLDG				# 336-104-11236 PARCEL ACRES	SCL CODE:104 0.26
C 5	ENT STEPHEN M /O CHERRY MT 7 RIVER ROAD SSEX VT 0545	PROPERTIES				FOR INCOME TA	X PURPOSES
	ASSESSED VALU	E					
REAL		183,400					
TOTAL TAXABLE	- E VALUE	183,400					
GRAND LIST VA	LUES	1,834.00					
TAX RATE NAME	MUNICIPAL TAXI TAX RATE x	ES GRAND LIST =	TAXE	S TAX R	ATE NAME	EDUCATION TA TAX RATE x (
VILL TAX	0.1805	x1,834.00=	331	.04	See revers	se side for education	
						alculation information	
				1 1	ayments 08/15/2023	EDUCATION STATE H	PAYMENT
				2	/ /	Municipal	SUMMARY + Education
	TOTAL MUNICI		331.		, ,	TOTAL I TOTAL STATE PAYM	
M	UNICIPAL STATE MUNICIPAL NET			4	/ /	TOTAL NET TAX I	
		H THE STUB BE	LOW AND	RETURN	WITH YOUR		-

PAYMENT DUE	TAX YEAR
08/15/2023	2023
OWNER NAME	•
BENT STEPHEN M	
PARCEL ID	
500-040-	
AMOUNT	
DUE	
AMOUNT	
PAID	

MAIL TO:

VILLAGE OF JOHNSON PO BOX 603

JOHNSON VT 05656

TAX BILL

802-635-2611

PARCEL ID	BILL DATE	TAX	YEAR
105-020.	09/20/2023	2023	

Location: 32 ST JOHNS ST Description: 0.23 AC & 3 APT BLDG

OWNER BERMAN COHEN PARTNERSHIP LLC 4 HARBOR VIEW ROAD SOUTH BURLINGTON VT 05403

SPAN # 336-104-11336 SCL CODE: 104 TOTAL PARCEL ACRES

0.23

FOR INCOME TAX PURPOSES

		ASSESSED VA	ALUE											
REAL			162,300											
TOTAL	TAXAI	3LE VALUE	162,300											
GRAND	LIST	VALUES	1,623.00											
TAX RATE	NAME	MUNICIPAL TAX RATE	TAXES x GRAND LIST =	ТАХ	(ES)	TAX T	RATE NAME	1	EDUCZ TAX RA		TAXES x GRAND	LIST	_	TAXES
VILL TAX		0.1805	x1,623.00=	29	2.95	1 2	See rever tax rate c Payments 08/15/2023 / / /	alculati	on info	ormat:				
		MUNICIPAL STA MUNICIPAL N			2.95	3		-	T STATI AL NET	icir Otai E Pa	Dal + E L TAX YMENT		tion	292.95

PAYMENT DUE	TAX YEAR						
08/15/2023	2023						
OWNER NAME							
BERMAN COHEN PARTNERSHIP LLC							
PARCEL ID							
105-020-							
AMOUNT							
DUE							
AMOUNT							
PAID							

MAIL TO:

VILLAGE OF JOHNSON PO BOX 603

JOHNSON VT 05656

TAX BILL

802-635-2611

PARCEL ID	BILL DATE	TAX	YEAR
500-045.	09/20/2023	2023	

Location: 77 RAILROAD ST Description: 0.34 AC & 5 APT BLDG

OWNER BERMAN COHEN PARTNERSHIP LLC 4 HARBOR VIEW ROAD SOUTH BURLINGTON VT 05403

SPAN # 336-104-10545 SCL CODE: 104 TOTAL PARCEL ACRES

0.34

FOR INCOME TAX PURPOSES

ASSESSED VA	LUE			
REAL	253,700			
TOTAL TAXABLE VALUE	253,700			
GRAND LIST VALUES	2,537.00			
MUNICIPAL 1				EDUCATION TAXES
TAX RATE NAME TAX RATE		TAXES		TAX RATE x GRAND LIST = TAXES
VILL TAX 0.1805	x2,537.00=	457.9	See revers	e side for education llculation information.
			Payments 1 08/15/2023	EDUCATION STATE PAYMENT
			2 / /	TAX SUMMARY Municipal + Education
TOTAL MUN MUNICIPAL STA		457.93	- , ,	TOTAL TAX 457.93 TOTAL STATE PAYMENT
MUNICIPAL N	ET TAX DUE			TOTAL NET TAX DUE

PAYMENT DUE	TAX YEAR
08/15/2023	2023
OWNER NAME	•
BERMAN COHEN PARTNERSHIP LLC	
PARCEL ID	
500-045-	
AMOUNT	
DUE	
AMOUNT	
PAID	

MAIL TO:

VILLAGE OF JOHNSON PO BOX 603

JOHNSON VT 05656

TAX BILL

802-635-2611

PARCEL ID	BILL DATE	TAX	YEAR
600-015.	09/20/2023	2023	

Location: 19 LOWER MAIN W Description: .22 AC & 2 APT BLDG

OWNER BERMAN COHEN PARTNERSHIP LLC 4 HARBOR VIEW ROAD SOUTH BURLINGTON VT 05403

SPAN # 336-104-10712 SCL CODE: 104 TOTAL PARCEL ACRES

0.22

FOR INCOME TAX PURPOSES

(ASSESSED \	/ALUE								
REAL			190,700								
-		BLE VALUE	190,700								
GRAND	LIST	VALUES	1,907.00								
		MUNICIPAL						EDUCATIO			
TAX RATE	NAME	TAX RATI	E x GRAND LIST =	TAXE	S TA	X RATE NAME		TAX RATE	x GRAND	LIST =	TAXES
VILL TAX		0.180	5 x1,907.00=	344.	.21			for educati on informat			
						Payments					
					1	08/15/2023	EDUCA	TION STAT	TE PAYME	ENT	
					2	/ /			AX SUMM pal + H	MARY Education	ı
		TOTAL MU MUNICIPAL SI	NICIPAL TAX	344.	21 3 4			TOTA STATE PA	L TAX AYMENT		344.21
			NET TAX DUE		ſ	/ /	тоти	AL NET TA	X DUE		
			TACH THE STUB BEI								

PAYMENT DUE	TAX YEAR
08/15/2023	2023
OWNER NAME	•
BERMAN COHEN PARTNERSHIP LLC	
PARCEL ID	
600-015-	
AMOUNT	
DUE	
AMOUNT	
PAID	

		JO	HNSON	VT 050	656			
TAX BI	цL		802-63	5-261	1			
PARCEL ID	BILL DATE	TAX YEAR						
600-025.	09/20/2023	2023						
	8 AC & REST		PTS			# 336-104-10062 D PARCEL ACRES	SCL CODE:	104).28
	OX 674 ERSONVILLE V	/T 05464				EOD INCOME IIIA	V DUDDOGEG	
	RACED VALUE				\square	FOR INCOME TA	X PURPOSES	$ \longrightarrow$
REAL	ESSED VALUE	255,000						
TOTAL TAXABLE VA	LUE —	255,000						
GRAND LIST VALUE	S	2,550.00						
M TAX RATE NAME VILL TAX	UNICIPAL TAXES TAX RATE x G 0.1805		TAXES 460.28	TAX RATE	NAME	EDUCATION TA TAX RATE x C		TAXES
				ta:	x rate c	se side for education alculation information.		
				Payme 1 08/2	nts 15/2023	EDUCATION STATE F	PAYMENT	
				2	/ /		SUMMARY + Education AX	460.28
	OTAL MUNICIP SIPAL STATE P		460.28	4	, ,	TOTAL STATE PAYME		100020
	ICIPAL NET T			т 	/ /	TOTAL NET TAX D	UE	
	DETACH	THE STUB BEI	LOW AND RI	TURN WIT	H YOUR	PAYMENT		

VILLAGE OF JOHNSON PO BOX 603

PAYABLE TO: MAIL TO:

PAYMENT DUE	TAX YEAR
08/15/2023	2023
OWNER NAME	
BLACKJACK PROPERTIES LLC	
PARCEL ID	
600-025-	
AMOUNT	
DUE	
AMOUNT	
PAID	

PAYABLE 1 MAIL 1	'0:	Ŧ	VILL J	AGE PO B OHNSON	OX (603		NSON			
TAX	BIL			802-6	35-2	2611					
PARCEL 1		BILL DAT	E TAX YEAR)							
520-055.	0	9/20/202	3 2023]							
Location: Descriptio								# 336-104-108 PARCEL ACRES		CODE: 104 4.4	
OWNER	_	DDING HO	NSTRUCTION I DLLOW RD 5656	ЪС				FOR INCOME	TAX PURPO	SES	
	ASSES	SED VALU	JE							515	$ \rightarrow$
REAL			79,100	_							
TOTAL TAXA		UE	79,100								
GRAND LIST			791.00								
TAX RATE NAME		ICIPAL TAX AX RATE X	ES GRAND LIST =	TAXE	S TAX	RATE I	NAME	EDUCATIO TAX RATE	N TAXES x GRAND LIS	T = 7	TAXES
VILL TAX		0.1805	x791.00=	142.	78	Se tax Paymer	e revers rate ca	se side for educati alculation informat EDUCATION STAT	on tion.		
	MUNICI	TAL MUNIC PAL STATE CIPAL NET DETAC	PAYMENT	142. ELOW AND	4		/ / / / / /	Munici TOTA TOTAL STATE PA TOTAL NET TA		ation	42.78

PAYMENT DUE	TAX YEAR						
08/15/2023	2023						
OWNER NAME	•						
BLACKRIDGE CONSTRUCTION LLC							
PARCEL ID							
520-055-							
AMOUNT							
DUE							
AMOUNT							
PAID							

PAYABLE TO: MAIL TO: TAX BILL		PO BO HNSON	OX 6 VT	03 05656	NSON		
		802-6	35-2	611			
PARCEL ID BILL DATE	TAX YEAR						
200-140. 09/20/2023	2023						
Location: 550 VT RTE 100C Description: 1.18 AC & DWL					# 336-104-10095 PARCEL ACRES		104 L.18
OWNER BLAIS DONALD LEHOUILLER DIAN 591 VT RTE 1000 JOHNSON VT 056							
					FOR INCOME TAX	X PURPOSES	
ASSESSED VALUE							
REAL TOTAL TAXABLE VALUE	262,400 262,400						
GRAND LIST VALUES	2,624.00						
MUNICIPAL TAXES	3	·			EDUCATION TA	XES	\equiv
TAX RATE NAME TAX RATE x 0 VILL TAX 0.1805	FRAND LIST = x2,624.00=	TAXES			TAX RATE x G	FRAND LIST =	TAXES
			1 2 3	ayments 08/15/2023 / /	Municipal	SUMMARY + Education	
TOTAL MUNICI MUNICIPAL STATE MUNICIPAL NET	PAYMENT	473.6	3 4	/ /	TOTAL T. TOTAL STATE PAYME TOTAL NET TAX D	INT	473.63

PAYMENT DUE	TAX YEAR
08/15/2023	2023
OWNER NAME	•
BLAIS DONALD	
PARCEL ID	
200-140-	
AMOUNT	
DUE	
AMOUNT	
PAID	

PAYABLE TO: MAIL TO:		VILLZ JC	AGE (PO BO DHNSON	X 6	03	INSO	1		
TAX BI	ملامل		802-63	5-2	611				
PARCEL ID	BILL DATE	TAX YEAR	002-05	J-2					
200-155.	09/20/2023	2023							
Location: 591 V	T RTE 100C				\bigcap	HOUSES	SITE TAX IN	FORMATION	
Description: .3	4 AC.DWL				SPAI	N # 336-1	04-10094	SCL CODE:1	04
					тоти	AL PARCEI	ACRES	0.	34
	IS DONALD					SESITE VA	-	192,9	00
	OUILLER DIAN						DUCATION TA		
	VT RTE 100C NSON VT 056					SESITE MU SESITE TO	INICIPAL TA	540	
0011		50			100.		INCOME TAX	348 PURPOSES	•18
AS	SESSED VALUE					2 011		1 0112 0020	$ \longrightarrow$
REAL		192,900							
TOTAL TAXABLE V	ALUE —	192,900							
GRAND LIST VALU	ES	1,929.00							
	MUNICIPAL TAXES		TAXES				DUCATION TAXE		TAXES
TAX RATE NAME	TAX RATE x 0 0.1805	x1,929.00=	348.18	· · · ·	RATE NAME	14	X RATE x GRA	AND LIST =	TAXES
						erse side fo calculation	r education information.		
				1 1	Payments 08/15/2023	BDUCATI	ON STATE PAY	(MENT	
				2	/ .		Municipal +	JMMARY + Education	10.10
	TOTAL MUNICI		348.18	-			TOTAL TAX TATE PAYMENT		348.18
	CIPAL STATE			4	/ .	/	NET TAX DUE		
MU	NICIPAL NET	THE STUB BE						5 	

PAYMENT DUE	TAX YEAR
08/15/2023	2023
OWNER NAME	
BLAIS DONALD	
PARCEL ID	
200-155-	
AMOUNT	
DUE	
AMOUNT	
PAID	

PAYABLE TO: MAIL TO: TAX BI		VILLZ JC	AGE PO BO DHNSON	OX 6	03	ISON			
IAV DI			802-6	35-2	611				
PARCEL ID	BILL DATE	TAX YEAR							
200-080.	09/20/2023	2023							
Location: 140 V Description: 0.		BLDG				# 336-104-11 PARCEL ACRI	-	CL CODE:	104 .51
PO	ESTONE PROPE BOX 337 NSON VT 056								
						FOR INCOM	E TAX PUF	RPOSES	
AS	SESSED VALUE	8							
TOTAL TAXABLE V	ALUE –	217,500							
GRAND LIST VALU	ES	2,175.00							
	MUNICIPAL TAXE						ION TAXES		
TAX RATE NAME	TAX RATE x (3RAND LIST =	392.5	9 	tax rate ca ayments 08/15/2023 / /	e side for educa alculation inform EDUCATION ST	ation.	IT ARY	TAXES
	TOTAL MUNICI ICIPAL STATE INICIPAL NET	PAYMENT	392.5	4	/ / / / WITH YOUR	TOTAL STATE TOTAL NET			392.59

PAYMENT DUE	TAX YEAR
08/15/2023	2023
OWNER NAME	
BLUESTONE PROPERTIES LP	
PARCEL ID	
200-080-	
AMOUNT	
DUE	
AMOUNT	
PAID	

PAYABLE MAIL	TO:		VILL	AGE PO B OHNSON	OX	603		NSON	Γ			
TAX	BII			802-6	35-2	2611	-					
PARCEL	ID	BILL DAT	E TAX YEAR)								
133-065.		09/20/202	23 2023]								
Location:	91 KAT	Y WIN W					\bigcap					
Descripti	on: 198'	7 LIBERTY	MH				SPAN	# 336-10	4-106	77 S	CL CODE:	:104
OWNER	PO BC	VIRGINI DX 416										
	JOHNS	SON VT 0	5656									
								FOR I	NCOME	TAX PU	RPOSES	
(ASSE	ESSED VAL	UE									
REAL EXEMPTION			16,700									
VETERANS		-	16,700						-			
TOTAL TAX	ABLE VA	LUE	0	-								
GRAND LIS	T VALUE	S	0.00									
		JNICIPAL TA								N TAXES		
TAX RATE NAM	E	TAX RATE	K GRAND LIST =	TAXE	S TAX	RATE 1	NAME	TAX	RATE	x GRAND	LIST =	TAXES
					1	tax Paymer	rate ca n ts 5/2023	e side for alculation	informat	re payme		
					2		/ /		Iunici	AX SUMM pal + E L TAX	ARY ducation	0.00
		OTAL MUNIC		0.	00			TOTAL SI	-			0.00
		IPAL STAT			4		/ /					
	MUN	ICIPAL NET						TOTAL	NET TZ	AX DUE		
		DETA	CH THE STUB B	ELOW AND	RETURI	N WITH	YOUR	PAYMENT				

PAYMENT DUE	TAX YEAR
08/15/2023	2023
OWNER NAME	•
BOGNI VIRGINIA	
PARCEL ID	
133-065-	
AMOUNT	
DUE	
AMOUNT	
PAID	

PAYABLE MAIL	TO:		VILL.	AGE PO BO DHNSON	OX (603		NSON			
TAX	BII	ملد		802-6	35-3	2611					
PARCEL	ID	BILL DATE	TAX YEAR	١							
615-004.		09/20/2023	2023								
Location: Descripti		K ST) FAIRMONT	МН				SPAN	# 336-104	-10103	SCL COI	DE:104
OWNER	PO BC	N JAMES R X 1051 SVILLE VT	05661								
								FOR INC	COME TAX	X PURPOSES	
	ASSI	SSED VALUE	2								
REAL			20,700								
TOTAL TAX	ABLE VA	LUE	20,700								
GRAND LIS	T VALUE	S	207.00								
		NICIPAL TAXE							CATION TA		
TAX RATE NAM	<u>E</u>	TAX RATE x (<u>GRAND LIST =</u> x207.00=	TAXES 37.3		RATE 1				RAND LIST =	TAXES
								se side for e alculation in			
					1	08/1	ts 5/2023	EDUCATION	STATE P	AYMENT	
					2		/ /	Mu	nicipal	SUMMARY + Educati	
		OTAL MUNICI IPAL STATE		37.3			. ,	TOTAL STA	TOTAL T TE PAYME		37.36
	MUN	ICIPAL NET	TAX DUE					TOTAL N	ET TAX D	UE	
		DETACH	THE STUB BE	LOW AND F	RETURI	N WITH	YOUR	PAYMENT			

PAYMENT DUE	TAX YEAR
08/15/2023	2023
OWNER NAME	•
BOIVIN JAMES R	
PARCEL ID	
615-004-	
AMOUNT	
DUE	
AMOUNT	
PAID	

PAYABLE T(MAIL T():		JC JC	AGE PO BO DHNSON)X 6	503		ISON			
TAX	BILI			802-63	15-2	2611					
PARCEL II	ים ח		TAX YEAR	002-05	55-2	.011					
131-055.	09	/20/2023	2023								
Location: 1	.51 KATY	WIN RD				ſ		HOUSESITE	TAX INF	ORMATIO	1
Description	n: 1983 (OXFORD MH				SI	PAN #	# 336-104-1	.0123	SCL COL	E:104
OWNER	151 KAI	N STEPHEI Y WIN RD				нс	OUSES	SITE VALUE SITE EDUCA	TION TAX		9,000
	JOHNSON	VT 056	56				-	SITE MUNIC			16.25
						нс	JUSES	SITE TOTAL			16.25
	200000					Ĺ		FOR INCC	ME TAX P	URPUSES	
REAL	ASSESS	SED VALUE	9,000					I			
TOTAL TAXAI	BLE VALU	E	9,000								
GRAND LIST	VALUES		90.00								
	MUNI	CIPAL TAXES		I				EDUCA	TION TAXES		
TAX RATE NAME	TAX	KRATE xG	RAND LIST =	TAXES	TAX	RATE NAM	ſE	TAX RA	TE x GRAN	D LIST =	TAXES
VILL TAX		0.1805	x90.00=	16.2	_	tax ra Payments 08/15/2	ate cal	e side for edu lculation info EDUCATION S	rmation.		
	MUNICIP	AL MUNICIP AL STATE P IPAL NET T	AYMENT AX DUE	16.2 LOW AND R	3 5 4	/	· /		lcipal + OTAL TAX PAYMENT		on 16.25

PAYMENT DUE	TAX YEAR
08/15/2023	2023
OWNER NAME	•
BOYAJIAN STEPHEN JR	
PARCEL ID	
131-055-	
AMOUNT	
DUE	
AMOUNT	
PAID	

		JC	HNSON	VT	056	56						
TAX BI			802-63	85-2	2611							
PARCEL ID	BILL DATE	TAX YEAR										
134-005.	09/20/2023	2023										
Location: 13 KAT Description: 197						SPAN	# 336-1	L04-117	21	SCL C	ODE:10	04
13 K	LEY KEITH JI ATY WIN E SON VT 056		STATE				FOR	INCOME	TAX	PURPOSE	IS	
ASS	ESSED VALUE											$ \longrightarrow $
REAL		7,600										
TOTAL TAXABLE VA	-	7,600										
	UNICIPAL TAXES							EDUCATIC	N TAXE	s		$ \longrightarrow$
TAX RATE NAME	TAX RATE x G		TAXES	TAX	RATE N	IAME				ND LIST	=	TAXES
VILL TAX	0.1805	x76.00=	13.7		tax Paymen	rate ca	alculatio:	or educat: n informat ION STA	tion.	(MENT		
MUNIC	OTAL MUNICIP CIPAL STATE P VICIPAL NET T	AYMENT	13.72	4			TOTA	Munici TOTZ STATE PZ L NET TZ	.pal - AL TAX AYMENT	C	tion	13.72

VILLAGE OF JOHNSON PO BOX 603

PAYABLE TO: MAIL TO:

PAYMENT DUE	TAX YEAR
08/15/2023	2023
OWNER NAME	
BRADLEY KEITH JR - LIFE ESTATE	
PARCEL ID	
134-005-	
AMOUNT	
DUE	
AMOUNT	
PAID	

MAIL TO:

VILLAGE OF JOHNSON PO BOX 603

JOHNSON VT 05656

TAX BILL

802-635-2611

PARCEL ID		BILL	DATE	TAX	YEAR
625-070.		09/20	/2023	2023	
Location: 74	EAST	r HIGH	ILAND	DR	
Description:	1988	3 FAIF	RMONT	MH	

OWNER BRIER II KENNETH ALLEN 74 EAST HIGHLAND DR JOHNSON VT 05656

(HOUSESITE TAX INFORMATION	1
SPAN # 336-104-10153 SCL COD	E:104
HOUSESITE VALUE	9,400
HOUSESITE EDUCATION TAX	
HOUSESITE MUNICIPAL TAX	16.97
HOUSESITE TOTAL TAX	16.97
FOR INCOME TAX PURPOSES	

16.97

	ASSESSED VA	TAR						
REAL		9,400						
TOTAL	TAXABLE VALUE	9,400						
GRAND	LIST VALUES	94.00						
	MUNICIPAL	AXES			EDU	JCATIO	N TAXES	
TAX RATE	E NAME TAX RATE	x GRAND LIST =	TAXES	TAX RATE NAME	TAX	RATE	x GRAND LIST :	TAXES
VILL TAX	0.1805	x94.00=	16.97					
				See reverse tax rate cal				
				Lax rate car	.cuiacion in	irorillat	1011.	

Payments

	1 08/15/2023	EDUCATION STATE PAYMENT
	2 / /	TAX SUMMARY
		Municipal + Education
TOTAL MUNICIPAL TAX 16.97	3 / /	TOTAL TAX
MUNICIPAL STATE PAYMENT	4 / /	TOTAL STATE PAYMENT
MUNICIPAL NET TAX DUE		TOTAL NET TAX DUE
DETACH THE STUB BELOW AND RE	TURN WITH YOUR	PAYMENT

PAYMENT DUE	TAX YEAR	
08/15/2023	2023	
OWNER NAME		
BRIER II KENNETH ALLEN		
PARCEL ID		
625-070-		
AMOUNT		
DUE		
AMOUNT		
PAID		

MAIL TO:

VILLAGE OF JOHNSON PO BOX 603

JOHNSON VT 05656

802-635-2611

TAX BILL

PARCEL ID	BILL DATE	TAX YEAR
410-070.	09/20/2023	2023
		J

Location: 114 SCHOOL ST Description: 0.7 AC & DWL

OWNER BRIOR RAYMOND C & ELIZABETH A 114 SCHOOL ST JOHNSON VT 05656

HOUSESITE TAX INFORMATION	N
SPAN # 336-104-10973 SCL COL	DE:104
TOTAL PARCEL ACRES	0.70
HOUSESITE VALUE 1	60,400
HOUSESITE EDUCATION TAX	
HOUSESITE MUNICIPAL TAX	289.52
HOUSESITE TOTAL TAX	289.52
FOR INCOME TAX PURPOSES	

	ASSESSED VAL	UE								
REAL		160,400								
TOTAL TAXABI		160,400								
GRAND LIST V		1,604.00								
TAX RATE NAME	MUNICIPAL TA TAX RATE	XES x GRAND LIST =	TAX	CES T	AX RATE NAME		DUCATIO K RATE	N TAXES x GRAND	LTST =	TAXES
VILL TAX	0.1805	x1,604.00=	28	9.52	See revers tax rate ca Payments 08/15/2023	Ţ	informa DN STA	tion. TE PAYMEN	-	
				2		N	Iunici	AX SUMM pal + Ec AL TAX	ARY ducation	289.52
	TOTAL MUNIC	-	289	9.52		TOTAL ST	-			209.52
	MUNICIPAL STATE			4	/ /	-				
1	MUNICIPAL NET	I TAX DUE		1		I TOTAL	NET T.	AX DUE		

DETACH THE STUB BELOW AND RETURN WITH YOUR PAYMENT

PAYMENT DUE	TAX YEAR								
08/15/2023	2023								
OWNER NAME	NAME								
BRIOR RAYMOND C & ELIZABETH A	BRIOR RAYMOND C & ELIZABETH A								
PARCEL ID									
410-070-									
AMOUNT									
DUE									
AMOUNT									
PAID									

PAYABLE 1 MAIL 1			VILL.	AGE PO B DHNSON	OX (603		SON				
IAX	DТТ	-11-1		802-6	35-2	2611						
PARCEL :	ID	BILL DAT	TE TAX YEAR)								
134-015.		09/20/20:	23 2023)								
Location:	23 KAT	Y WIN E				\bigcap						
Descriptic	on: 198	8 ZIMMER	MH			SP	AN #	336-104	4-102	53 SCL C	ODE:10	4
OWNER	PO BC	OWELL GAI DX 368										
	JOHNS	SON VT 0	5656									
								FOR IN	ICOME	TAX PURPOSE	IS	
(ASSI	ESSED VAL	JUE									
REAL			19,200									
TOTAL TAX	ABLE VA	LUE	19,200									
GRAND LIST	VALUE	S	192.00									
		NICIPAL TA					_			N TAXES		
TAX RATE NAME	<u>.</u>	0.1805	x GRAND LIST =	TAXE 34.		RATE NAMI	5	TAX	RATE	x GRAND LIST	=	TAXES
				tax rat		side for culation i						
					1	08/15/20)23 E	DUCATIO	N STAI	E PAYMENT		
					2	/	/	M	unici	AX SUMMARY pal + Educat L TAX		34.66
		OTAL MUNI		34.	66			OTAL ST.				74.00
		IPAL STAT			4	/	7	TOTAL SI				
	MUN	ICIPAL NE	T TAX DUE CH THE STUB BI		DISHPARES				NEI TA			
		DEIA	CH THE STUB BI	HOW AND	KET UKI	N WIIN I(JOK P					

PAYMENT DUE	TAX YEAR						
08/15/2023	2023						
OWNER NAME							
BROADWELL GAIL							
PARCEL ID							
134-015-							
AMOUNT							
DUE							
AMOUNT							
PAID							

MAIL TO:

VILLAGE OF JOHNSON PO BOX 603

JOHNSON VT 05656

TAX BILL

802-635-2611

PARCEL ID	BILL DATE	TAX YEAR
585-058.	09/20/2023	2023

Location: UPPER FRENCH HILL RD Description: 5.42 AC (.67 IN VILL)

OWNER BROOK MUNRO S JR - TRUSTEE THE BROOK REVOCABLE CONS TRUST 7 ROSEADE PKWY BURLINGTON VT 05408

SPAN # 336-104-11628 SCL CODE: 104 TOTAL PARCEL ACRES

5.42

FOR INCOME TAX PURPOSES

	ASSESSED VALUE					
REAL		5,250				
TOTAL TAXAB	LE VALUE	5,250				
GRAND LIST	VALUES	52.50				
=	MUNICIPAL TAXES					EDUCATION TAXES
TAX RATE NAME	TAX RATE x G	RAND LIST =	TAXES	TAX RATE	E NAME	TAX RATE x GRAND LIST = TAXES
ILL TAX	0.1805	x52.50=	9.48	ti	ax rate c	se side for education salculation information.
				Paym		EDUCATION STATE PAYMENT
				2 08,	/15/2023	TAX SUMMARY
						Municipal + Education
	TOTAL MUNICIP. MUNICIPAL STATE P		9.48	4	/ /	TOTAL TAX 9.48 TOTAL STATE PAYMENT
	MUNICIPAL NET T.			T	/ /	TOTAL NET TAX DUE
		THE STUB BELC	W AND RE	TURN WI	TH YOUR	

PAYMENT DUE	TAX YEAR
08/15/2023	2023
OWNER NAME	•
BROOK MUNRO S JR - TRUSTEE	
PARCEL ID	
585-058-	
AMOUNT	
DUE	
AMOUNT	
PAID	

PAYABLE T MAIL T	0:		JC JC	AGE PO BO DHNSON	OX (603		NSON			
TAX	BII	,L		802-63	35-2	2611	L				
PARCEL I	D	BILL DATE	TAX YEAR			-					
212-060.	(09/20/2023	2023								
Location: 4	46 LOG	CABIN LN					\bigcap				
Description	n: 0.26	5 AC & LOG	CABIN #3					# 336-104 L PARCEL 7		SCL CC	DE:104 0.26
OWNER	46 LO	NICHOLAS G CABIN LN									
	JOHNS	ON VT 056	56								
	Adde		1					FOR IN	COME TAX	K PURPOSE	S
REAL	ASSE	SSED VALUE	68,800					I			
			<u> </u>								
TOTAL TAXA			68,800								
GRAND LIST		NICIPAL TAXES	688.00					FDU	CATION TA	VFC	
TAX RATE NAME		TAX RATE x G		TAXES	TAX	RATE	NAME			RAND LIST =	TAXES
TAX RATE NAME		0.1805	x688.00=	124.1	8			se side for e alculation in			
						Payme	nts]			
					1	08/1	15/2023	EDUCATION	STATE P	AYMENT	
					2		/ /	Mu	nicipal	SUMMARY + Educat	
	т	OTAL MUNICIE	PAL TAX	124.1			/ /		TOTAL T		124.18
		IPAL STATE P			4		/ /	TOTAL STA			
	MUN	ICIPAL NET I							ET TAX D	UR	
		DENACH	THE STUB BE	LOW AND R	ETURI	N WITI	H YOUR	PAYMENT			

PAYMENT DUE	TAX YEAR
08/15/2023	2023
OWNER NAME	•
BROWN NICHOLAS	
PARCEL ID	
212-060-	
AMOUNT	
DUE	
AMOUNT	
PAID	

PAYABLE 1 MAIL 1	:: 20		VILL.	AGE PO B DHNSON	OX (603		NSON			
TAX	BII			802-6	35-2	2611	-				
PARCEL I	ID	BILL DATE	TAX YEAR)							
615-051.		09/20/2023	3 2023								
Location:	85 PAR	K ST					\bigcap				
Descriptio	on: 1970	6 VISTA HO	DMES				SPAN	# 336-104-	11304	SCL CODE: 1	L04
OWNER		I ROBERT ARK ST									
	JOHNS	SON VT 05	656								
								FOR INC	OME TAX F	PURPOSES	
	ASSE	SSED VALU	Е								
REAL			15,300								
TOTAL TAX			15,300								
GRAND LIST			153.00								
TAX RATE NAME		NICIPAL TAX TAX RATE X	ES GRAND LIST =	TAXE	S TAX	RATE	NAME	EDUC TAX RA	ATION TAXES	D LIST =	TAXES
VILL TAX		0.1805	x153.00=	27.		Se	e revers	se side for edu	acation		
								_			
					1	08/1	5/2023	EDUCATION	STATE PAYN	1ENT	
					2		/ /			MARY Education	
	Т	OTAL MUNIC	IPAL TAX	27.			/ /		TOTAL TAX		27.62
		IPAL STATE			4		/ /	TOTAL STAT			
	MUN	ICIPAL NET							I TAX DUE		
		DETAC	H THE STUB BE	LOW AND	RETURI	N WITH	YOUR	PAYMENT			

PAYMENT DUE	TAX YEAR
08/15/2023	2023
OWNER NAME	•
BROWN ROBERT	
PARCEL ID	
615-051-	
AMOUNT	
DUE	
AMOUNT	
PAID	

PAYABLE T MAIL T TAX	0:	ıL.	JC VILL	AGE PO BO DHNSON 802-63	X VT	603 0565		1SOI	1			
PARCEL I	Г	BILL DATE	TAX YEAR	002 00								
134-090.)9/20/2023	-									
Location: 1 Description						s	PAN		SITE TAX 04-10158		TION CODE:104	
OWNER BROWN RONALD E 106 KATY-WIN RD JOHNSON VT 05656				HOUSESITE VALUE 10 HOUSESITE EDUCATION TAX HOUSESITE MUNICIPAL TAX HOUSESITE TOTAL TAX					10,200 18.41 18.41	1		
						l		FOR 1	INCOME TA	X PURPO	SES	
	ASSE	SSED VALU	Е									
TOTAL TAXA	BLE VAI	JUE	10,200									
GRAND LIST	VALUES	;	102.00									
		NICIPAL TAXE							DUCATION T			\leq
TAX RATE NAME	T	2 X RATE x 0.1805	GRAND LIST = x102.00=	<u>TAXES</u> 18.4	-		revers rate ca	se side for lculation EDUCATI		PAYMENT		XES
	MUNICI	DTAL MUNICI IPAL STATE CIPAL NET DEWAC	PAYMENT	18.4 LOW AND R	4	N WITH	/ / / / YOUR	TOTAL S TOTAL	Municipal TOTAL T TATE PAYME NET TAX I	'AX ENT		8.41

PAYMENT DUE	TAX YEAR
08/15/2023	2023
OWNER NAME	
BROWN RONALD E	
PARCEL ID	
134-090-	
AMOUNT	
DUE	
AMOUNT	
PAID	

PAYABLE TO MAIL TO):	VILLA JOI	PO BO)F J x 603 vt 056		NSON
TAX	BILL		802-63	5-2611		
PARCEL II	D BILL DAT			5 2011		
600-173.	09/20/202					
	395 LOWER MAIN 1: 0.5 AC & MH BURLESON BERT	ALLEN				# 336-104-11112 SCL CODE: 104 L PARCEL ACRES 0.50
	46 TREE FARM 1 JOHNSON VT 0					
						FOR INCOME TAX PURPOSES
	ASSESSED VAL	UE				
REAL		79,800				
TOTAL TAXAI	BLE VALUE	79,800				
GRAND LIST	VALUES	798.00				
TAX RATE NAME	MUNICIPAL TAX TAX RATE 2	KES GRAND LIST =	TAXES	TAX RATE N	AME	EDUCATION TAXES TAX RATE x GRAND LIST = TAXES
VILL TAX	0.1805	x798.00=	144.04	See		se side for education calculation information.
				Paymen	ts	7
					/2023	EDUCATION STATE PAYMENT
				2	/ /	TAX SUMMARY Municipal + Education
	TOTAL MUNIC MUNICIPAL STATE	E PAYMENT	144.04	3	/ /	TOTAL TAX 144.0 TOTAL STATE PAYMENT
	MUNICIPAL NET	TAX DUE CH THE STUB BEL	OW AND RE	I STURN WITH	YOUR	TOTAL NET TAX DUE

PAYMENT DUE	TAX YEAR					
08/15/2023	2023					
OWNER NAME	•					
BURLESON BERT ALLEN						
PARCEL ID						
600-173-						
AMOUNT						
DUE						
AMOUNT						
PAID						

MAIL TO:

VILLAGE OF JOHNSON PO BOX 603

JOHNSON VT 05656

TAX BILL

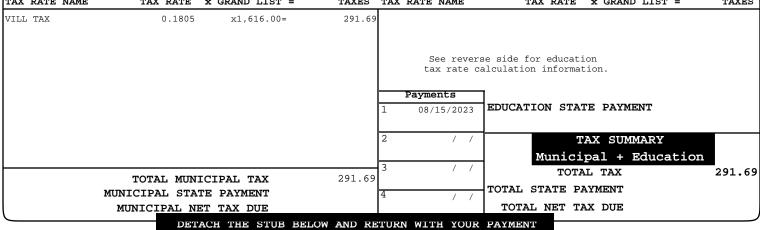
802-635-2611

PARCEL ID	BILL DATE	TAX	YEAR
600-108.	09/20/2023	2023	
Location: 144 LO	WER MAIN W		
Description: 0.2	1 AC & DWL		

OWNER BURMEISTER BARBARA 942 VT RTE 15W JOHNSON VT 05656

HOUSESITE TAX INFORMATION	1
SPAN # 336-104-11174 SCL COD	E:104
TOTAL PARCEL ACRES	0.21
HOUSESITE VALUE	52,100
HOUSESITE EDUCATION TAX	
HOUSESITE MUNICIPAL TAX	94.04
HOUSESITE TOTAL TAX	94.04
FOR INCOME TAX PURPOSES	

ASSESSED V	VALUE						
REAL	161,600						
TOTAL TAXABLE VALUE	161,600						
GRAND LIST VALUES	1,616.00						
MUNICIPAL	TAXES			Е	DUCATIO	N TAXES	
TAX RATE NAME TAX RATI	E x GRAND LIST =	TAXES	TAX RATE NAME	TA	X RATE	x GRAND LIST	= TAXES



PAYMENT DUE	TAX YEAR
08/15/2023	2023
OWNER NAME	•
BURMEISTER BARBARA	
PARCEL ID	
600-108-	
AMOUNT	
DUE	
AMOUNT	
PAID	

PAYABLE TO: MAIL TO:			PO BO	OF JOH X 603 VT 05656		
TAX B			802-63	5-2611		
PARCEL ID	BILL DATE					
212-055.	09/20/2023	-				
Location: 39 1	LOG CABIN LN				HOUSESITE TAX INFORMATION	1
Description: (0.56 AC & DWL	53 AC VILL	AGE		N # 336-104-10588 SCL COD AL PARCEL ACRES	E:104 0.56
OWNER CA	MPBELL BETHA	NY				
) LOG CABIN L			нои	SESITE EDUCATION TAX	
JC	OHNSON VT 05	656		нои	SESITE MUNICIPAL TAX	
				нои	SESITE TOTAL TAX	
					FOR INCOME TAX PURPOSES	
P	ASSESSED VALU	E				
REAL		80,700				
TOTAL TAXABLE	VALUE	80,700				
GRAND LIST VA	LUES	807.00				
	MUNICIPAL TAXE	ΞS			EDUCATION TAXES	
TAX RATE NAME		GRAND LIST =	TAXES	TAX RATE NAME	TAX RATE x GRAND LIST =	TAXES
/ILL TAX	0.1805	x807.00=	145.66	See rev tax rate Payments	Total EDUCATION TAX	
				1 08/15/202	EDUCATION NET TAX DUE	
				2 /	Municipal + Educati	
		TDAT. TTAY	145.66		TOTAL TAX	145.66
	TOTAL MUNICI	LFAD IAA				
	TOTAL MUNICI INICIPAL STATE MUNICIPAL NET	PAYMENT		4 /	TOTAL STATE PAYMENT	

PAYMENT DUE	TAX YEAR
08/15/2023	2023
OWNER NAME	·
CAMPBELL BETHANY	
PARCEL ID	
212-055-	
AMOUNT	
DUE	
AMOUNT	
PAID	

PAYABLE TO: MAIL TO: TAX BI	TT	JC VILLZ	AGE (PO BO DHNSON	x e	503	NSON	
IAV DT			802-63	5-2	2611		
PARCEL ID	BILL DATE	TAX YEAR					
500-220.	09/20/2023						
Location: 492 R	<u>ן</u> אדו פחגספיד					HOUSESITE TAX INFO	
Description: 0.					SPAN		SCL CODE: 104
						L PARCEL ACRES	0.38
OWNER CARE	PENTER IAN W	v			HOUSE	ESITE VALUE	152,900
CARE	PENTER GERAI	LDINE				ESITE EDUCATION TAX	
_	RAILROAD ST					ESITE MUNICIPAL TAX	275.98
JOHN	ISON VT 056	556			HOUSE	ESITE TOTAL TAX	275.98
						FOR INCOME TAX PU	JRPOSES
REAL	SESSED VALU	E 152,900					
TOTAL TAXABLE V	-ALUE	152,900					
GRAND LIST VALU	ES	1,529.00					
TAX RATE NAME	MUNICIPAL TAXE TAX RATE X		TAXES	TAY	RATE NAME	EDUCATION TAXES	LIST = TAXES
VILL TAX	0.1805	x1,529.00=	275.98	<u> </u>			
						se side for education alculation information.	
					Payments]	
				1	08/15/2023	EDUCATION STATE PAYME	ENT
				2	/ /	TAX SUM Municipal + 1	
	TOTAL MUNICI	PAL TAX	275.98	3	/ /	TOTAL TAX	275.98
	CIPAL STATE		2.0.90	4	/ /	TOTAL STATE PAYMENT	
MU	NICIPAL NET	TAX DUE			, ,	TOTAL NET TAX DUE	
-	DETACH	I THE STUB BE	LOW AND RE	TURN	WITH YOUR	PAYMENT	

PAYMENT DUE	TAX YEAR
08/15/2023	2023
OWNER NAME	
CARPENTER IAN W	
PARCEL ID	
500-220-	
AMOUNT	
DUE	
AMOUNT	
PAID	

PAYABLE TO MAIL TO):		VILL.	AGE PO B DHNSON	OX	603		NSON	
TAX	BII	ıL		802-6	35-	2611			
PARCEL II	>	BILL DATE	TAX YEAR)					
131-070.	C	9/20/2023	3 2023						
Location: 1 Description			I			5	SPAN	HOUSESITE TAX INFORMA # 336-104-10753 SCL	TION CODE:104
OWNER	ST CY 174 K	NEY CARL . R LAURA A ATY WIN R ON VT 05	D			נ	HOUSE HOUSE	SITE VALUE SITE EDUCATION TAX SITE MUNICIPAL TAX SITE TOTAL TAX FOR INCOME TAX PURPO	19,700 35.56 35.56 SES
	ASSE	SSED VALU	Е						
REAL TOTAL TAXAE	BLE VAI	JUE	19,700 19,700						
GRAND LIST	VALUES	}	197.00						
TAX RATE NAME		NICIPAL TAXI CAX RATE X 0.1805	GRAND LIST = x197.00=	TAXE 35.	—	RATE N	AME	EDUCATION TAXES TAX RATE x GRAND LIS	T = TAXES
					1	tax Paymen	rate ca	se side for education alculation information. EDUCATION STATE PAYMENT	
	MUNICI	TAL MUNICI IPAL STATE CIPAL NET	PAYMENT	35.5	4		/ /	TAX SUMMARY Municipal + Educ TOTAL TAX TOTAL STATE PAYMENT TOTAL NET TAX DUE	

PAYMENT DUE	TAX YEAR					
08/15/2023	2023					
OWNER NAME	•					
CHAMPNEY CARL A						
PARCEL ID						
131-070-						
AMOUNT						
DUE						
AMOUNT						
PAID						

PAYABLE TO: MAIL TO: TAX BI		JC JC	AGE PO BO DHNSON	OX 6	03	NSON	1		
IAA DI			802-63	35-2	611				
PARCEL ID	BILL DATE	TAX YEAR							
600-114.	09/20/2023	2023							
Location: LOWER Description: 2.2						# 336-1(L PARCEL	04-11684 ACRES		104 2.22
55 B	ETTE TROY J AYTREE CIR TON FL 3343		ЪJ						
BOIN	ION FL 334.	50				FOR 1	INCOME TAX	PURPOSES	
ASS	ESSED VALUE								$ \longrightarrow $
REAL		25,300							
TOTAL TAXABLE VA	ALUE	25,300							
GRAND LIST VALUE	IS	253.00							
TAX RATE NAME	UNICIPAL TAXES TAX RATE x G	RAND LIST =	TAXES	TAX	RATE NAME		DUCATION TAX X RATE x GR		TAXES
VILL TAX	0.1805	x253.00=	45.6	7					
						rse side for calculation	e education information.		
				1	Payments 08/15/2023	EDUCATI	ON STATE PA	YMENT	
				2			Municipal	UMMARY + Education	
MUNI	TOTAL MUNICIP CIPAL STATE P	AYMENT	45.6	-	/ /		TOTAL TA TATE PAYMEN NET TAX DU	IT	45.67
MOL	VICIPAL NET T	AX DUE THE STUB BE	LOW AND R	ETURN	WITH YOUR			<u> </u>	

PAYMENT DUE	TAX YEAR					
08/15/2023	2023					
OWNER NAME	·					
CHARETTE TROY J & VERONICA J						
PARCEL ID						
600-114-						
AMOUNT						
DUE						
AMOUNT						
PAID						

PAYABLE TO MAIL TO	0:	-			AGE PO OHNSO	BO	X 6	03		NSON
TAX	BTT				802-	63!	5-2	611	1	
PARCEL I	D	BILL D	ATE	TAX YEAR)					
600-181.	0)9/20/2	023	2023]					
Location: 4 Description OWNER	n: 0.75 CHASE	AC &	dwl El							# 336-104-10191 SCL CODE: 104 L PARCEL ACRES 0.75
		OWER MA ON VT								
										FOR INCOME TAX PURPOSES
	ASSE	SSED V	ALUE							
REAL				147,600						
TOTAL TAXA	BLE VAI	LUE		147,600	-					
GRAND LIST	VALUES	3		1,476.00						
		NICIPAL			•					EDUCATION TAXES
TAX RATE NAME	<u> </u>	0.1805		RAND LIST = x1,476.00=	TAX 266	ES 5.42	TAX R			TAX RATE x GRAND LIST = TAXE
										calculation information.
						-	1	ayme : 08/1	ncs 15/2023	EDUCATION STATE PAYMENT
							2		/ /	Municipal + Education
		DTAL MUN			266	.42	3			TOTAL STATE PAYMENT
l	MUNI	CIPAL N								TOTAL NET TAX DUE
		DE	TACH	THE STUB B	ELOW AND	RE	rurn	WIT	H YOUR	R PAYMENT

PAYMENT DUE	TAX YEAR
08/15/2023	2023
OWNER NAME	1
CHASE MICHAEL	
PARCEL ID	
600-181-	
AMOUNT	
DUE	
AMOUNT	
PAID	

PAYABLE	TO:	

MAIL TO:

VILLAGE OF JOHNSON PO BOX 603

JOHNSON VT 05656

TAX BILL

802-635-261	.1
-------------	----

PARCEL ID	BILL DATE	TAX YEAR
604-010.	09/20/2023	2023

Location: 20 GOULD HILL Description: 1.06 AC & DWL

OWNER CHEEVER STEPHEN D & AMBER R MOREHOUSE-20 GOULD HILL JOHNSON VT 05656

HOUSESITE TAX INFORMAT	ION
SPAN # 336-104-11218 SCL (CODE:104
TOTAL PARCEL ACRES	1.06
HOUSESITE VALUE	214,700
HOUSESITE EDUCATION TAX	
HOUSESITE MUNICIPAL TAX	387.53
HOUSESITE TOTAL TAX	387.53
FOR INCOME TAX PURPOS	SES

	ASSESSED VAL	'UE								
REAL		214,700								
TOTAL TAXABL		214,700								
GRAND TIPL										
TAX RATE NAME	MUNICIPAL TA TAX RATE	XES x GRAND LIST =	ТАХ	KES T	AX RATE NAME		EDUCATIC AX RATE	N TAXES x GRAND	LIST =	TAXES
VILL TAX	0.1805	x2,147.00=	38	17.53	See rever: tax rate c Payments 08/15/2023	alculation]	n informat		NT	
	TOTAL MUNIC	-	387	2 3 7.53 4			Munici	AL TAX	IARY ducation	387.53
	MUNICIPAL NET			ľ	/ /	TOTAL	L NET T	AX DUE		

DETACH THE STUB BELOW AND RETURN WITH YOUR PAYMENT

PAYMENT DUE	TAX YEAR							
08/15/2023	2023							
OWNER NAME								
CHEEVER STEPHEN D & AMBER R MOREH	OUSE-							
PARCEL ID								
604-010-								
AMOUNT								
DUE								
AMOUNT	T							
PAID								

PAYABLE TO: MAIL TO: TAX BII	.I.	JC	AGE POB PHNSON 802-6	OX 6 VT	03 05656	NSON	
PARCEL ID	BILL DATE	TAX YEAR					
200-195.	09/20/2023	2023					
Location: 679 VT Description: AC						# 336-104-10288 PARCEL ACRES	SCL CODE:104 0.59
PO BO	BROUGH PROP DX 8622 INGTON VT	ERTIES LLC 05402					
						FOR INCOME TAX	K PURPOSES
ASSI	ESSED VALUE						
REAL		140,000					
TOTAL TAXABLE VA	LUE	140,000					
GRAND LIST VALUE	S	1,400.00					
	NICIPAL TAXES TAX RATE x G	RAND LIST =	TAXES	S TAX F	RATE NAME	EDUCATION TA TAX RATE x G	
VILL TAX	0.1805	x1,400.00=	252.				
						se side for education alculation information.	
				1 1	Payments 08/15/2023	EDUCATION STATE P	AYMENT
				2	/ /	Municipal	SUMMARY + Education
	OTAL MUNICIP		252.7		/ /	TOTAL T	
	IPAL STATE P ICIPAL NET T			4	/ /	TOTAL STATE PAYME TOTAL NET TAX D	
MON		THE STUB BE	LOW AND 1	RETURN	WITH YOUR		

PAYMENT DUE	TAX YEAR						
08/15/2023	2023						
OWNER NAME							
CHESBROUGH PROPERTIES LLC	CHESBROUGH PROPERTIES LLC						
PARCEL ID							
200-195-							
AMOUNT							
DUE							
AMOUNT	MOUNT						
PAID							

MAIL TO:

VILLAGE OF JOHNSON PO BOX 603

JOHNSON VT 05656

TAX BILL

802-635-2611

PARCEL	ID	BILL	DATE	TAX	YEAR
507-010.		09/20,	/2023	2023	
Location:	24 LAM	OILLE	VIEW	DR	

Description: 0.13 AC & DWL

OWNER CHITTICK JENNIFER 24 LAMOILLE VIEW DR JOHNSON VT 05656

HOUSESITE TAX INFORMATION	
SPAN # 336-104-10643 SCL CODE: 104	
TOTAL PARCEL ACRES 0.13	
HOUSESITE VALUE 117,600	
HOUSESITE EDUCATION TAX	
HOUSESITE MUNICIPAL TAX 212.27	
HOUSESITE TOTAL TAX 212.27	
FOR INCOME TAX PURPOSES	

		ASSESSED V	ALUE				
REAL			117,600				
TOTAL	TAXA	BLE VALUE	117,600				
GRAND	LIST	VALUES	1,176.00				
		MUNICIPAL	TAXES				EDUCATION TAXES
TAX RATE	E NAME	TAX RATE		TA	XES	TAX RATE NAME	TAX RATE x GRAND LIST = TAXES
VILL TAX		0.1805	x1,176.00=	21	12.27		
							se side for education alculation information.
						Payments	I
						1 08/15/2023	EDUCATION STATE PAYMENT
						2 / /	TAX SIIMMARY

	2 / /	TAX SUMMARY
		Municipal + Education
TOTAL MUNICIPAL TAX 212.27	3 / /	TOTAL TAX 212.27
MUNICIPAL STATE PAYMENT		TOTAL STATE PAYMENT
MUNICIPAL NET TAX DUE	, ,	TOTAL NET TAX DUE
DETACH THE STUB BELOW AND RE	ETURN WITH YOUR	PAYMENT

PAYMENT DUE	TAX YEAR						
08/15/2023	2023						
OWNER NAME							
CHITTICK JENNIFER	CHITTICK JENNIFER						
PARCEL ID							
507-010-	507-010-						
AMOUNT							
DUE							
AMOUNT							
PAID							

MAIL TO:

VILLAGE OF JOHNSON PO BOX 603

JOHNSON VT 05656

TAX BILL

802-635-2611

PARCEL ID	BILL DATE	TAX	YEAR
500-230.	09/20/2023	2023	J

Location: 500 RAILROAD ST Description: 0.54 AC, DWL & 1 APT

OWNER CHURCHILL ANDREW C & MARIA E 500 RAILROAD ST JOHNSON VT 05656

MUNICIPAL STATE PAYMENT MUNICIPAL NET TAX DUE

HOUSESITE TAX INFORMATION	
SPAN # 336-104-11015 SCL CODE: 104	
TOTAL PARCEL ACRES 0.54	
HOUSESITE VALUE 280,000	
HOUSESITE EDUCATION TAX	
HOUSESITE MUNICIPAL TAX 505.40	
HOUSESITE TOTAL TAX 505.40	
FOR INCOME TAX PURPOSES	

TOTAL NET TAX DUE

	ASSESSED VAL	JUE				
REAL		327,200				
TOTAL TAXABL		327,200				
GRAND LIST VA	ALUES	3,272.00				
(MUNICIPAL TA				EDUCATION TAXES	
TAX RATE NAME	TAX RATE	x GRAND LIST =	TAXES	TAX RATE NAME	TAX RATE x GRAND LIST =	TAXES
VILL TAX	0.1805	x3,272.00=	590.60	See rever	se side for education alculation information.	
				Payments]	
				1 08/15/2023	EDUCATION STATE PAYMENT	
				2 / /	TAX SUMMARY Municipal + Education	1
	TOTAL MUNI	CTPAL TAX	590.60	3 / /	TOTAL TAX	590.60
	MINTCIPAL STAT		290.00		TOTAL STATE PAYMENT	

DETACH THE STUB BELOW AND RETURN WITH YOUR PAYMENT

PAYMENT DUE	TAX YEAR							
08/15/2023	2023							
OWNER NAME	OWNER NAME							
CHURCHILL ANDREW C & MARIA E	CHURCHILL ANDREW C & MARIA E							
PARCEL ID								
500-230-								
AMOUNT								
DUE								
AMOUNT	AMOUNT							
PAID								

PAYABLE MAIL			JC VILL	AGE PO BO DHNSON	XC	603		NSON	I			
	. BT			802-6	35-3	2613	L					
PARCEL	ID	BILL DATE	TAX YEAR)								
405-160.		09/20/2023	3 2023)								
Location: Descripti		AY HILL C & 5 APT	' BLDG					# 336-10			SCL COI	DE:104 3.00
OWNER	PO BC	HILL PROP DX 337 SON VT 05										
								FOR I	NCOME	TAX P	URPOSES	
	ASSI	ESSED VALU	E									
REAL TOTAL TAX	ABLE VA	LUE	262,000 262,000									
GRAND LIS	T VALUE	S	2,620.00									
	MU	JNICIPAL TAXE	S					E	DUCATION	N TAXES		
TAX RATE NAM	E	TAX RATE x 0.1805	GRAND LIST = x2,620.00=	TAXES	_		e revers	TAX se side for alculation	educatio	on	D LIST =	TAXES
					1	Payme 08/1	nts 15/2023	EDUCATIO		'E PAYM Ax Sum		
	MUNIC	OTAL MUNICI IPAL STATE ICIPAL NET	PAYMENT	472.9	3		/ /	TOTAL ST	funicin TOTA	pal + L TAX YMENT	Educati	on 472.91
	MON		HAN DOE	LOW AND F	ETUR	N WIT	H YOUR					

PAYMENT DUE	TAX YEAR							
08/15/2023	2023							
OWNER NAME	OWNER NAME							
CLAY HILL PROPERTIES LP	CLAY HILL PROPERTIES LP							
PARCEL ID								
405-160-								
AMOUNT								
DUE								
AMOUNT								
PAID								

PAYABLE T MAIL T		T	VILL J	AGE PO OHNSO	BOX	603		NSON			
TUU	БТТ			802-	635-	2611					
PARCEL I	.D	BILL DA	TE TAX YEAR	٦							
200-055.	0	9/20/20	23 2023]							
Location: Description								# 336-104-1 PARCEL AC		SCL CODE	:104 0.24
OWNER	CLIFF PO BOX		ENTS LLC								
		ON VT	05656								
								FOR INCO	ME TAX E	PURPOSES	
	ASSES	SSED VA	LUE								
REAL			156,900								
TOTAL TAXA	BLE VAL	UE	156,900								
GRAND LIST	VALUES		1,569.00)							
		ICIPAL T							TION TAXES		
TAX RATE NAME	T		x GRAND LIST =	TAX		RATE N	AME	TAX RA	TE x GRAN	ND LIST =	TAXES
VILL TAX		0.1805	x1,569.00=	28	3.20 1 2	tax Paymen	rate ca	e side for edu alculation info EDUCATION S	TAX SU	MMARY	
			CIPAL TAX TE PAYMENT	283	3 . 20 4		/ /		OTAL TAX	Education	283.20
			T TAX DUE				, ,	TOTAL NEI	TAX DUE		
		DET	ACH THE STUB E	ELOW AND	RETUR	N WITH	YOUR	PAYMENT			

PAYMENT DUE	TAX YEAR				
08/15/2023	2023				
OWNER NAME	•				
CLIFF APARTMENTS LLC					
PARCEL ID					
200-055-					
AMOUNT					
DUE					
AMOUNT					
PAID					

MAIL TO:

VILLAGE OF JOHNSON PO BOX 603

JOHNSON VT 05656

TAX BILL

802-635-2611

PARCEL	ID	BILL	DATE	TAX	YEAR
109-020.		09/20	/2023	2023	
T	200 00	TTTNO			

Location: 206 COLLINS HILL RD Description: 8.35 AC & DWL

OWNER CLOSE COURTNEY E 206 COLLINS HILL RD JOHNSON VT 05656

HOUSESITE TAX INFORMATION	1	
SPAN # 336-104-10780 SCL COD	E:104	
TOTAL PARCEL ACRES	8.35	
HOUSESITE VALUE 18	34,600	
HOUSESITE EDUCATION TAX		
HOUSESITE MUNICIPAL TAX	333.20	
HOUSESITE TOTAL TAX	333.20	
FOR INCOME TAX PURPOSES		

·	ASSESSED VA	LUE					
REAL		200,500					
TOTAL TAXABLE	E VALUE	200,500					
GRAND LIST VA	ALUES	2,005.00					
	MUNICIPAL T	AXES			EDUCATIO	N TAXES	
TAX RATE NAME	TAX RATE	x GRAND LIST =	TAXES	TAX RATE NAME	TAX RATE	x GRAND LIST =	TAXES
VILL TAX	0.1805	x2,005.00=	361.9	D			
				See revers	se side for educat:	ion	
					alculation informa		
					-		
				Payments 1 08/15/2023	EDUCATION STA		

	2 / /	TAX SUMMARY
		Municipal + Education
TOTAL MUNICIPAL TAX 361.90	3 / /	TOTAL TAX 361.90
MUNICIPAL STATE PAYMENT	4 / /	TOTAL STATE PAYMENT
MUNICIPAL NET TAX DUE	, ,	TOTAL NET TAX DUE
DETACH THE STUB BELOW AND RET	TURN WITH YOUR	PAYMENT

PAYMENT DUE	TAX YEAR					
08/15/2023	2023					
OWNER NAME	•					
CLOSE COURTNEY E						
PARCEL ID						
109-020-	109-020-					
AMOUNT						
DUE						
AMOUNT						
PAID						

MAIL TO:

VILLAGE OF JOHNSON PO BOX 603

JOHNSON VT 05656

802-635-2611

TAX BILL

PARCEL ID	BILL DATE	TAX YEAR
500-080.	09/20/2023	2023

Location: 124 RAILROAD ST Description: .4 AC & DWL

OWNER CLOUTIER NATHANIEL R PO BOX 564 JOHNSON VT 05656

HOUSESITE TAX INFO	RMATION
SPAN # 336-104-11065 S	CL CODE:104
TOTAL PARCEL ACRES	0.40
HOUSESITE VALUE	190,200
HOUSESITE EDUCATION TAX	
HOUSESITE MUNICIPAL TAX	343.31
HOUSESITE TOTAL TAX	343.31
FOR INCOME TAX PU	RPOSES

TOTAL TAX

TOTAL STATE PAYMENT

TOTAL NET TAX DUE

343.31

\bigcap	ASSESSED VAI	LUE			
REAL		190,200			
	TAXABLE VALUE	190,200			
GRAND	LIST VALUES	1,902.00			
TAX RATE	MUNICIPAL TA NAME TAX RATE	AXES x GRAND LIST =	TAXES	TAX RATE NAME	EDUCATION TAXES TAX RATE x GRAND LIST = TAXES
VILL TAX	0.1805	x1,902.00=	343.3		
				tax rate ca	e side for education llculation information.
				Payments 1 08/15/2023	EDUCATION STATE PAYMENT
				2 / /	TAX SUMMARY Municipal + Education

3

343.31

DETACH THE STUB BELOW AND RETURN WITH YOUR PAYMENT

/ /

VILLAGE OF JOHNSON

TOTAL MUNICIPAL TAX

MUNICIPAL STATE PAYMENT MUNICIPAL NET TAX DUE

PAYMENT DUE	TAX YEAR
08/15/2023	2023
OWNER NAME	
CLOUTIER NATHANIEL R	
PARCEL ID	
500-080-	
AMOUNT	
DUE	
AMOUNT	
PAID	

PAYABLE TO MAIL TO):	VILLZ JO	AGE (PO BO HNSON	X 603		NSON
TAX	BILL		802-63	5-261	1	
PARCEL II	D BILL DATI	E TAX YEAR				
525-005.	09/20/202	3 2023				
	CNJ LLC PO BOX 3106 STOWE VT 0567		1 & 2 & 3			# 336-104-10547 SCL CODE:104 PARCEL ACRES 4.40
						FOR INCOME TAX PURPOSES
	ASSESSED VALU	JE				
REAL		794,700				
TOTAL TAXA	BLE VALUE	794,700				
GRAND LIST	VALUES	7,947.00				
TAX RATE NAME	MUNICIPAL TAX TAX RATE x	ES GRAND LIST =	TAXES	TAX RATE	NAME	EDUCATION TAXES TAX RATE x GRAND LIST = TAXES
VILL TAX	0.1805	x7,947.00=	1,434.43	5	ax rate ca	se side for education alculation information.
				1 08,	/15/2023	EDUCATION STATE PAYMENT
				2	/ /	TAX SUMMARY Municipal + Education
	TOTAL MUNIC		1,434.43	_		TOTAL TAX 1,434.43 TOTAL STATE PAYMENT
	MUNICIPAL STATE MUNICIPAL NET			4	/ /	TOTAL NET TAX DUE
		H THE STUB BE	LOW AND RE	TURN WI	TH YOUR	

PAYMENT DUE	TAX YEAR
08/15/2023	2023
OWNER NAME	
CNJ LLC	
PARCEL ID	
525-005-	
AMOUNT	
DUE	
AMOUNT	
PAID	

PAYABLE TO: MAIL TO: TAX BI	LL	VILL2	PO BO PO BO	OX 6 VT	03 05656	NSON			
			802-63	35-2	6TT				
PARCEL ID	BILL DATE	TAX YEAR							
131-085.	09/20/2023	2023							
Location: 197 K Description: 199					SPAN	# 336-10	4-10293	SCL CODE:	104
COCH 3997	IRAN JOSEPH IRAN BRANDIE ' MINES RD LL VT 0584					FOR II	NCOME TAX	V PURPOSES	
ASS	SESSED VALUE								$ \longrightarrow $
REAL		20,400							
TOTAL TAXABLE V	ALUE	20,400							
GRAND LIST VALU	ES	204.00							
TAX RATE NAME	MUNICIPAL TAXES TAX RATE x G		TAXES	TAX F	RATE NAME		UCATION TA RATE x G	XES RAND LIST =	TAXES
VILL TAX	0.1805	x204.00=	36.8	2					
					tax rate c	se side for alculation i	education information.		
				1 1	08/15/2023	EDUCATIO	N STATE P.	AYMENT	
				2	/ /	м	unicipal	SUMMARY + Education	
	TOTAL MUNICIE		36.8		/ /		TOTAL TA		36.82
	CIPAL STATE I NICIPAL NET I			4	/ /		ATE PAYME NET TAX D		
MO		THE STUB BE	LOW AND R	ETURN	WITH_YOUR				

PAYMENT DUE	TAX YEAR									
08/15/2023	2023									
OWNER NAME	IER NAME									
COCHRAN JOSEPH										
PARCEL ID	PARCEL ID									
131-085-										
AMOUNT	UNT									
DUE										
AMOUNT										
PAID										

MAIL TO:

VILLAGE OF JOHNSON PO BOX 603

JOHNSON VT 05656

802-635-2611

TAX BILL

PARCEL ID	BILL DATE	TAX YEAR
515-080.	09/20/2023	2023

Location: 142 CLARK AVE Description: 2.6 AC & DWL

OWNER COLE ALAN F - LIFE ESTATE 142 CLARK AVE JOHNSON VT 05656

MUNICIPAL NET TAX DUE

HOUSESITE TAX INFORMATIO	N
SPAN # 336-104-10224 SCL COI	DE:104
TOTAL PARCEL ACRES	2.60
HOUSESITE VALUE 2	01,900
HOUSESITE EDUCATION TAX	
HOUSESITE MUNICIPAL TAX	364.43
HOUSESITE TOTAL TAX	364.43
FOR INCOME TAX PURPOSES	

TOTAL NET TAX DUE

	ASSESSED VA	LUE								
REAL		203,800								
TOTAL T	TAXABLE VALUE	203,800								
GRAND L	IST VALUES	2,038.00								
	MUNICIPAL T	AXES				I	DUCATIC	ON TAXES		
TAX RATE N	NAME TAX RATE	x GRAND LIST =	ΤΑΣ	XES	TAX RATE NAME	TA	X RATE	x GRAND L	IST =	TAXES
VILL TAX	0.1805	x2,038.00=	36	57.86	See rever tax rate c	se side fo alculation				
					Payments 1 08/15/2023	EDUCATI	ON STA	TE PAYMENT	<u>.</u>	
L					2 / / / 3 / /		Munici	TAX SUMMAN Pal + Edu AL TAX		367.86
		ICIPAL TAX	367	7.86		TOTAL S	-			
	MUNICIPAL STA	TE PAYMENT			4 / /	1 TOTAL S	IALC PA	AIMENI		

DETACH THE STUB BELOW AND RETURN WITH YOUR PAYMENT

PAYMENT DUE	TAX YEAR							
08/15/2023	2023							
OWNER NAME								
COLE ALAN F - LIFE ESTATE								
PARCEL ID	PARCEL ID							
515-080-								
AMOUNT	AMOUNT							
DUE								
AMOUNT	T							
PAID								

PAYABLE TO MAIL TO TAX	:		PO BC DHNSON	OF JOH x 603 VT 05656 5-2611	NSON	
PARCEL ID	BILL DA	TE TAX YEAR				
585-010.	09/20/20	23 2023				
Location: 22	UPPER FRENC	H HILL RD			HOUSESITE TAX INFO	RMATION
	.9 AC & DWL			SPAN	# 336-104-11119	SCL CODE: 104
				TOTAI	PARCEL ACRES	0.90
	COLLARD KYLE COLLARD NOEL				SITE VALUE SITE EDUCATION TAX	130,900
:	22 UPPER FRE	NCH HILL RD		HOUSE	SITE MUNICIPAL TAX	236.27
	JOHNSON VT	05656		HOUSE	SITE TOTAL TAX	236.27
					FOR INCOME TAX PU	RPOSES
[ASSESSED VA	LUE				
TOTAL TAXABI	LE VALUE	130,900				
GRAND LIST V	/ALUES	1,309.00				
TAX RATE NAME	MUNICIPAL T	AXES x GRAND LIST =	TAXES	TAX RATE NAME	EDUCATION TAXES TAX RATE x GRAND	LIST = TAXES
VILL TAX	0.1805	x GRAND LISI = x1,309.00=	236.27		IAX RAIE X GRAND	LISI = IAXES
				See rever tax rate c Payments 1 08/15/2023	se side for education alculation information. EDUCATION STATE PAYME	
	TOTAL MUNI MUNICIPAL STA MUNICIPAL N		236.27	2 / / 3 / / 4 / /	TAX SUMM Municipal + E TOTAL TAX TOTAL STATE PAYMENT TOTAL NET TAX DUE	

DETACH THE STUB BELOW AND RETURN WITH YOUR PAYMENT

VILLAGE OF JOHNSON

PAYMENT DUE	TAX YEAR									
08/15/2023	2023									
OWNER NAME	WNER NAME									
COLLARD KYLE D	COLLARD KYLE D									
PARCEL ID	PARCEL ID									
585-010-										
AMOUNT										
DUE										
AMOUNT										
PAID										

PAYABLE T MAIL T TAX			JC VILL	PO B DHNSON	OX VT	603 056	656	NSON
				802-6	35-	261	L	
PARCEL :	ID	BILL DATE	TAX YEAR)				
415-010.		09/20/2023	2023)				
Location: Descriptio								# 336-104-10376 SCL CODE: 104 PARCEL ACRES 0.99
OWNER	PO BC	GE HILL AP2 DX 337 ON VT 0569	-	LLC				FOR INCOME TAX PURPOSES
	ASSE	SSED VALUE						
REAL			39,700					
TOTAL TAX	ABLE VA	LUE	39 , 700	-				
GRAND LIST	VALUE:	5	397.00					
TAX RATE NAME		NICIPAL TAXES TAX RATE x G	RAND LIST =	TAXES	5 TAX	RATE	NAME	EDUCATION TAXES TAX RATE x GRAND LIST = TAXES
VILL TAX		0.1805	x397.00=	71.	66			se side for education alculation information.
					1	Payme 08/1	15/2023	EDUCATION STATE PAYMENT
	T	OTAL MUNICIP	AL TAX	71.6	2		/ /	TAX SUMMARY Municipal + Education TOTAL TAX 71.66
	MUNIC	IPAL STATE P IC <u>IPAL NET T</u>	AYMENT		4		/ /	TOTAL STATE PAYMENT TOTAL NET TAX DUE
		DETACH	THE STUB BE	LOW AND	RETUR	N WIT	H YOUR	PAYMENT

PAYMENT DUE	TAX YEAR							
08/15/2023	2023							
OWNER NAME								
COLLEGE HILL APARTMENTS, LLC								
PARCEL ID	PARCEL ID							
415-010-	415-010-							
AMOUNT	NT							
DUE								
AMOUNT								
PAID								

PAYABLE MAIL			JC VILL	AGE PO E DHNSON	SOX 6	503		1201	N			
				802-6	35-2	2611						
PARCEL	ID	BILL DATE	TAX YEAR)								
415-020.		09/20/2023	3 2023)								
Location:	100 C	OLLEGE HIL	L			(
Descripti	on: 0.2	7 AC/2 APT	BLDG & (IA	415-01	4.6				.04-108: L ACRES		CL CODI	E:104 0.27
OWNER		EGE HILL AN DX 337	PARTMENTS, 1	LLC								
	JOHNS	SON VT 05	656									
								FOR	INCOME	TAX PU	RPOSES	
	ASSI	ESSED VALU	E									
REAL			581,800									
TOTAL TAX	ABLE VA	LUE -	581,800									
GRAND LIS	T VALUE	S	5,818.00									
		JNICIPAL TAXE	S						EDUCATIO	N TAXES		
TAX RATE NAM	E		GRAND LIST =	TAXE		RATE N	AME	Tž	AX RATE	x GRAND	LIST =	TAXES
VILL TAX		0.1805	x5,818.00=	1,050.		tax Paymen	rate ca	EDUCAT	T)		ARY	57.
		OTAL MUNICI	סאד שאש	1,050.	3		/ /			L TAX		1,050.15
		IPAL STATE		I,050.	4		/ /	TOTAL S	STATE PA	YMENT		
		ICIPAL NET					/ /	TOTAI	NET TA	X DUE		
		DETACE	H THE STUB BE	LOW AND	RETURN	N WITH	YOUR	PAYMEN				

PAYMENT DUE	TAX YEAR									
08/15/2023	2023									
OWNER NAME	R NAME									
COLLEGE HILL APARTMENTS, LLC										
PARCEL ID										
415-020-										
AMOUNT										
DUE										
AMOUNT										
PAID										

PAYABLE TO: MAIL TO:		JC	AGE PO B DHNSON	OX	603		NSON			
TAX BI	LL		802-6	35-	2611					
PARCEL ID	BILL DATE	TAX YEAR	١							
901-001.	09/20/2023	2023								
Location: Description: CAN	BLE REAL PRO	PERTY				SPAN	# 336-104	-11665	SCL COD	E:104
PROF	AST OF VT LI PERTY TAX DE COMCAST CEN ADELPHIA PA	PT FER 32ND FI	LOOR			L.	FOR IN	ICOME TAX	DURPOSES	
ASS	SESSED VALUE									
PERSONAL PROPER EXEMPTION CONTR TOTAL TAXABLE V	ACT –	662,455 662,455 0								
GRAND LIST VALU	ES	0.00								
TAX RATE NAME	MUNICIPAL TAXES TAX RATE x G		TAXE	S TAX	K RATE N	IAME		JCATION TAX RATE x GI	KES RAND LIST =	TAXES
					tax	rate ca	se side for e alculation in			
				1	Paymen 08/15	ts 5/2023	EDUCATION	I STATE PA	AYMENT	
	TOTAL MINITOTY		0.	2		/ /	. Mu		SUMMARY + Educatio	on 0.00
MUNI	TOTAL MUNICIP CIPAL STATE F NICIPAL NET T	AYMENT		4		/ /	TOTAL N	ATE PAYMEN IET TAX DU		

PAYMENT DUE	TAX YEAR						
08/15/2023	2023						
OWNER NAME							
COMCAST OF VT LLC	COMCAST OF VT LLC						
PARCEL ID							
901-001-							
AMOUNT							
DUE	E						
AMOUNT							
PAID							

PAYABLE	TO:

MAIL TO:

VILLAGE OF JOHNSON PO BOX 603 JOHNSON VT 05656

TAX BILL

802-635-2611

PARCEL ID	BILL DATE	TAX YEAR
600-085.	09/20/2023	2023

Location: 103 LOWER MAIN W - SEE NOTES FOR MAILING Description: 0.34 AC & BANK

OWNER COMMUNITY BANK, NATIONAL ASSOC C/O NEVILLE COMPANIES, INC 5790 WIDEWATERS PARKWAY DEWITT NY 13214

SPAN # 336-104-10783 SCL CODE: 104 TOTAL PARCEL ACRES

0.34

FOR INCOME TAX PURPOSES

ASS	SESSED VALUE									
REAL		502,200								
TOTAL TAXABLE V		502,200								
		5,022.00								
TAX RATE NAME	MUNICIPAL TAXES TAX RATE x G	; RAND LIST =	ТАХ	ES T	AX RATE NAME		DUCATIO K RATE	N TAXES	LIST =	TAXES
VILL TAX	0.1805	x5,022.00=	90	6.47	tax rate o Payments 08/15/2023	EDUCATIO	informat	re paymen	-	
				2		1	ſunici		ARY ducation	
	TOTAL MUNICIE		906	5.47		TOTAL ST	-	L TAX		906.47
	CIPAL STATE 1 NICIPAL NET 1			4	/ /	-	NET TA			

DETACH THE STUB BELOW AND RETURN WITH YOUR PAYMENT

PAYMENT DUE	TAX YEAR							
08/15/2023	2023							
OWNER NAME								
COMMUNITY BANK, NATIONAL ASSOC	MUNITY BANK, NATIONAL ASSOC							
PARCEL ID								
600-085-								
AMOUNT	NT							
DUE								
AMOUNT								
PAID								

OWNER

MAIL TO:

VILLAGE OF JOHNSON PO BOX 603

JOHNSON VT 05656

802-635-2611

TAX BILL

PARCEL ID	BILL DATE	TAX YEAR
515-060.	09/20/2023	2023

Location: 118 CLARK AVE Description: 42.42 AC (16.18/VIL) & DWL/1 APT

TOTAL MUNICIPAL TAX

MUNICIPAL STATE PAYMENT MUNICIPAL NET TAX DUE

CONGER CHARLES S REVOCABLE LIVING TRUST 118 CLARK AVE JOHNSON VT 05656

HOUSESITE TAX INFORMATION
SPAN # 336-104-10234 SCL CODE: 104
TOTAL PARCEL ACRES 42.42
HOUSESITE EDUCATION TAX
HOUSESITE MUNICIPAL TAX
HOUSESITE TOTAL TAX
FOR INCOME TAX PURPOSES

TAX SUMMARY

Municipal + Education

86.64

TOTAL TAX

TOTAL STATE PAYMENT

TOTAL NET TAX DUE

	ASSESSED VA	LUE							
REAL		48,000							
EXEMPTION									
LAND USE		- 51,900	_						
TOTAL TAXABLE	VALUE	48,000							
GRAND LIST VA	LUES	480.00							
TAX RATE NAME	MUNICIPAL I TAX RATE	AXES x GRAND LIST =	TAXES	TAX RATE NAME		UCATION RATE	TAXES x GRAND LIS	ST =	TAXES
VILL TAX	0.1805	x480.00=	86.64	1					
				tax rate ca	se side for alculation :				
				Payments 1 08/15/2023	EDUCATIO	N STAT	E PAYMENT		

2

3

86.64

DETACH THE STUB BELOW AND RETURN WITH YOUR PAYMENT

1

1

PAYMENT DUE	TAX YEAR								
08/15/2023	23 2023								
OWNER NAME	NAME								
CONGER CHARLES S	NGER CHARLES S								
PARCEL ID	ARCEL ID								
515-060-	515-060-								
AMOUNT	UNT								
DUE									
AMOUNT									
PAID									

PAYABLE TO: MAIL TO:		JC	AGE PO BC DHNSON	X 603	3	NSON	
TAX B	ILL		802-63	5-261	.1		
PARCEL ID	BILL DA	TE TAX YEAR					
100-140.	09/20/20	23 2023					
Location: 240	LOWER MAIN	E				HOUSESITE TAX INFORM	MATION
Description:	0.12 AC & D	WL			SPAN	# 336-104-10107 SC	L CODE:104
					TOTAL	PARCEL ACRES	0.12
OWNER CO	ONTINO KEVIN	rv				SITE VALUE	115,700
	RATZAT ALLIS					SITE EDUCATION TAX	
	40 LOWER MAI OHNSON VT (SITE MUNICIPAL TAX	208.84
50	JANSON VI (19090			HOUSE	FOR INCOME TAX PUR	208.84
	ASSESSED VAI	JIE				FOR INCOME TAX FOR	FOSES
REAL		115,700					
TOTAL TAXABLE	VALUE	115,700					
GRAND LIST VA	LUES	1,157.00					
	MUNICIPAL TZ	-				EDUCATION TAXES	
TAX RATE NAME	TAX RATE	x GRAND LIST =	TAXES	TAX RAT	E NAME	TAX RATE x GRAND L	IST = TAXES
VILL TAX	0.1805	x1,157.00=	208.8		Coo morror	se side for education	
						alculation information.	
				_	ents /15/2023	EDUCATION STATE PAYMEN	г
				2	/ /	TAX SUMMA Municipal + Ed	
		CTDAL TAY	208.84	3	/ /	TOTAL TAX	208.84
	TOTAL MUNI	CILUI INV					
м	JNICIPAL STAI			4	/ /	TOTAL STATE PAYMENT TOTAL NET TAX DUE	

PAYMENT DUE	TAX YEAR							
08/15/2023	2023							
OWNER NAME	•							
CONTINO KEVIN V	CONTINO KEVIN V							
PARCEL ID								
100-140-								
AMOUNT								
DUE	E							
AMOUNT								
PAID								

PAYABLE MAIL TAX		JL.	VIJ	JOHNSO	BOX 6	503 05656	NSON			
PARCEL	ID	BILL DA	TE TAX Y	EAR						
600-148.		09/20/20	023 2023							
Location: Descripti							# 336-104-10		CL CODE:104 0.47	
OWNER	COTE 333 I	DENIS TERESA JOWER MA								
	JOHNS	SON VT	05656				FOR INCOM	1E TAX PUE	DUCEEC	
	ASSI	SSED VA	LUR				FOR INCOM	IL IAX FUI		\dashv
REAL	11001		216	700						
TOTAL TAX	ABLE VA	LUE	216,	,700						
GRAND LIS	T VALUE	S	2,167	7.00						
TAX RATE NAM		NICIPAL T TAX RATE	AXES x GRAND LIS	ST = T2	XES TAX	RATE NAME		ION TAXES E x GRAND	LIST = TA	XES
VILL TAX		0.1805	x2,167.	00= 3	91.14					
							se side for educa alculation inform			
					1	Payments 08/15/2023	EDUCATION ST	TATE PAYMEN	1T	
					2	/ /	Munio	TAX SUMM		
			ICIPAL TAX TE PAYMENT	39	91.14 4	/ /	TOTAL STATE		391	1.14
	MUN		ET TAX DUE				TOTAL NET	TAX DUE		J
		DET	ACH THE ST	UB BELOW AN	D RETURN	WITH YOUR	PAYMENT			

PAYMENT DUE	TAX YEAR					
08/15/2023	2023					
OWNER NAME						
COTE DENIS						
PARCEL ID						
600-148-						
AMOUNT						
DUE						
AMOUNT						
PAID						

PAYABLE TO: MAIL TO: TAX BILL		AGE PO BO HNSON 802-63) XC VT	603 056	56	NSON		
PARCEL ID BILL DATE	E TAX YEAR							
131-020. 09/20/2023	3 2023							
Location: 118 KATY WIN RD								
Description: 1976 SKYLINE	GREENBRIAR M	Н			SPAN	# 336-104-1010	5 SCL CODE:	104
OWNER COUTURE JOSHUA WHEELER BRANDY 118 KATY WIN R JOHNSON VT 27	D							
					l	FOR INCOME	TAX PURPOSES	J
ASSESSED VALU	E							
REAL	7,600							
TOTAL TAXABLE VALUE	7,600							
GRAND LIST VALUES	76.00							
MUNICIPAL TAX						EDUCATIO		
TAX RATE NAME TAX RATE x VILL TAX 0.1805	GRAND LIST = x76.00=	TAXES			e revers	se side for educati		TAXES
			1	Paymer		alculation informat		
			2		/ /	Munici	AX SUMMARY pal + Education	
TOTAL MUNIC: MUNICIPAL STATE MUNIC <u>IPAL NE</u> T	PAYMENT	13.7			/ /	TOTA TOTAL STATE PA TOTAL NET TA		13.72

PAYMENT DUE	TAX YEAR					
08/15/2023	2023					
OWNER NAME						
COUTURE JOSHUA A						
PARCEL ID						
131-020-						
AMOUNT						
DUE						
AMOUNT						
PAID						

PAYABLE TO: MAIL TO:		VILLA JC	AGE PO BO DHNSON	OX 60)3	NSON		
TAX BI			802-63	35-26	511			
PARCEL ID	BILL DATE	TAX YEAR						
429-015.	09/20/2023							
272		LLC EET				# 336-104-10 PARCEL ACRI		CODE: 104 1.69
						FOR INCOM	E TAX PURPOS	ES
AS	SESSED VALU	E						
REAL	_	168,500						
TOTAL TAXABLE		168,500						
GRAND LIST VALU		1,685.00						
TAX RATE NAME	MUNICIPAL TAXE TAX RATE x	S GRAND LIST =	TAXES	TAX RA	TE NAME		ION TAXES X GRAND LIST	= TAXES
VILL TAX	0.1805	x1,685.00=	304.1	Pa		Munic	ation. ATE PAYMENT TAX SUMMARY ipal + Educa	
	TOTAL MUNICI	PAL TAX	304.1	-	/ /		TAL TAX	304.14
	ICIPAL STATE			4	/ /	TOTAL STATE		
М	UNICIPAL NET	TAX DUE H THE STUB BE	LOW AND R	ETU <u>RN</u>	VITH YOUR	TOTAL NET	TAX DUE	

PAYMENT DUE	TAX YEAR					
08/15/2023	2023					
OWNER NAME						
CRABTREE HOME LLC						
PARCEL ID						
429-015-						
AMOUNT						
DUE						
AMOUNT						
PAID						

MAIL TO:

VILLAGE OF JOHNSON PO BOX 603

JOHNSON VT 05656

TAX BILL

802-635-2611

PARCEL ID	BILL DATE	TAX YEAR
515-030.	09/20/2023	2023

Location: 62 CLARK AVE Description: 0.21 AC & DWL

OWNER CREWS ANDREW S & LISA G 62 CLARK AVE JOHNSON VT 05656

HOUSESITE TAX INFORMATION	1
SPAN # 336-104-11143 SCL COD	E:104
TOTAL PARCEL ACRES	0.21
HOUSESITE VALUE 14	47,100
HOUSESITE EDUCATION TAX	
HOUSESITE MUNICIPAL TAX	265.52
HOUSESITE TOTAL TAX	265.52
FOR INCOME TAX PURPOSES	

	ASSESSED VA	LOR						
REAL		147,100						
TOTAL	TAXABLE VALUE	147,100						
GRAND	LIST VALUES	1,471.00						
r	MUNICIPAL T	AXES				EDUCAI	ION TAXES	
TAX RAT		XXES X GRAND LIST =	TA	XES	TAX RATE NAME	EDUCAI TAX RAT		TAXES
TAX RAT				xes 55.52				TAXES
	E NAME TAX RATE	x GRAND LIST =						TAXES
	E NAME TAX RATE	x GRAND LIST =				TAX RAT	E x GRAND LIST =	TAXES
	E NAME TAX RATE	x GRAND LIST =			See revers		x GRAND LIST =	TAXES
	E NAME TAX RATE	x GRAND LIST =			See revers	TAX RAT se side for educ alculation infor	x GRAND LIST =	TAXES
	E NAME TAX RATE	x GRAND LIST =			See revers tax rate c	TAX RAT	x GRAND LIST =	TAXES

	2 / /	TAX SUMMARY
		Municipal + Education
	3 / /	TOTAL TAX 265.52
TOTAL MUNICIPAL TAX 265.52		
		TOTAL STATE PAYMENT
MUNICIPAL STATE PAYMENT	4 / /	
MUNICIPAL NET TAX DUE	, ,	TOTAL NET TAX DUE

DETACH THE STUB BELOW AND RETURN WITH YOUR PAYMENT

PAYMENT DUE	TAX YEAR				
08/15/2023	2023				
OWNER NAME					
CREWS ANDREW S & LISA G					
PARCEL ID					
515-030-					
AMOUNT					
DUE					
AMOUNT					
PAID					

PAYABLE TO: MAIL TO:	JC	AGE PO BO DHNSON	OX 6	03	NSON	
TAX BILL		802-6	35-2	611		
PARCEL ID BILL	DATE TAX YEAR	١				
615-065. 09/20	/2023 2023)				
Location: 107 PARK ST		, ,			HOUSESITE TAX INFORM	ATION
Description: 2008 COLO	NY MH			SPAN	# 336-104-11946 SC	L CODE:104
OWNER CROSS CERE 201 MASON					SITE VALUE SITE EDUCATION TAX	42,600
HYDE PARK					SITE MUNICIPAL TAX	76.89
					SITE TOTAL TAX	76.89
					FOR INCOME TAX PURE	
ASSESSED	VALUE					
TOTAL TAXABLE VALUE	42,600					
GRAND LIST VALUES	426.00					
MUNICIPA			_		EDUCATION TAXES	
TAX RATE NAME TAX RA VILL TAX 0.11	TE x GRAND LIST = 805 x426.00=	TAXES 76.1			TAX RATE x GRAND LI	IST = TAXES
			B	tax rate ca ayments	alculation information.	
			1	08/15/2023	EDUCATION STATE PAYMENT	
			2	/ /	TAX SUMMAN Municipal + Edu TOTAL TAX	
	UNICIPAL TAX	76.8			TOTAL TAX TOTAL STATE PAYMENT	/0.89
	STATE PAYMENT NET TAX DUE		4	/ /	TOTAL NET TAX DUE	
	DETACH THE STUB BE	LOW AND I	RETURN	WITH YOUR		

PAYMENT DUE	TAX YEAR
08/15/2023	2023
OWNER NAME	·
CROSS CERESE	
PARCEL ID	
615-065-	
AMOUNT	
DUE	
AMOUNT	
PAID	

PAYABLE TO: MAIL TO: TAX BI	LL		GE (PO BC HNSON 302-63	X 60 VT 0	3 5656	NSON	
PARCEL ID	BILL DATE	TAX YEAR					
134-045.	09/20/2023	2023					
Location: 53 KA Description: 19					SPAN	HOUSESITE TAX INFORMA # 336-104-10769 SCL	TION CODE:104
53	FING DANIEL KATY WIN E NSON VT 056	56			HOUSE	SITE VALUE SITE EDUCATION TAX SITE MUNICIPAL TAX	23,100
0.011		50				FOR INCOME TAX PURPO	41.70 41.70 DSES
AS	SESSED VALUE						
TOTAL TAXABLE V	ALUE	23,100					
GRAND LIST VALU	ES	231.00					
TAX RATE NAME	MUNICIPAL TAXES TAX RATE x G		TAXES	TAX RAT	'E NAME	EDUCATION TAXES TAX RATE x GRAND LIS	T = TAXES
VILL TAX	0.1805	x231.00=	41.70	Pay 1 0 2	See revers tax rate c ments 8/15/2023 / /	se side for education alculation information. EDUCATION STATE PAYMENT TAX SUMMAR Municipal + Educ	ž
	TOTAL MUNICIE	PAL TAX	41.70	3	/ /	TOTAL TAX	41.70
	ICIPAL STATE H JNIC <u>IPAL NET T</u>			4	/ /	TOTAL STATE PAYMENT TOTAL NET TAX DUE	
		THE STUB BEL	OW AND RE	TURN W	ITH YOUR	PAYMENT	

PAYMENT DUE	TAX YEAR						
08/15/2023	2023						
OWNER NAME	•						
CUTTING DANIEL							
PARCEL ID							
134-045-	134-045-						
AMOUNT							
DUE							
AMOUNT							
PAID							

PAYABLE TO: MAIL TO:			PO BO	OF JC 0X 603 VT 0565		NSON			
TAX B			802-63	35-2611					
PARCEL ID	BILL DA	TE TAX YEAR							
615-067.	09/20/20	23 2023							
Location: 115 Description: 1		N MH		s	PAN	HOUSES # 336-10	ITE TAX INF 4-11829	ORMATION SCL CODE:	:104
11	TTING DAWN 5 PARK ST HNSON VT ()5656		н	OUSE	SITE MUN SITE TOI	JCATION TAX	:	,800 14.08 14.08
A	SSESSED VA	LUE							
REAL		7,800							
TOTAL TAXABLE	VALUE	7,800							
GRAND LIST VAL	JUES	78.00							
TAX RATE NAME	MUNICIPAL TAX RATE	AXES x GRAND LIST =	TAXES	TAX RATE NA	ME		UCATION TAXES RATE x GRAN	D LIST =	TAXES
VILL TAX	0.1805	x78.00=	14.0	See tax r Payment: 1 08/15/ 2	sate ca 2023 / /	EDUCATIO	education information. N STATE PAYN TAX SUN unicipal +	MARY	
	TOTAL MUNI	CIPAL TAX	14.08		/ /		TOTAL TAX		14.08
	NICIPAL STAT MUNICIPAL NE			4	/ /		ATE PAYMENT NET TAX DUE		
		ACH THE STUB BE	LOW AND R	ETURN WITH	YOUR				

PAYMENT DUE	TAX YEAR
08/15/2023	2023
OWNER NAME	·
CUTTING DAWN	
PARCEL ID	
615-067-	
AMOUNT	
DUE	
AMOUNT	
PAID	

PAYABLE	<i>TO:</i>	VILLAGE (OF	JOHNSON
MAIL	TO:	PO BO	X 60)3

JOHNSON VT 05656

TAX BILL

802-635-2611

PARCEL ID	BILL DATE	TAX YEAR
200-205.	09/20/2023	2023

Location: 723 VT RTE 100C Description: 0.3 AC & DWL-.22 AC VILLAGE

OWNER D & R FAMILY PROPERTIES LLC PO BOX 169 JOHNSON VT 05656

SPAN # 336-104-10896 SCL CODE: 104 TOTAL PARCEL ACRES

0.30

FOR INCOME TAX PURPOSES

\bigcap		ASSESSED VA	LUE									
REAL			114,650									
TOTAL	TAXAI	BLE VALUE	114,650									
GRAND	LIST	VALUES	1,146.50									
TAX RATE	NAME	MUNICIPAL T TAX RATE	AXES x GRAND LIST =	TA	XES	TAX	RATE NAME		EDUCATI TAX RATE	ON TAXES x GRAND	LIST =	TAXES
VILL TAX		0.1805	x1,146.50=	20)6.94	1		calculati		ATE PAYMI		
		MUNICIPAL STA			6.94	3	/	TOT	TOT STATE I AL NET I	AL TAX PAYMENT	<u></u>	206.94

PAYMENT DUE	TAX YEAR
08/15/2023	2023
OWNER NAME	
D & R FAMILY PROPERTIES LLC	
PARCEL ID	
200-205-	
AMOUNT	
DUE	
AMOUNT	
PAID	

PAYABLE TO: MAIL TO: TAX B		JC VILL	AGE PO BO DHNSON	OX 6	03	NSON	
IAA D			802-6	35-2	611		
PARCEL ID	BILL DATE	HTAX YEAR					
615-075.	09/20/2023	3 2023					
Location: 123	PARK ST					HOUSESITE TAX INFORM	ATION
Description: 1		Ι			SPAN	# 336-104-11384 SC	L CODE:104
	IGLE PAUL 3 PARK ST					SITE VALUE SITE EDUCATION TAX	10,300
JO	HNSON VT 05	656			HOUSE	SITE MUNICIPAL TAX	18.59
					HOUSE	SITE TOTAL TAX	18.59
						FOR INCOME TAX PURE	POSES
A	SSESSED VALU	E					
TOTAL TAXABLE	VALUE	10,300					
GRAND LIST VAL	UES	103.00					
	MUNICIPAL TAXE	S	I			EDUCATION TAXES	
TAX RATE NAME VILL TAX	TAX RATE x 0.1805	GRAND LIST = x103.00=	TAXES		RATE NAME	TAX RATE x GRAND L	IST = TAXES
				F		se side for education alculation information. EDUCATION STATE PAYMENT	
	TOTAL MUNICI NICIPAL STATE MUNICIPAL NET	PAYMENT	18.5	4	/ /	TAX SUMMAI Municipal + Edu TOTAL TAX TOTAL STATE PAYMENT TOTAL NET TAX DUE	

PAYMENT DUE	TAX YEAR
08/15/2023	2023
OWNER NAME	•
DAIGLE PAUL	
PARCEL ID	
615-075-	
AMOUNT	
DUE	
AMOUNT	
PAID	

MAIL TO:

VILLAGE OF JOHNSON PO BOX 603

JOHNSON VT 05656

802-635-2611

TAX BILL

PARCEL ID	BILL DATE	TAX YEAR
576-030.	09/20/2023	2023

Location: 100 CREAMERY RD Description: 0.41 AC & DWL

OWNER DAVIS MICHAEL G & RENEE S 100 CREAMERY RD JOHNSON VT 05656

HOUSESITE TAX INFORMATIO	N
SPAN # 336-104-11514 SCL COI	DE:104
TOTAL PARCEL ACRES	0.41
HOUSESITE VALUE 1	24,700
HOUSESITE EDUCATION TAX	
HOUSESITE MUNICIPAL TAX	225.08
HOUSESITE TOTAL TAX	225.08
FOR INCOME TAX PURPOSES	

	ASSESSED V	ALUE					
REAL		124,700					
TOTAL	TAXABLE VALUE	124,700					
GRAND	LIST VALUES	1,247.00					
	MUNICIPAL	TAXES			EDUCATI	ON TAXES	
TAX RATI	E NAME TAX RATE	x GRAND LIST =	TAXES	TAX RATE NAME	TAX RATE	x GRAND LIST =	TAXES
VILL TAX	0.1805	x1,247.00=	225.08	3			
					e side for educat		
					lculation information		
					_		
				Payments			
				1 09/15/2022	EDUCATION STA	TE PAYMENT	

	1 08/	15/2023	EDUCATION STATE PAYMENT
	2	/ /	TAX SUMMARY
	3	/ /	Municipal + Education
TOTAL MUNICIPAL TAX 225.08	5	/ /	TOTAL TAX 225.08
MUNICIPAL STATE PAYMENT	4	/ /	TOTAL STATE PAYMENT
MUNICIPAL NET TAX DUE			TOTAL NET TAX DUE
DETACH THE STUB BELOW AND RE	TURN WIT	H YOUR	PAYMENT

PAYMENT DUE	TAX YEAR	
08/15/2023	2023	
OWNER NAME		
DAVIS MICHAEL G & RENEE S		
PARCEL ID		
576-030-		
AMOUNT		
DUE		
AMOUNT		
PAID		

PAYABLE TO: MAIL TO: **VILLAGE OF JOHNSON** PO BOX 603 JOHNSON VT 05656 **TAX BILL BILL DATE TAX YEAR** 100-195. 09/20/2023 2023 Location: 321 LOWER MAIN E HOUSESITE TAX INFORM

Description: 2.35 AC & DWL

OWNER DELISLE DEVIN PO BOX 594 JOHNSON VT 05656

HOUSESITE TAX INFORMATION	N
SPAN # 336-104-11210 SCL COD	E:104
TOTAL PARCEL ACRES	2.35
HOUSESITE VALUE 2.	39,100
HOUSESITE EDUCATION TAX	
HOUSESITE MUNICIPAL TAX	431.58
HOUSESITE TOTAL TAX	431.58
FOR INCOME TAX PURPOSES	

	ASSESSED VAI	LUE				
REAL		240,000				
TOTAL TAXAE	BLE VALUE	240,000				
GRAND LIST	VALUES	2,400.00				
=	MUNICIPAL TZ	AXES			EDUCATION TAXES	
TAX RATE NAME		x GRAND LIST =	TAXES	TAX RATE NAME		LIST = TAXES
VILL TAX	0.1805	x2,400.00=	433.20	See rever tax rate c	se side for education alculation information.	
				Payments]	
				1 08/15/2023 2 / /	EDUCATION STATE PAYM	MARY
				2 ((Municipal +	Education
	TOTAL MUNI	CIPAL TAX	433.20	3 / /	TOTAL TAX	433.20
	MUNICIPAL STAT	TE PAYMENT		4 / /	TOTAL STATE PAYMENT	
	MUNICIPAL NE	T TAX DUE		, , ,	TOTAL NET TAX DUE	
	DETA	ACH THE STUB BEL	OW AND RE	TURN WITH YOUR	PAYMENT	

PAT	YMENT DUE	TAX YEAR	
08/15/	2023	2023	
OWNER NAME			
DELISLE DEVI	IN		
PARCEL ID			
100-195-			
AMOUNT			
DUE			
AMOUNT			
PAID			

PAYABLE TO MAIL TO	0:	-		PO BO OHNSON) XC	603		NSON
TAX	BTT	1 La		802-6	35-3	261	1	
PARCEL I	D	BILL DAT	E TAX YEAR	٦				
100-145.	C	9/20/202	23 2023]				
Location: 2 Description	n: 0.17	AC & 2		-				# 336-104-10284 SCL CODE:104 L PARCEL ACRES 0.17
OWNER	PO BO	ROGER						
		N VT 05	5656					
								FOR INCOME TAX PURPOSES
	ASSE	SSED VAL	UE					
REAL			121,900)				
TOTAL TAXA	BLE VAI	JUE	121,900	,				
GRAND LIST	VALUES	}	1,219.00)				
		NICIPAL TAX						EDUCATION TAXES
TAX RATE NAME	1		GRAND LIST =	TAXES		RATE	NAME	TAX RATE x GRAND LIST = TAXES
VILL TAX		0.1805	x1,219.00=	220.0)3			rse side for education calculation information.
					1	Payme 08/1	nts 15/2023	EDUCATION STATE PAYMENT
					2		/ /	TAX SUMMARY Municipal + Education
	тс	TAL MUNIC	IPAL TAX	220.0	-		/ /	TOTAL TAX 220.03
		PAL STATE			4		/ /	TOTAL STATE PAYMENT
	MUNI	CIPAL NET						TOTAL NET TAX DUE
		DETAC	CH THE STUB E	SELOW AND R	(ETUR	N WIT	H YOUR	- PAYMENT

PAYMENT DUE	TAX YEAR
08/15/2023	2023
OWNER NAME	-
DEMAR ROGER	
PARCEL ID	
100-145-	
AMOUNT	
DUE	
AMOUNT	
PAID	

PAYABLE TO: MAIL TO:			PO BC	OF J 0x 603 VT 056		NSON
TAX B		8	02-63	85-2611		
PARCEL ID	BILL DATE	TAX YEAR				
585-020.	09/20/2023	2023				
Location: 42	UPPER FRENCH H	HILL RD				
Description:	.37 AC & 1969	9 MH				# 336-104-10969 SCL CODE:104 L PARCEL ACRES 0.37
	EMAR ROGER					
	D BOX 169 DHNSON VT 056	56				
	JANSON VI 030	50				
					(FOR INCOME TAX PURPOSES
	ASSESSED VALUE	1				
REAL		51,600				
TOTAL TAXABLE	: VALUE	51,600				
GRAND LIST VA	LUES	516.00				
TAX RATE NAME	MUNICIPAL TAXES TAX RATE x (TAXES	TAX RATE N	IAME	EDUCATION TAXES TAX RATE x GRAND LIST = TAXI
VILL TAX	0.1805	x516.00=	93.14			
						rse side for education calculation information.
				Dermon	F a	_
				Paymen 1 08/15	5/2023	EDUCATION STATE PAYMENT
				2	/ /	TAX SUMMARY Municipal + Education
	TOTAL MUNICI	PAL TAX	93.14	- 3 1	/ /	TOTAL TAX 93.
M	UNICIPAL STATE	PAYMENT		4	/ /	TOTAL STATE PAYMENT
l	MUNICIPAL NET					TOTAL NET TAX DUE
	DETACH	THE STUB BELO	W AND RI	ETURN WITH	YOUR	R PAYMENT

PAYMENT DUE	TAX YEAR
08/15/2023	2023
OWNER NAME	
DEMAR ROGER	
PARCEL ID	
585-020-	
AMOUNT	
DUE	
AMOUNT	
PAID	

PAYABLE TO: MAIL TO: TAX B	ILL		PO BO	OX 6 VT	03 05656	NSON	
PARCEL ID		TAX YEAR	002-0	55-2			
FARCED ID	BILL DATE						
581-045.	09/20/2023	2023					
Location: 67 S Description: 0						I # 336-104-11387 SCL CODE: L PARCEL ACRES 0	104
PO	MARS COLLIN BOX 533 MNSON VT 056						
						FOR INCOME TAX PURPOSES	
A	SSESSED VALUE	163,700				1	
TOTAL TAXABLE	VALUE -	163,700					
GRAND LIST VAL		1,637.00					
GRAND HIST VAL	MUNICIPAL TAXES	-				EDUCATION TAXES	=
TAX RATE NAME	TAX RATE x G		TAXES	TAX	RATE NAME	TAX RATE x GRAND LIST =	TAXES
VILL TAX	0.1805	x1,637.00=	295.4	1 2	tax rate Payments 08/15/2023 / /	TAX SUMMARY Municipal + Education	
	TOTAL MUNICIE	PAL TAX	295.4	8	/ /	IOTAL TAX	295.48
	NICIPAL STATE			4	/ /	TOTAL STATE PAYMENT	
	UNICIPAL NET	TAX DUE THE STUB BEI				TOTAL NET TAX DUE	

PAYMENT DUE	TAX YEAR
08/15/2023	2023
OWNER NAME	·
DEMARS COLLIN J & KARLA	
PARCEL ID	
581-045-	
AMOUNT	
DUE	
AMOUNT	
PAID	

PAYABLE TO MAIL TO):		VILL.	AGE PO BO DHNSON	OX (503		NSON
TAX	ВТТ			802-63	35-2	261	1	
PARCEL II	D	BILL DATE	TAX YEAR)				
100-110.		09/20/2023	2023)				
Location: 2 Description								# 336-104-10023 SCL CODE: 104 L PARCEL ACRES 0.44
OWNER		S KARLA						
		X 533 ON VT 050	556					
	001110							
								FOR INCOME TAX PURPOSES
	ASSE	SSED VALU	E					
REAL			164,600					
TOTAL TAXAB	BLE VA	LUE -	164,600	-				
GRAND LIST	VALUES	5	1,646.00					
	MU	NICIPAL TAXE	IS					EDUCATION TAXES
TAX RATE NAME			GRAND LIST =	TAXES	—	RATE	NAME	TAX RATE x GRAND LIST = TAXES
VILL TAX		0.1805	xl,646.00=	297.1	0			rse side for education calculation information.
						Payme	nts	7
					1	08/2	15/2023	EDUCATION STATE PAYMENT
					2		/ /	TAX SUMMARY Municipal + Education
	T	OTAL MUNICI	PAL TAX	297.1	3 0		/ /	TOTAL TAX 297.10
		IPAL STATE			4		/ /	TOTAL STATE PAYMENT
	MUN	ICIPAL NET		_				TOTAL NET TAX DUE
		DETACI	I THE STUB BI	ELOW AND R	ETURI	V WIT	H YOUR	R PAYMENT

PAYMENT DUE	TAX YEAR
08/15/2023	2023
OWNER NAME	•
DEMARS KARLA	
PARCEL ID	
100-110-	
AMOUNT	
DUE	
AMOUNT	
PAID	

PAYABLE TO: MAIL TO:			PO BC	OF JC 0x 603		N	
		JC	HNSON	VT 0565	6		
TAX BI	HLL.		802-63	5-2611			
PARCEL ID	BILL DATE	TAX YEAR					
200-165.	09/20/2023	2023					
Location: 635 V	/T RTE 100C			ſ	HOUSE	SITE TAX INFO	RMATION
Description: 0.	65 AC & DWL			SI	PAN # 336-1	.04-10435	SCL CODE:104
				то	TAL PARCE	L ACRES	0.65
OWNER DER	OSIA CHRISTO	PHER			DUSESITE V	-	204,700
	MPSON HANNAH	I				DUCATION TAX	
-	BOX 574					UNICIPAL TAX	369.48
JOH	NSON VT 056	56		нс	DUSESITE T	-	369.48
		_		Ĺ	FOR	INCOME TAX PU	JRPOSES
AS	SESSED VALUE	6				1	
REAL		204,700					
TOTAL TAXABLE		204,700					
GRAND LIST VALU		2,047.00					
TAX RATE NAME	MUNICIPAL TAXE TAX RATE x (TAXES	TAX RATE NAM		EDUCATION TAXES AX RATE x GRAND	LIST = TAXES
VILL TAX	0.1805	x2,047.00=	369.4	3			
				See 7	everse side fo	or education	
					te calculation		
				Payments	1		
				1 08/15/2		ION STATE PAYM	INT
				2 /	· /	TAX SUM	
				3	· /	Municipal + 1	
	TOTAL MUNICI	PAL TAX	369.48	-		TOTAL TAX	369.48
MUN	ICIPAL STATE	PAYMENT		4 /	· /	STATE PAYMENT	
М	UNICIPAL NET					L NET TAX DUE	J
	DETACH	THE STUB BE	LOW AND R	STURN WITH Y	OUR PAYMEN	Г	

PAT	YMENT DUE	TAX YEAR						
08/15/	2023	2023						
OWNER NAME								
DEROSIA CHRI	DEROSIA CHRISTOPHER							
PARCEL ID	PARCEL ID							
200-165-								
AMOUNT								
DUE								
AMOUNT								
PAID								

MAIL TO:

VILLAGE OF JOHNSON PO BOX 603

JOHNSON VT 05656

802-635-2611

TAX BILL

500-240. 09/20/2023 2023	PARCEL ID	BILL DATE	TAX YEAR
	500-240.	09/20/2023	2023

Location: 552 RAILROAD ST Description: 0.84 AC & DWL

OWNER DEUSO STEVEN 552 RAILROAD ST JOHNSON VT 05656

HOUSESITE TAX INFORMATION	N
SPAN # 336-104-10419 SCL COD	E:104
TOTAL PARCEL ACRES	0.84
HOUSESITE VALUE 10	69,900
HOUSESITE EDUCATION TAX	
HOUSESITE MUNICIPAL TAX	306.67
HOUSESITE TOTAL TAX	306.67
FOR INCOME TAX PURPOSES	

TOTAL TAX

TOTAL STATE PAYMENT

TOTAL NET TAX DUE

306.67

\bigcap	ASSESSED VAI	LUE			
REAL		169,900			
TOTAL	TAXABLE VALUE	169,900			
GRAND	LIST VALUES	1,699.00			
	MUNICIPAL T	AXES			EDUCATION TAXES
TAX RATE	NAME TAX RATE	x GRAND LIST =	TAXES	TAX RATE NAME	TAX RATE x GRAND LIST = TAXES
VILL TAX	0.1805	x1,699.00=	306.6	See reve	rse side for education calculation information.
				Payments 1 08/15/2023	EDUCATION STATE PAYMENT
				2 / /	TAX SUMMARY Municipal + Education

3

306.67

DETACH THE STUB BELOW AND RETURN WITH YOUR PAYMENT

/ /

VILLAGE OF JOHNSON

TOTAL MUNICIPAL TAX

MUNICIPAL STATE PAYMENT MUNICIPAL NET TAX DUE

PAYMENT DUE	TAX YEAR						
08/15/2023	2023						
OWNER NAME	•						
DEUSO STEVEN	STEVEN						
PARCEL ID							
500-240-							
AMOUNT							
DUE							
AMOUNT							
PAID							

PAYABLE TO: MAIL TO: TAX P		JO	PO BO HNSON)F JO x 603 vr 0565 5-2611		N		
PARCEL ID		·	002-03	5-2011				
PARCEL ID	BILL DATE	-						
520-010.	09/20/2023	3 2023						
Location: 94	& 112 RIVER R	LD W		\int				
Description:	0.32 AC & 2 D	WLS		SP	PAN # 336-1	L04-10556	SCL CODE	:104
				тс	DTAL PARCE	L ACRES		0.32
E	EVEREAUX ANNE EVEREAUX JOHN O BOX 683		G					
J	OHNSON VT 05	656						
					FOR	INCOME TAX	PURPOSES	$ \longrightarrow$
[ASSESSED VALU	E 221,200				1		
TOTAL TAXABL	E VALUE	221,200						
GRAND LIST V	ALUES	2,212.00						
	MUNICIPAL TAX	IS	I			EDUCATION TAX	ES	=
TAX RATE NAME		GRAND LIST =		TAX RATE NAM	IE T	AX RATE x GR	AND LIST =	TAXES
VILL TAX	0.1805	x2,212.00=	399.27	See r		or education n information. ION STATE PA	YMENT	
N	TOTAL MUNICI NUNICIPAL STATE MUNICIPAL NET	PAYMENT	399.27	3 /	TOTAL TOTAL	Municipal TOTAL TA STATE PAYMEN L NET TAX DU	X T	n 399.27

PAYMENT DUE	TAX YEAR
08/15/2023	2023
OWNER NAME	
DEVEREAUX ANNE M & GEORGE G	
PARCEL ID	
520-010-	
AMOUNT	
DUE	
AMOUNT	
PAID	

PAYABLE	TO:	

MAIL TO:

VILLAGE OF JOHNSON PO BOX 603

JOHNSON VT 05656

TAX BILL

802-635-2611

PARCEL ID	BILL DATE	TAX YEAR
200-030.	09/20/2023	2023

Location: 76 VT RTE 100C Description: 0.3 AC & DWL W/3 APTS

OWNER DEWEY PROPERTY MANAGEMENT LLC 582 GOULD HILL JOHNSON VT 05656

SPAN # 336-104-10335 SCL CODE: 104 TOTAL PARCEL ACRES

0.30

FOR INCOME TAX PURPOSES

		ASSESSED V	ALUE									
REAL			193,200									
TOTAL	TAXAI	3LE VALUE	193,200									
GRAND	LIST	VALUES	1,932.00									
TAX RATE	NAME	MUNICIPAL TAX RATE		TAX	KES	TAX	RATE NAME		EDUCAT TAX RATE	ION TAXES X GRANI	D LIST =	TAXES
VILL TAX		0.180	5 x1,932.00=	34	8.73				for educa ion inform			
					-	1 2	Payments 08/15/202 /	3 EDUC2		ATE PAYM TAX SUM	MARY	
		MUNICIPAL ST	NICIPAL TAX ATE PAYMENT NET TAX DUE	348	3.73	3	/			FAL TAX PAYMENT	Educatio	n 348.73

PAYMENT DUE	TAX YEAR						
08/15/2023	2023						
OWNER NAME							
DEWEY PROPERTY MANAGEMENT LLC	DEWEY PROPERTY MANAGEMENT LLC						
PARCEL ID							
200-030-							
AMOUNT							
DUE	DUE						
AMOUNT							
PAID							

PAYABLE TO: MAIL TO: TAX B	LL	JC JC	PO B HNSON	OX 6 VT	03 05656	NSON	1	
			802-6	35-2	611			
PARCEL ID	BILL DATE	TAX YEAR						
615-029.	09/20/2023	2023						
Location: Description: 1	982 SKYLINE M	IH			SPAN		SITE TAX INFORM 04-10806 SC	ATION L CODE:104
49	KSON MELISSA PARK ST INSON VT 056	56			HOUSE		LUE UCATION TAX NICIPAL TAX	6,800
					HOUSE	SITE TO FOR I	tal tax Income tax pure	12.27 POSES
AS	SESSED VALUE							
REAL		6,800						
TOTAL TAXABLE	VALUE —	6,800						
GRAND LIST VAL	UES	68.00						
TAX RATE NAME	MUNICIPAL TAXES TAX RATE x G		TAXE	S TAX H	RATE NAME		DUCATION TAXES X RATE x GRAND L	IST = TAXES
VILL TAX	0.1805	x68.00=	12.	27	See revers	a side for	education	
					tax rate ca		information.	
				1 1	08/15/2023	EDUCATIO	ON STATE PAYMENT	
				2	/ /	P	TAX SUMMA Municipal + Edu	ucation
MUN	TOTAL MUNICIP		12.			TOTAL ST	TOTAL TAX TATE PAYMENT	12.27
	UNICIPAL NET T			DEVINION			NET TAX DUE	

PAYMENT DUE	TAX YEAR
08/15/2023	2023
OWNER NAME	•
DICKSON MELISSA	
PARCEL ID	
615-029-	
AMOUNT	
DUE	
AMOUNT	
PAID	

MAIL TO:

VILLAGE OF JOHNSON PO BOX 603

JOHNSON VT 05656

TAX BILL

802-635-2611

PARCEL ID	BILL DATE	TAX YEAR
135-020.	09/20/2023	2023

Location: 46 CURRIER DR Description: 1992 DW

OWNER DINSMORE SARAH B & MICHAEL 46 CURRIER DR JOHNSON VT 05656

(HOUSESITE TAX INFORMATION	1
SPAN # 336-104-11698 SCL COD	E:104
HOUSESITE VALUE	40,700
HOUSESITE EDUCATION TAX	
HOUSESITE MUNICIPAL TAX	73.46
HOUSESITE TOTAL TAX	73.46
FOR INCOME TAX PURPOSES	

(2	ASSESSED VA	LUE								
RE.	AL			40,700								
					-							
10	TAL	TAXABLE	VALUE	40,700								
GR	AND	LIST VA	LUES	407.00								
\equiv			MUNICIPAL T	AXES				Е	DUCATIO	ON TAXES		
TAX	RATE	NAME	TAX RATE	x GRAND LIST =	TAXI	ES TA	X RATE NAME	TA	X RATE	x GRAN	D LIST =	TAXES
VILL	TAX		0.1805	x407.00=	73	.46						
							Coo morrory	se side for	odugat	ion		
							tax rate c					
								_				
							Payments]				
						1	08/15/2023	EDUCATI	ON STA	TE PAYM	ENT	

	1 08/15/	EDUCATION STATE PAY	MENT
	2	/ / TAX SU	JMMARY
		Municipal +	Education
TOTAL MUNICIPAL TAX 73.46	- 3	TOTAL TAX	73.46
MUNICIPAL STATE PAYMENT	4	TOTAL STATE PAYMENT	ſ
MUNICIPAL NET TAX DUE		TOTAL NET TAX DUE	6
DETACH THE STUB BELOW AND RE	STURN WITH	YOUR PAYMENT	

PAYMENT DUE	TAX YEAR	
08/15/2023	2023	
OWNER NAME	-	
DINSMORE SARAH B & MICHAEL		
PARCEL ID		
135-020-		
AMOUNT		
DUE		
AMOUNT		
PAID		

MAIL TO:

PARCEL ID

100-170.

OWNER

VILLAGE OF JOHNSON PO BOX 603

JOHNSON VT 05656

TAX BILL

Location: MAP SLIDE 123 Description: 0.16 AC & DWL

				802-635-2611
BILL I	DATE	TAX	YEAR	

09/20/2023 2023

DODGE STEVEN C PO BOX 293

JOHNSON VT 05656

HOUSESITE TAX INFORMATION	I
SPAN # 336-104-11082 SCL COD	E:104
TOTAL PARCEL ACRES	0.16
HOUSESITE VALUE 16	57 , 900
HOUSESITE EDUCATION TAX	
HOUSESITE MUNICIPAL TAX	303.06
HOUSESITE TOTAL TAX	303.06
FOR INCOME TAX PURPOSES	

ASSESSED V	ALUE					
REAL	167,900					
TOTAL TAXABLE VALUE	167,900					
GRAND LIST VALUES	1,679.00					
MUNICIPAL	TAXES			EDUCATIO	N TAXES	
TAX RATE NAME TAX RATE	X GRAND LIST =	TAXES	TAX RATE NAME	TAX RATE	x GRAND LIST =	TAXES

VILL TAX	0.1805	x1,679.00=	303.06			
						se side for education alculation information.
]	Payments	EDUCATION STATE PAYMENT
				T	08/15/2023	EDUCATION STATE FRIMENT
				2	/ /	TAX SUMMARY
				2		Municipal + Education
	TOTAL MUNICIP	AL TAX	303.06	2	/ /	TOTAL TAX 303.06
	MUNICIPAL STATE P	AYMENT		4	/ /	TOTAL STATE PAYMENT
	MUNICIPAL NET T	AX DUE				TOTAL NET TAX DUE
	DETACH	THE STUB BE	LOW AND RE	TURN	WITH YOUR	PAYMENT

PAYMENT DUE	TAX YEAR
08/15/2023	2023
OWNER NAME	•
DODGE STEVEN C	
PARCEL ID	
100-170-	
AMOUNT	
DUE	
AMOUNT	
PAID	

MAIL TO:

VILLAGE OF JOHNSON PO BOX 603

JOHNSON VT 05656

TAX BILL

802-635-2611


PARCEL	ID	BILL	DATE	TAX	YEAR
500-250.		09/20/	2023	2023	
Location:	582 RA	ILROAD	ST		

Description: 0.84 AC & DWL

OWNER DOLAN DEDRA A 582 RAILROAD ST JOHNSON VT 05656

HOUSESITE TAX INFORMATION	N
SPAN # 336-104-10310 SCL COD	E:104
TOTAL PARCEL ACRES	0.84
HOUSESITE VALUE 2	41,400
HOUSESITE EDUCATION TAX	
HOUSESITE MUNICIPAL TAX	435.73
HOUSESITE TOTAL TAX	435.73
FOR INCOME TAX PURPOSES	

(ASSESSEI	O VAI	LUE												
REAL				4	241,4	00										
TOTAL	TAXAE	BLE VALUE		2	241,4	00										
GRAND	LIST	VALUES		2,	,414.	00										
		MUNICIE	PAL TZ	XES							Е	DUCATIO	N TAXES			
TAX RATE	NAME	TAX R	ATE	x GRANE) LIST	=	TAXES	TAX	RATE	NAME	TA	K RATE	x GRAN	D LIST =	5	TAXES
VILL TAX		0.	1805	x2,	414.00	=	435.73	3								
											erse side for calculation					
												51				
									Dermi							



PAYMENT DUE	TAX YEAR	
08/15/2023	2023	
OWNER NAME		
DOLAN DEDRA A		
PARCEL ID		
500-250-		
AMOUNT		
DUE		
AMOUNT		
PAID		

MAIL TO:

VILLAGE OF JOHNSON PO BOX 603

JOHNSON VT 05656

802-635-2611

TAX BILL

PARCEL ID	BILL DATE	TAX YEAR
500-265.	09/20/2023	2023

Location: 629 RAILROAD ST Description: 0.59 AC & DWL

OWNER DOLAN EDWARD & VALERIE - LIFE ESTATE 629 RAILROAD ST JOHNSON VT 05656

HOUSESITE TAX INFORMATION	N
SPAN # 336-104-10311 SCL COD	DE:104
TOTAL PARCEL ACRES	0.59
HOUSESITE VALUE 1	14,000
HOUSESITE EDUCATION TAX	
HOUSESITE MUNICIPAL TAX	205.77
HOUSESITE TOTAL TAX	205.77
FOR INCOME TAX PURPOSES	

	ASSESSED VA	LUE								
REAL		114,000								
TOTAL	TAXABLE VALUE	114,000								
GRAND	LIST VALUES	1,140.00								
	MUNICIPAL 1					E	DUCATIC	N TAXES		
TAX RATE	NAME TAX RATE	x GRAND LIST =	TAXE	S TAX RAT	'E NAME	TAX	RATE	x GRAND	D LIST =	TAXES
VILL TAX	0.1805	x1,140.00=	205			se side for alculation				
					ments 8/15/2023	EDUCATIO	N STA	TE PAYMI	ENT	
				2	/ /		lunici		MARY Educatio	
	TOTAL MUN MUNICIPAL STA	ICIPAL TAX TE PAYMENT	205.			TOTAL SI	-	AL TAX AYMENT		205.77
	MUNICIPAL N	ET TAX DUE			/ /	TOTAL	NET T	AX DUE		

DETACH THE STUB BELOW AND RETURN WITH YOUR PAYMENT

PAYMENT	DUE	TAX YEAR							
08/15/2023		2023							
OWNER NAME									
DOLAN EDWARD & VA	DOLAN EDWARD & VALERIE - LIFE ESTATE								
PARCEL ID									
500-265-									
AMOUNT									
DUE									
AMOUNT									
PAID									

		JO	HNSON	\mathbf{VT}	05656				
TAX I	BILL		802-63	5-2	611				
PARCEL ID	BILL DATE	TAX YEAR							
585-050.	09/20/2023	2023							
Location: 92	UPPER FRENCH H	ILL RD							
Description:	2 AC & DWL25	AC VILLAGE				# 336-104- . PARCEL A			104 .00
D	OMINA PENNY L OMINA SR DONALI								
	93 OBER HILL RI	0							
E	DEN VT 05652					EOD INC		PURPOSES	
	ASSESSED VALUE					FOR INC	JOME IAA	PORPOSES	$ \longrightarrow$
REAL	ASSESSED VALUE	6,900							,
REAL		6,900							
TOTAL TAXABLE	E VALUE	6,900							
GRAND LIST VA	ALUES	69.00							
	MUNICIPAL TAXES		I			EDUC	CATION TAX	ES	\equiv
TAX RATE NAME	TAX RATE x G		TAXES	T	RATE NAME	TAX R	ATE x GR	AND LIST =	TAXES
VILL TAX	0.1805	x69.00=	12.45	5					
						se side for ed alculation inf			
					Payments	7			
				1	08/15/2023	EDUCATION	STATE PA	YMENT	
				2	/ /		TAX S	UMMARY	
						Mur		+ Education	
	TOTAL MUNICIP	ΑΤ. ΤΑΧ	12.45	3	/ /		TOTAL TA		12.45
м	UNICIPAL STATE P			4		TOTAL STAT	re paymen	т	
	MUNICIPAL NET T	AX DUE			/ /	TOTAL NE	ET TAX DU	E	J
	DETACH	THE STUB BEI	OW AND RI	TURN	WITH YOUR	PAYMENT			

VILLAGE OF JOHNSON PO BOX 603

PAYABLE TO: MAIL TO:

PAYMENT DUE	TAX YEAR							
08/15/2023	2023							
OWNER NAME	ER NAME							
DOMINA PENNY L	INA PENNY L							
PARCEL ID								
585-050-								
AMOUNT	T							
DUE								
AMOUNT								
PAID								

PAYABLE TO: MAIL TO: TAX BILL	JC	AGE PO BO DHNSON 802-62	OX 6 VT	03 05656	NSON	
PARCEL ID BILI	DATE TAX YEAR	002-0.	55-2			
	DATE TAX YEAR 0/2023 2023)				
Location: 325 LOWER M Description: 0.56AC,					# 336-104-10553 PARCEL ACRES	SCL CODE:104 0.56
OWNER DRAPER DA DRAPER JA 50 REEN D HYDE PARK	NE A					
					FOR INCOME TAX	PURPOSES
ASSESSED	208,700				1	
TOTAL TAXABLE VALUE	208,700					
GRAND LIST VALUES	2,087.00					
	AL TAXES ATE x GRAND LIST =	TAXES	TAX R	ATE NAME	EDUCATION TAX TAX RATE x G	
VILL TAX 0.1	1805 x2,087.00=	376.7				AYMENT SUMMARY + Education
MUNICIPAL	MUNICIPAL TAX STATE PAYMENT L NET TAX DUE	376.7	3 4	/ /	TOTAL TA TOTAL STATE PAYMEN TOTAL NET TAX DU	X 376.70 NT
	DETACH THE STUB BE	LOW AND F	RETURN	WITH YOUR		

PAYMENT DUE	TAX YEAR							
08/15/2023	2023							
OWNER NAME	INER NAME							
DRAPER DARRELL G								
PARCEL ID								
600-145-								
AMOUNT	VT							
DUE								
AMOUNT								
PAID								

PAYABLE TO MAIL TO TAX	0:	17.	JC JC	PO B DHNSON	OX VT	603 056	556	NSON	1		
				802-6	35-	2611					
PARCEL I	D	BILL DATE	TAX YEAR								
619-045.	C	09/20/2023	2023								
Location: 4 Description			MH				SPAN		SITE TAX I 04-10322	NFORMATION SCL CODI	
OWNER	MCADO 45 CE	R LORI O MARK NTER ST ON VT 056	56				HOUSE HOUSE	SITE MU SITE TO	LUE UCATION TA NICIPAL TA TAL TAX INCOME TAX	AX AX	23,600 42.60 42.60
	ASSE	SSED VALUE									
REAL			23,600								
TOTAL TAXA			23,600								
GRAND LIST			236.00								
TAX RATE NAME		NICIPAL TAXES TAX RATE x G		TAXE	5 TAX	RATE	NAME		DUCATION TAX X RATE x GR		TAXES
VILL TAX		0.1805	x236.00=	42.	1	tax Paymen	rate ca nts 5/2023 / /	alculation		NYMENT SUMMARY + Educatio	on
	т	OTAL MUNICIP	AL TAX	42.0	3 50		/ /		TOTAL TA		42.60
		IPAL STATE P ICI <u>PAL NET T</u>			4		/ /		TATE PAYMEN <u>N</u> ET TAX DU		
		DETACH	THE STUB BE	LOW AND	RETUR	N WITH	I YOUR	PAYMENT			

PAYMENT DUE	TAX YEAR							
08/15/2023	2023							
OWNER NAME	ER NAME							
DRAPER LORI	APER LORI							
PARCEL ID								
619-045-								
AMOUNT	r l							
DUE								
AMOUNT								
PAID								

PAYABLE MAIL TAX		LL	VILL.	AGE PO B DHNSON 802-6	OX 6 VT	503 056!		NSON
PARCEL	ID	BILL DATE	TAX YEAR)				
405-135.		09/20/2023	2023					
Location: Descripti		AY HILL 7 AC & 3 AF	PT BLDG					# 336-104-11457 SCL CODE: 104 L PARCEL ACRES 0.57
OWNER	BEUCH 1284	E, LAWRENCE KENDORF, GW SOUTH ALBA SBURY VT	ENDOLYN NY ROAD					FOR INCOME TAX PURPOSES
	ASSI	ESSED VALUE					-	
REAL			163,000					
TOTAL TAX	ABLE VA	LUE —	163,000					
GRAND LIS	T VALUE	S	1,630.00					
TAX RATE NAM		JNICIPAL TAXES TAX RATE x G		TAXE	5 TAX	RATE NZ	AME	EDUCATION TAXES TAX RATE x GRAND LIST = TAXES
VILL TAX		0.1805	x1,630.00=	294.				
								se side for education calculation information.
					1	08/15,		EDUCATION STATE PAYMENT
					2		/ /	TAX SUMMARY Municipal + Education
		OTAL MUNICIE		294.3	22		/ /	TOTAL TAX 294.22 TOTAL STATE PAYMENT
		IPAL STATE P ICIPAL NET I			4		/ /	TOTAL NET TAX DUE
			THE STUB BE	LOW AND	RETURN	WITH	YOUR	

PAYMENT DUE	TAX YEAR							
08/15/2023	2023							
OWNER NAME	OWNER NAME							
DUANE, LAWRENCE								
PARCEL ID								
405-135-								
AMOUNT	AMOUNT							
DUE								
AMOUNT								
PAID								

PAYABLE TO:

MAIL TO:

VILLAGE OF JOHNSON PO BOX 603

JOHNSON VT 05656

802-635-2611

TAX BILL

PARCEL ID	BILL DATE	TAX YEAR
600-214.	09/20/2023	2023

Location: 4 VT RTE 15 W Description: 1.24 AC & DWL

OWNER DUFFY ARNOLD & CHARLENE 4 VT RTE 15 W JOHNSON VT 05656

HOUSESITE TAX INFORMATION	N
SPAN # 336-104-10331 SCL COD	E:104
TOTAL PARCEL ACRES	1.24
HOUSESITE VALUE 1	12,600
HOUSESITE EDUCATION TAX	
HOUSESITE MUNICIPAL TAX	203.24
HOUSESITE TOTAL TAX	203.24
FOR INCOME TAX PURPOSES	

Municipal + Education

230.32

TOTAL TAX

TOTAL STATE PAYMENT

TOTAL NET TAX DUE

		ASSESSED VA	LUE								
REAL			127,600								
TOTAL	TAXAI	BLE VALUE	127,600								
GRAND	LIST	VALUES	1,276.00								
		MUNICIPAL T	TAXES					EDU	CATIO	N TAXES	
TAX RATE	NAME	TAX RATE	x GRAND LIST =	TA	XES	TAX RA	TE NAME	TAX H	RATE	x GRAND LIST =	TAXES
VILL TAX		0.1805	x1,276.00=	23	30.32	2					
							See rever	se side for e	ducati	on	
								alculation in			
						Pa	yments	T			
						1	08/15/2023	EDUCATION	STAT	'E PAYMENT	
						2	/ /		T	AX SUMMARY	

3

230.32

DETACH THE STUB BELOW AND RETURN WITH YOUR PAYMENT

VILLAGE OF JOHNSON

TOTAL MUNICIPAL TAX

MUNICIPAL STATE PAYMENT MUNICIPAL NET TAX DUE

	PAYMENT DUE	TAX YEAR						
	08/15/2023	2023						
OWNER N	OWNER NAME							
DUFFY A	DUFFY ARNOLD & CHARLENE							
PARCEL	PARCEL ID							
600-214	1-							
AMOUNT	UNT							
DUE								
AMOUNT								
PAID								

PAYABLE TO: MAIL TO:		VILL.	PO BO	OF J 0X 603 VT 056		ISON			
TAX B	ILL		802-63	35-2611					
PARCEL ID	BILL DATE	TAX YEAR)						
200-110.	09/20/2023	2023							
Location: 184	VT RTE 100C			(HOUSESITI	E TAX INFOR	MATION	
Description: (.68 AC & DWL			1	SPAN	# 336-104-	11211 SC	CL CODE:	104
				1	TOTAL	PARCEL AC	CRES	C	.68
	DRED ERIKA 4 VT RTE 1000	2				SITE VALUE SITE EDUCA		117,	000
JO	HNSON VT 056	556			HOUSE	SITE MUNIC	CIPAL TAX	21	1.19
					HOUSE	SITE TOTAI			1.19
						FOR INC	OME TAX PUR	POSES	
A A	SSESSED VALU	3							
REAL		117,000							
TOTAL TAXABLE	VALUE -	117,000	-						
GRAND LIST VAI	JUES	1,170.00]
	MUNICIPAL TAXE	S	1			EDUC	ATION TAXES		\equiv
TAX RATE NAME	TAX RATE x	GRAND LIST =	TAXES	TAX RATE N	IAME	TAX RA	ATE x GRAND	LIST =	TAXES
VILL TAX	0.1805	x1,170.00=	211.1	9					
				tax	rate ca	e side for edu alculation info			
				Paymen 1 08/15	5/2023	EDUCATION	STATE PAYMEN	T	
				2	/ /		TAX SUMMA	ARY	

211.19

Municipal + Education 3 TOTAL TAX 211.19 TOTAL MUNICIPAL TAX TOTAL STATE PAYMENT MUNICIPAL STATE PAYMENT 4 TOTAL NET TAX DUE MUNICIPAL NET TAX DUE

DETACH THE STUB BELOW AND RETURN WITH YOUR PAYMENT

PAYMENT DUE	TAX YEAR								
08/15/2023	2023								
OWNER NAME	OWNER NAME								
ELDRED ERIKA									
PARCEL ID									
200-110-									
AMOUNT	AMOUNT								
DUE	UE								
AMOUNT	NT								
PAID									

PAYABLE TO: MAIL TO:			PO BC	OF JOH 0X 603 VT 05656	NSON	
TAX B	ILL			5-2611		
PARCEL ID	BILL DATE	TAX YEAR				
615-055.	09/20/2023	2023				
Location: 91 P Description: 1		VENTURE MH		SPAN	HOUSESITE TAX INFORM # 336-104-10344 SCL	ATION CODE:104
PO	DRED NANCY L BOX 523 HNSON VT 056	56		HOUS HOUS	ESITE VALUE ESITE EDUCATION TAX ESITE MUNICIPAL TAX	5,700 10.29
				HOUS	FOR INCOME TAX PURP	10.29 DSES
A	SSESSED VALUE					
TOTAL TAXABLE	VALUE —	5,700				
GRAND LIST VAL	UES	57.00				
TAX RATE NAME	MUNICIPAL TAXES TAX RATE x G		TAXES	TAX RATE NAME	EDUCATION TAXES TAX RATE x GRAND LI	ST = TAXES
VILL TAX	0.1805	x57.00=	10.29	See reve	rse side for education calculation information. EDUCATION STATE PAYMENT TAX SUMMAR Municipal + Edu	
	TOTAL MUNICIE NICIPAL STATE E MUNICIPAL NET I	PAYMENT 'AX DUE	10.29	3 / / 4 / / STURN WITH YOUR	TOTAL TAX TOTAL STATE PAYMENT TOTAL NET TAX DUE	10.29

PAYMENT DUE	TAX YEAR						
08/15/2023	2023						
OWNER NAME	•						
ELDRED NANCY L	ELDRED NANCY L						
PARCEL ID							
615-055-							
AMOUNT	AMOUNT						
DUE	8						
AMOUNT	T						
PAID							

PAYABLE MAIL			JC VILL	AGE PO BO DHNSON	OX	603		ISON	
				802-6	35-	2611			
PARCEL	ID	BILL DATE	TAX YEAR)					
102-010.		09/20/2023	2023)					
Location: Descripti		CUIN DR CUIN DR C2 AC & 3 AP	T BLDG					# 336-104-10355 S PARCEL ACRES	CL CODE: 104 0.22
OWNER	ENGE 930	L STEPHEN J L JEANNE M CLAY HILL SON VT 056	56					FOR INCOME TAX PU	RPOSES
	ASS	ESSED VALUE							
REAL			189,800						
TOTAL TAX	ABLE VA	ALUE —	189,800	-					
GRAND LIS	T VALUE	S	1,898.00						
TAX RATE NAM		UNICIPAL TAXES TAX RATE x G		TAXES	5 TAX	RATE N	JAME	EDUCATION TAXES TAX RATE x GRAND	LIST = TAXES
VILL TAX		0.1805	x1,898.00=	342.	_				
						tax	rate ca	e side for education lculation information.	
					1	Paymen 08/15	5/2023	EDUCATION STATE PAYME	NT
					2		/ /	TAX SUMM Municipal + E TOTAL TAX	
	MUNIC	FOTAL MUNICIF CIPAL STATE F NICIPAL NET T	PAYMENT	342.5	4		/ /	TOTAL STATE PAYMENT TOTAL NET TAX DUE	
		DETACH	THE STUB BE	LOW AND I	RETUR	N WITH	YOUR	PAYMENT	

PAYMENT DUE	TAX YEAR							
08/15/2023	2023							
OWNER NAME	OWNER NAME							
ENGEL STEPHEN J								
PARCEL ID								
102-010-								
AMOUNT								
DUE	DUE							
AMOUNT	UNT							
PAID								

PAYABLE TO: MAIL TO: TAX BI		VILLA JOI	DO BO)X 6	03	INSON	
IAX DI	.1.1.1.1	1	802-63	5-2	611		
PARCEL ID	BILL DATE	TAX YEAR					
600-224.	09/20/2023	3 2023					
Location: 36 VT	RTE 15 W					HOUSESITE TAX INFORMATION	
Description: DW	L, .46 AC (.42AC VILLAG	E)		SPAN	N # 336-104-10137 SCL CODE: 10	04
					TOTZ	AL PARCEL ACRES 0.	46
	IAN WILLIAM						
	VT ROUTE 15					SESITE EDUCATION TAX	
JOH	NSON VT 05	050				SESITE MUNICIPAL TAX SESITE TOTAL TAX	
					1001	FOR INCOME TAX PURPOSES	
AS	SESSED VALU	E					$ \longrightarrow$
REAL		168,230					
TOTAL TAXABLE V	ALUE -	168,230					
GRAND LIST VALU	ES	1,682.30					
	MUNICIPAL TAX					EDUCATION TAXES	
TAX RATE NAME	0.1805	GRAND LIST = x1,682.30=	TAXES 303.66	-	RATE NAME	TAX RATE x GRAND LIST =	TAXES
						rerse side for education e calculation information.	
					Payments		
				1	08/15/2023	EDUCATION STATE PAYMENT	
				2	/ /	/ TAX SUMMARY Municipal + Education	
				3	/ /		303.66
MITINT	TOTAL MUNICI		303.66	4		TOTAL STATE PAYMENT	
	NICIPAL NET			ľ	/ /	TOTAL NET TAX DUE	
	DETAC	H THE STUB BEL	OW AND RI	TURN	WITH YOU	UR PAYMENT	

PAYMENT DUE	TAX YEAR				
08/15/2023	2023				
OWNER NAME					
FABIAN WILLIAM B					
PARCEL ID					
600-224-					
AMOUNT					
DUE					
AMOUNT					
PAID					

PAYABLE TO:	VILLAGE OF JOHNSON
MAIL TO:	PO BOX 603

JOHNSON VT 05656

TAX BILL

802-635-2611

PARCEL ID	BILL DATE	TAX YEA	R
100-050.	09/20/2023	2023	

Location: 44 LOWER MAIN E Description: 0.8 AC & STORE

OWNER FAP PROPERTIES XVI INC PO BOX 2246 STAUNTON VA 24402-2246 SPAN # 336-104-10362 SCL CODE: 104 TOTAL PARCEL ACRES

0.80

FOR INCOME TAX PURPOSES

(ASSES	SED VA	LUE								
REAL			163,900								
TOTAL	TAXABLE VAL	JE	163,900								
GRAND 1	LIST VALUES		1,639.00								
=	MUN	ICIPAL T	AXES					DUCATI	ON TAXES		
TAX RATE	NAME TA	X RATE	x GRAND LIST =	TAXES	TAX	RATE NAME	TZ	X RATE	x GRAND	LIST =	TAXES
VILL TAX		0.1805	x1,639.00=	295.8		See rever: tax rate c Payments 08/15/2023]	informa	ntion. NTE PAYME		
					3			Munic		ducation	
	TO	TAL MUN	ICIPAL TAX	295.8		, ,		TOT	AL TAX		295.84
	MUNICI	PAL STA	TE PAYMENT		4		TOTAL S	TATE P	AYMENT		
	MUNIC	IPAL N	ET TAX DUE			, ,	TOTAL	NET I	AX DUE		
		DET	ACH THE STUB BE	LOW AND R	ETURI	WITH YOUR	PAYMENT				

PAYMENT DUE	TAX YEAR					
08/15/2023	2023					
OWNER NAME	OWNER NAME					
FAP PROPERTIES XVI INC						
PARCEL ID	ARCEL ID					
100-050-						
AMOUNT						
DUE						
AMOUNT	r					
PAID						

PAYABLE TO: MAIL TO: TAX BILL	VILLA JO	AGE PO BC HNSON	X 603		NSON		
IAV DITT		802-63	5-261	1			
PARCEL ID BILL DATE	TAX YEAR						
134-080. 09/20/2023	2023						
Location: 136 KATY WIN E Description: 2001 CITATION	DW			SPAN	# 336-104-113	92 SCL CODE:	104
OWNER FARRAND TODD M 205 CENTER RD MORRISVILLE VT	05661						
					FOR INCOME	TAX PURPOSES	
ASSESSED VALUE							
REAL	81,000						
TOTAL TAXABLE VALUE	81,000						
GRAND LIST VALUES	810.00						
MUNICIPAL TAXES		TAXES	TAX RATE	NAME	EDUCATIC	N TAXES x GRAND LIST =	TAXES
VILL TAX 0.1805	x810.00=	146.21	s	ee revers	se side for educat:	ion	
			Payme 1 08/ 2 2	ents 15/2023 / /		'AX SUMMARY	
TOTAL MUNICIP MUNICIPAL STATE 1 MUNICIPAL NET 1 DEWACH	PAYMENT	146.21 LOW AND RI	4	/ / / /	TOTA TOTAL STATE PA TOTAL NET TA		146.21

PAYMENT DUE	TAX YEAR				
08/15/2023	2023				
OWNER NAME	÷				
FARRAND TODD M					
PARCEL ID					
134-080-					
AMOUNT					
DUE					
AMOUNT					
PAID					

PAYABLE TO: MAIL TO: TAX B	LL	JC	AGE (PO BO PHNSON 802-63	X 6 VT	503 056		NSON	
PARCEL ID	BILL DATE	TAX YEAR						
133-015.	09/20/2023	2023						
Location: 49 K	ATY WIN W				(HOUSESITE TAX INFORMATION	ON
Description: 1	979 MH				5	SPAN	# 336-104-11272 SCL CC	DE:104
49	ZGERALD RAYGH KATY WIN WEST	2			F	HOUSE	SITE VALUE SITE EDUCATION TAX	8,300
JOE	INSON VT 0565	56					SITE MUNICIPAL TAX	14.98
					ľ	HOUSE	FOR INCOME TAX PURPOSE	14.98
AS	SESSED VALUE							
REAL TOTAL TAXABLE	VALUE —	8,300						
GRAND LIST VAL	UES	83.00						
TAX RATE NAME	MUNICIPAL TAXES TAX RATE x G	RAND LIST =	TAXES	TAX	RATE N	AME	EDUCATION TAXES TAX RATE x GRAND LIST =	TAXES
VILL TAX	0.1805	x83.00=	14.98	<u> </u>				
							se side for education alculation information.	
				1	Payment 08/15		EDUCATION STATE PAYMENT	
				2		/ /	TAX SUMMARY Municipal + Educat TOTAL TAX	ion 14.98
3073	TOTAL MUNICIP		14.98				TOTAL STATE PAYMENT	14.90
	NICIPAL STATE P NUNICIPAL NET T.			4		/ /	TOTAL NET TAX DUE	
		THE STUB BE	LOW AND RE	TURN	WITH	YOUR	PAYMENT	

PAYMENT DUE	TAX YEAR				
08/15/2023	2023				
OWNER NAME	•				
FITZGERALD RAYGHEN M					
PARCEL ID					
133-015-					
AMOUNT					
DUE					
AMOUNT					
PAID					

PARCEL ID BILL DATH 604-250. 09/20/202 Location: 896 GOULD HILL Description: 1.58 AC & DWI OWNER FLOOD CAROL AN 896 GOULD HILL JOHNSON VT 05 ASSESSED VALU REAL TOTAL TAXABLE VALUE GRAND LIST VALUES	E TAX YEAR 3 2023 L39 AC VILLAG	02-635 3E	SPAN	# 336-104-10111 SCL CODE:104 L PARCEL ACRES 1.58
604-250. Location: 896 GOULD HILL Description: 1.58 AC & DWI OWNER FLOOD CAROL AN 896 GOULD HILL JOHNSON VT 05 ASSESSED VALU REAL TOTAL TAXABLE VALUE GRAND LIST VALUES	3 2023 L39 AC VILLAG	ΞE		
Description: 1.58 AC & DWI OWNER FLOOD CAROL AN 896 GOULD HILL JOHNSON VT 05 ASSESSED VALU REAL TOTAL TAXABLE VALUE GRAND LIST VALUES	IN 5656	ĴE		
ASSESSED VALU REAL TOTAL TAXABLE VALUE GRAND LIST VALUES				
REAL TOTAL TAXABLE VALUE GRAND LIST VALUES	JE			
REAL TOTAL TAXABLE VALUE GRAND LIST VALUES	JE		(FOR INCOME TAX PURPOSES
TOTAL TAXABLE VALUE GRAND LIST VALUES	-			
GRAND LIST VALUES	11,300			
	11,300			
MUNICIPAL TAX	113.00			
		•		EDUCATION TAXES
TAX RATE NAME TAX RATE x VILL TAX 0.1805	x113.00=	TAXES T	AX RATE NAME	TAX RATE x GRAND LIST = TA
		1		EDUCATION STATE PAYMENT
TOTAL MUNIC MUNICIPAL STATE MUNICIPAL NET	PAYMENT	20.40 4	/ / / /	Municipal + Education TOTAL TAX 2 TOTAL STATE PAYMENT 2 TOTAL NET TAX DUE 2

PAYMENT DUE	TAX YEAR				
08/15/2023	2023				
OWNER NAME					
FLOOD CAROL ANN					
PARCEL ID					
604-250-					
AMOUNT					
DUE					
AMOUNT					
PAID					

PAYABLE TO:

MAIL TO:

VILLAGE OF JOHNSON PO BOX 603

JOHNSON VT 05656

TAX BILL

802-635-2611

PARCEL ID	BILL DATE	TAX	YEAR
105-010.	09/20/2023	2023	

Location: 24 ST JOHNS ST Description: 0.32 AC & 5 APT BLDG

OWNER FOOTE DONALD C & LINDSAY A PO BOX 1099 JERICHO CTR VT 05465

SPAN # 336-104-11126 SCL CODE: 104 TOTAL PARCEL ACRES

0.32

FOR INCOME TAX PURPOSES

	ASSESSED VA	LUE								
REAL		282,500								
TOTAL T	AXABLE VALUE	282,500								
GRAND L	IST VALUES	2,825.00								
TAX RATE N	MUNICIPAL T NAME TAX RATE	AXES x GRAND LIST =	TAXE	ES TAX RA	TE NAME		UCATIO	N TAXES x GRAND	LIST =	TAXES
VILL TAX	0.1805	x2,825.00=	509	.91		se side for alculation :				
					/ments 08/15/2023 / /	EDUCATIC		'E PAYME AX SUMM		
	TOTAL MUNI MUNICIPAL STA MUNICIPAL N		509.	.91 4	/ /	TOTAL SI TOTAL	TOTA ATE PA	L TAX YMENT	ducation	509.91

PAYMENT DUE	TAX YEAR						
08/15/2023	2023						
OWNER NAME							
FOOTE DONALD C & LINDSAY A							
PARCEL ID							
105-010-							
AMOUNT							
DUE							
AMOUNT							
PAID							

			PO BO PO BO	DX 60)3	NSON
TAX B	ILL		802-63	35-26	511	
PARCEL ID	BILL DATE	TAX YEAR	002 00			
604-030.	09/20/2023					
Location: 124 Description: 4		IILL				# 336-104-10395 SCL CODE: 104 L PARCEL ACRES 46.20
FR 48	ENCH MICHAEL ENCH PATSY S 1 GOULD HILL HNSON VT 056					
						FOR INCOME TAX PURPOSES
	SSESSED VALUE					
REAL EXEMPTION		262,700				
VETERANS	-	40,000				-
TOTAL TAXABLE	VALUE	222,700				
GRAND LIST VAI	LUES	2,227.00				
TAX RATE NAME	MUNICIPAL TAXE TAX RATE x (RAND LIST =	TAXES		TE NAME	EDUCATION TAXES TAX RATE x GRAND LIST = TAXE
VILL TAX	0.1805	x2,227.00=	401.9	7		rse side for education calculation information.
					yments	EDUCATION STATE PAYMENT
				1	08/15/2023	EDUCATION STATE FAIMENT
				2	/ /	Municipal + Education
MU	TOTAL MUNICI		401.9	7 7 4		TOTAL TAX 401.9 TOTAL STATE PAYMENT
	MUNICIPAL NET				/ /	TOTAL NET TAX DUE

PAYMENT DUE	TAX YEAR							
08/15/2023	2023							
OWNER NAME								
FRENCH MICHAEL A	FRENCH MICHAEL A							
PARCEL ID								
604-030-								
AMOUNT								
DUE								
AMOUNT								
PAID								

PAYABLE T MAIL T TAX	0:		VILLZ JC	AGE PO B DHNSON	OX 6	503		N		
	ртт			802-6	35-2	2611				
PARCEL I	D	BILL DATE	TAX YEAR							
604-040.		09/20/2023	2023							
Location: Descriptio			МН			SPZ	N #336-1	.04-10397	SCL CODE:	104
OWNER	481 G	CH MICHAEL COULD HILL CON VT 056	A & PATSY 5	3						
							FOR	INCOME TAX	X PURPOSES	
	ASSE	ESSED VALUE	2							
REAL			3,600							
TOTAL TAXA	BLE VA	LUE –	3,600							
GRAND LIST	VALUE	S	36.00							
		NICIPAL TAXE		•				EDUCATION TA		\equiv
TAX RATE NAME		TAX RATE x (GRAND LIST = x36.00=	6 .	S TAX :	RATE NAME	: <u> </u>	AX RATE x G	RAND LIST =	TAXES
							verse side fo e calculation	or education n information.		
					1	08/15/20		ION STATE P		
					2	/			SUMMARY + Education AX	6.50
	MUNIC	OTAL MUNICI IPAL STATE ICIPAL NET '	PAYMENT	б.	50 4	/	/	STATE PAYME L NET TAX D	NT	
			THE STUB BE	LOW AND	RETURN	WITH YC				

PAYMENT DUE	TAX YEAR							
08/15/2023	2023							
OWNER NAME								
FRENCH MICHAEL A & PATSY S								
PARCEL ID								
604-040-								
AMOUNT								
DUE								
AMOUNT								
PAID								

PAYABLE TO:

MAIL TO:

VILLAGE OF JOHNSON PO BOX 603

JOHNSON VT 05656

802-635-2611

TAX BILL


PARCEL ID	BILL DATE	TAX YEAR
604-105.	09/20/2023	2023

Location: 481 & 392 GOULD HILL Description: 13.1 AC & DWL (12.98 IN VIL)

OWNER FRENCH MICHAEL A & PATSY S 481 GOULD HILL JOHNSON VT 05656

HOUSESITE TAX INFORMAT	ION						
SPAN # 336-104-10398 SCL (CODE:104						
TOTAL PARCEL ACRES 13.10							
HOUSESITE EDUCATION TAX							
HOUSESITE MUNICIPAL TAX							
HOUSESITE TOTAL TAX							
FOR INCOME TAX PURPOS	ES						

AS	SSESSED VA	LUE								
		291,050								
TAXABLE	VALUE	291,050								
LIST VAL	UES	2,910.50								
	MUNICIPAL T	AXES				E	DUCATIC	N TAXES		
NAME	TAX RATE	x GRAND LIST =	TAXI	S TAX	RATE NAME	TA	X RATE	x GRAND	LIST =	TAXES
	0.1805	x2,910.50=	525	.35						
					See reve	erse side for	educat	lon		
					tax rate	calculation	informat	tion.		
	TAXABLE LIST VAL	TAXABLE VALUE LIST VALUES MUNICIPAL T. NAME TAX RATE	LIST VALUES 2,910.50 MUNICIPAL TAXES NAME TAX RATE x GRAND LIST =	291,050 TAXABLE VALUE 291,050 LIST VALUES 2,910.50 MUNICIPAL TAXES NAME TAX RATE x GRAND LIST = TAXE	291,050 TAXABLE VALUE 291,050 LIST VALUES 2,910.50 MUNICIPAL TAXES NAME TAX RATE x GRAND LIST = TAXES TAX	291,050 TAXABLE VALUE 291,050 LIST VALUES 2,910.50 MUNICIPAL TAXES NAME TAX RATE x GRAND LIST = 0.1805 x2,910.50= See rev	291,050 TAXABLE VALUE 291,050 LIST VALUES 2,910.50 MUNICIPAL TAXES NAME TAX RATE x GRAND LIST = TAX RATE 0.1805 x2,910.50= See reverse side for	291,050 TAXABLE VALUE 291,050 LIST VALUES 2,910.50 MUNICIPAL TAXES MUNICIPAL TAXES EDUCATION NAME TAX RATE X RATE <	291,050 TAXABLE VALUE 291,050 LIST VALUES 2,910.50 MUNICIPAL TAXES EDUCATION TAXES NAME TAX RATE x GRAND LIST = TAX RATE NAME	291,050 291,050 TAXABLE VALUE 291,050 LIST VALUES 2,910.50 MUNICIPAL TAXES 2,910.50 MAME TAX RATE x GRAND LIST = 0.1805 x2,910.50= See reverse side for education



PAYMENT DUE	TAX YEAR						
08/15/2023	2023						
OWNER NAME							
FRENCH MICHAEL A & PATSY S							
PARCEL ID							
604-105-							
AMOUNT							
DUE							
AMOUNT							
PAID							

PAYABLE TO: MAIL TO:	VIL	PO BO	OF JOH	NSON	
TAX BI	51.	802-63	35-2611		
PARCEL ID	BILL DATE TAX YE	AR			
625-040.	09/20/2023 2023				
Location: 42 EAS Description: 196	-		SPAN	HOUSESITE TAX INFORM # 336-104-11274 SC	MATION L CODE:104
42 EZ	M MICHAEL AST HIGHLAND DR		HOUSE	SITE VALUE SITE EDUCATION TAX	8,500
JOHNS	ON VT 05656			SITE MUNICIPAL TAX SITE TOTAL TAX FOR INCOME TAX PUR:	15.34 15.34 POSES
ASSI	SSED VALUE				
REAL	8,5	.00			
TOTAL TAXABLE VA	LUE 8,5	00			
GRAND LIST VALUE	s 85.	00			
	INICIPAL TAXES TAX RATE x GRAND LIST	= TAXES	TAX RATE NAME	EDUCATION TAXES TAX RATE x GRAND L	IST = TAXES
VILL TAX	0.1805 x85.00	= 15.3	See rever:	se side for education alculation information.	
			Payments 1 08/15/2023	EDUCATION STATE PAYMEN	r
	OTAL MUNICIPAL TAX	15.34		TAX SUMMA Municipal + Ed TOTAL TAX TOTAL STATE PAYMENT	
	IPAL STATE PAYMENT ICIPAL NET TAX DUE DEWACH THE STUE	BELOW AND R	4 / /	TOTAL NET TAX DUE	

PAYMENT DUE	TAX YEAR							
08/15/2023	2023							
OWNER NAME	•							
FULLAM MICHAEL								
PARCEL ID								
625-040-								
AMOUNT								
DUE	DUE							
AMOUNT								
PAID								

PAYABLE TO: MAIL TO: TAX B			PO BC	OF JOH 0X 603 VT 05656	INSON	
			802-63	5-2611		
PARCEL ID	BILL DATE	E TAX YEAR				
600-185.	09/20/2023	3 2023				
Location: 537	LOWER MAIN W	1			HOUSESITE TAX INFOR	RMATION
Description: 0	.6 AC & DWL			SPAN	1 # 336-104-10465 S	CL CODE:104
				TOTA	L PARCEL ACRES	0.60
OWNER FU	RLOTTE BARRY			HOUS	ESITE VALUE	139,600
	GNE EVE				SESITE EDUCATION TAX	
	7 LOWER MAIN				ESITE MUNICIPAL TAX	251.98
JO	HNSON VT 05	656		HOUS	SESITE TOTAL TAX	251.98
					FOR INCOME TAX PU	RPOSES
A	SSESSED VALU	E				
TOTAL TAXABLE	VALUE.	139,600				
-	-					
GRAND LIST VAL	-	1,396.00				
TAX RATE NAME	MUNICIPAL TAX TAX RATE X	ES GRAND LIST =	TAXES	TAX RATE NAME	EDUCATION TAXES TAX RATE x GRAND	LIST = TAXES
VILL TAX	0.1805	x1,396.00=	251.98		rse side for education	
				tax rate	calculation information.	
				Payments 1 08/15/2023	EDUCATION STATE PAYME	NT
				2 / /	Municipal + E	ducation
	TOTAL MUNIC	IPAL TAX	251.98		TOTAL TAX	251.98
MU	NICIPAL STATE			4 / /	TOTAL STATE PAYMENT TOTAL NET TAX DUE	
	MUNICIPAL NET					

PAYMENT DUE	TAX YEAR
08/15/2023	2023
OWNER NAME	
FURLOTTE BARRY	
PARCEL ID	
600-185-	
AMOUNT	
DUE	
AMOUNT	
PAID	

TAX BILL 802-635-2611 PARCEL ID BILL DATE TAX YEAR 131-080. 09/20/2023 2023 HOUSESITE TAX IN Location: 186 KATY WIN RD Description: 1996 ASTRO CEDARWOOD MH HOUSESITE VALUE OWNER GADUE EDWARD S HOUSESITE VALUE JOHNSON VT 05656 HOUSESITE TOTAL TAX FOR INCOME TAX TOTAL TAXABLE VALUE 23,700 CONTAL TAXABLE VALUE 23,700 MUNICIPAL TAXES TAX RATE NAME TAX RATE X GRAND LIST = TAXES TAX RATE NAME EDUCATION TAX See reverse side for education tax rate calculation information.	
131-080. 09/20/2023 2023 Location: 186 KATY WIN RD HOUSESITE TAX IN Description: 1996 ASTRO CEDARWOOD MH SPAN # 336-104-11087 OWNER GADUE EDWARD S 186 KATY WIN RD HOUSESITE TOTAL TAX JOHNSON VT 05656 HOUSESITE TOTAL TAX FOR INCOME TAX FOR INCOME TAX REAL 23,700 TOTAL TAXABLE VALUE 23,700 GRAND LIST VALUES 237.00 MUNICIPAL TAXES TAX RATE X GRAND LIST = TAX RATE NAME TAX RATE X GRAND LIST = VILL TAX 0.1805 x237.00= 42.78	
Location: 186 KATY WIN RD Description: 1996 ASTRO CEDARWOOD MH OWNER GADUE EDWARD S 186 KATY WIN RD JOHNSON VT 05656 ASSESSED VALUE REAL 23,700 GRAND LIST VALUES 237.00 MUNICIPAL TAXES TAX RATE NAME TAX RATE X GRAND LIST = TAXES TAX RATE NAME TAX RATE X GR VILL TAX 0.1805 x237.00= 42.78 See reverse side for education	
Description: 1996 ASTRO CEDARWOOD MH OWNER GADUE EDWARD S 186 KATY WIN RD JOHNSON VT 05656 HOUSESITE VALUE HOUSESITE MUNICIPAL TA FOR INCOME TAX ASSESSED VALUE REAL 23,700 TOTAL TAXABLE VALUE 23,700 GRAND LIST VALUES 237.00 MUNICIPAL TAXES TAX RATE NAME TAX RATE x GRAND LIST = TAXES TAX RATE NAME EDUCATION TAX See reverse side for education	
186 KATY WIN RD JOHNSON VT 05656 HOUSESITE EDUCATION TA HOUSESITE MUNICIPAL TAX FOR INCOME TAX FOR INCOME TAX ASSESSED VALUE REAL 23,700 TOTAL TAXABLE VALUE 23,700 GRAND LIST VALUES 237.00 MUNICIPAL TAXES EDUCATION TAX TAX RATE NAME TAX RATE x GRAND LIST = TAXES TAX RATE NAME VILL TAX 0.1805 x237.00= See reverse side for education	FORMATION SCL CODE:104
ASSESSED VALUE REAL 23,700 TOTAL TAXABLE VALUE 23,700 GRAND LIST VALUES 237.00 TAX RATE NAME TAX RATE x GRAND LIST = TAX RATE NAME TAX RATE x GRAND LIST = VILL TAX 0.1805 x237.00= See reverse side for education	X 42.78 42.78
REAL 23,700 TOTAL TAXABLE VALUE 23,700 GRAND LIST VALUES 237.00 MUNICIPAL TAXES EDUCATION TAX TAX RATE NAME TAX RATE x GRAND LIST = TAX RATE NAME TAX RATE x GRAND LIST = VILL TAX 0.1805 x237.00= 42.78	PURPOSES
GRAND LIST VALUES 237.00 MUNICIPAL TAXES EDUCATION TAXE TAX RATE NAME TAX RATE x GRAND LIST = TAXES TAX RATE NAME VILL TAX 0.1805 x237.00= 42.78 See reverse side for education	
MUNICIPAL TAXES EDUCATION TAX TAX RATE NAME TAX RATE x GRAND LIST = TAXES TAX RATE NAME TAX RATE x GR VILL TAX 0.1805 x237.00= 42.78 See reverse side for education	
VILL TAX 0.1805 x237.00= 42.78 See reverse side for education	
	AND LIST = TAXES
Payments	
	UMMARY
TOTAL MUNICIPAL TAX 42.78 / / / Municipal MUNICIPAL STATE PAYMENT 4 / / / TOTAL STATE PAYMENT MUNICIPAL NET TAX DUE 4 / / / TOTAL NET TAX DUE	Т

PAYMENT DUE	TAX YEAR
08/15/2023	2023
OWNER NAME	•
GADUE EDWARD S	
PARCEL ID	
131-080-	
AMOUNT	
DUE	
AMOUNT	
PAID	

PAYABLE MAIL		J.	VILL.	AGE PO B DHNSON 802-6	OX (VT	603 0565		ISON	Γ			
PARCEL	מד	BILL DAT	E TAX YEAR))	55 .							
600-064.		09/20/202										
Location: Descripti								# 336-10 PARCEL		0 SC	CL CODE:	104 0.19
OWNER	PO BC	INVIEW REN DX 411 SON VT 05										
						l		FOR I	NCOME	TAX PUR	POSES	
	ASSI	ESSED VALU	JE									
TOTAL TAX	ABLE VA	LUE	148,800 148,800	-								
GRAND LIS	T VALUE	S	1,488.00									
		NICIPAL TAX							DUCATION			
TAX RATE NAM	E	TAX RATE x	x1,488.00=	TAXE: 268.			revers	TAX se side for alculation	educatio		LIST =	TAXES
					1	Payment 08/15/		EDUCATIO		e paymen X Summa		
	MUNIC	OTAL MUNIC IPAL STATE	PAYMENT	268.5	3		/ /	TOTAL ST	TOTAL TOTAL TATE PAY	al + Ec . TAX MENT	lucation	268.58
	MUN	ICIPAL NET	TAX DUE CH THE STUB BI	LOW AND	RETURI	N WITH	YOUR		NET TAX	C DUE		

PAYMENT DUE	TAX YEAR							
08/15/2023	2023							
OWNER NAME	•							
GARDENVIEW RENTALS LLC								
PARCEL ID								
600-064-								
AMOUNT								
DUE	DUE							
AMOUNT								
PAID								

PAYABLE TO: MAIL TO:	VILLA JOF	GE (PO BO INSON	X 6	03	NSON			
TAX BILL	٤	302-63	5-2	611				
PARCEL ID BILL DAT				•				
604-190. 09/20/202	-							
Location: 736 GOULD HILL					HOUSESIT	TE TAX IN	FORMATION	
Description: 1.3 AC & DWL	05 AC VILLA	GE		SPAN	# 336-104	-10267	SCL CODE:	104
				TOTAI	L PARCEL A	CRES	:	1.30
OWNER GELLATLY LUKE	JAMES							
BERARD SOPHIA	A			HOUSE	ESITE EDUC	CATION TA	х	
736 GOULD HILI				HOUSE	ESITE MUNI	CIPAL TA	х	
JOHNSON VT 05	5656			HOUSE	SITE TOTA			
					FOR INC	COME TAX	PURPOSES	
ASSESSED VALU	JE							
REAL	1,650							
TOTAL TAXABLE VALUE	1,650							
GRAND LIST VALUES	16.50							
MUNICIPAL TAX	ES	•			EDU	CATION TAXE	S	
	GRAND LIST =	TAXES		RATE NAME	TAX I	RATE x GRA	AND LIST =	TAXES
VILL TAX 0.1805	x16.50=	2.98				formation. STATE PAY TAX SU nicipal -	JMMARY F Education	
TOTAL MUNIC	IPAL TAX	2.98		/ /		TOTAL TAX		2.98
MUNICIPAL STATE			4	/ /		TE PAYMENT		
MUNICIPAL NET	TAX DUE				TOTAL N	ET TAX DUE	C	
DETAC	CH THE STUB BELO	OW AND RE	TURN	WITH YOUR	PAYMENT			

PAYMENT DUE	TAX YEAR
08/15/2023	2023
OWNER NAME	
GELLATLY LUKE JAMES	
PARCEL ID	
604-190-	
AMOUNT	
DUE	
AMOUNT	
PAID	

PAYABLE TO:

MAIL TO:

VILLAGE OF JOHNSON PO BOX 603

JOHNSON VT 05656

802-635-2611

TAX BILL

PARCEL ID	BILL DATE	TAX YEAR
105-070.	09/20/2023	2023

Location: 108 ST JOHN ST Description: 0.22 AC & DWL

OWNER GOODELL SHANE & KIMBERLY PO BOX 518 JOHNSON VT 05656

MUNICIPAL STATE PAYMENT

MUNICIPAL NET TAX DUE

HOUSESITE TAX INFORMATION	N
SPAN # 336-104-10439 SCL COD	E:104
TOTAL PARCEL ACRES	0.22
HOUSESITE VALUE 1	47,200
HOUSESITE EDUCATION TAX	
HOUSESITE MUNICIPAL TAX	265.70
HOUSESITE TOTAL TAX	265.70
FOR INCOME TAX PURPOSES	

TOTAL STATE PAYMENT

TOTAL NET TAX DUE

\bigcap		ASSESSED VA	ALUE							
REAL			147,200							
		E VALUE	147,200							
GRAND	LIST V	ALUES	1,472.00							
MUNICIPAL TAXES TAX RATE NAME TAX RATE x GRAND LIST =			TAX			RATE NAME	EDUCATION TAX RATE	I TAXES x GRAND LIST =	TAXES	
VILL TAX		0.1805			5.70		See rever	e side for educatic lculation informati	ממ	IALS
					-	1 1	Payments 08/15/2023	EDUCATION STAT	E PAYMENT	
		TOTAL MIN	ICIPAL TAX	265		2 3	/ /	Municip	AX SUMMARY Dal + Educatio L TAX	on 265.70

DETACH THE STUB BELOW AND RETURN WITH YOUR PAYMENT

4

PAYMENT DUE	TAX YEAR						
08/15/2023	2023						
OWNER NAME	•						
GOODELL SHANE & KIMBERLY	GOODELL SHANE & KIMBERLY						
PARCEL ID							
105-070-	105-070-						
AMOUNT	AMOUNT						
DUE							
AMOUNT	NT						
PAID							

PAYABLE TO MAIL TO	D:	JC VILLZ	AGE (PO BO DHNSON	X 603		NSON	
TAX	BILL		802-63	5-261	1		
PARCEL I	D BILL DA	TE TAX YEAR					
102-025.	09/20/20	23 2023					
Descriptior	/1 MCCUIN DR 1: 01.25 AC & I					# 336-104-10763 L PARCEL ACRES	SCL CODE:104 1.25
OWNER	GOODHAVEN LLC 110 WOODWARD						
	JOHNSON VT 0						
						FOR INCOME TAX	PURPOSES
	ASSESSED VAI	JUE					
REAL		171,700					
TOTAL TAXA	BLE VALUE	171,700					
GRAND LIST	VALUES	1,717.00					
TAX RATE NAME	MUNICIPAL TA TAX RATE	XES x GRAND LIST =	TAXES	TAX RATE	NAME	EDUCATION TAX TAX RATE x GF	
VILL TAX	0.1805	x1,717.00=	309.92				
						se side for education alculation information.	
				Payme	ents]	
				1 08/	15/2023	EDUCATION STATE PA	YMENT
				2	/ /		UMMARY + Education
	TOTAL MUNI	CIPAL TAX	309.92	3	/ /	TOTAL TA	x 309.92
	MUNICIPAL STAT			4	/ /	TOTAL STATE PAYMEN	
	MUNICIPAL NE	T TAX DUE ACH THE STUB BE				TOTAL NET TAX DU	
	DEIA	C. THE STUD DE		HONN WI			

PAYMENT DUE	TAX YEAR					
08/15/2023	2023					
OWNER NAME	·					
GOODHAVEN LLC						
PARCEL ID						
102-025-	102-025-					
AMOUNT						
DUE	DUE					
AMOUNT	INT					
PAID						

PAYABLE TO:	VILLAGE OF JOHNSON
MAIL TO:	PO BOX 603
	JOHNSON VT 05656

TAX BILL

802-635-2611

PARCEL	ID	BIL	L	DATE	TAX	YEAR
604-060.		09/2	0/	2023	2023	
Location:	312 GO	ULD	ΗI	LL		

Description: 1.3 AC & DW

OWNER GOODWIN PENNY 312 GOULD HILL JOHNSON VT 05656

HOUSESITE TAX INFORMATION	
SPAN # 336-104-10790 SCL CODE: 104	
TOTAL PARCEL ACRES 1.30	
HOUSESITE VALUE 98,600	
HOUSESITE EDUCATION TAX	
HOUSESITE MUNICIPAL TAX 177.97	
HOUSESITE TOTAL TAX 177.97	
FOR INCOME TAX PURPOSES	,

TOTAL TAX

TOTAL STATE PAYMENT

TOTAL NET TAX DUE

177.97

\int	ASSESSED VAL	'UE			
REAL		98,600			
TOTAL	TAXABLE VALUE	98,600			
GRAND	LIST VALUES	986.00			
	MUNICIPAL TA	XES			EDUCATION TAXES
TAX RATE	NAME TAX RATE	x GRAND LIST =	TAXES	TAX RATE NAME	TAX RATE x GRAND LIST = TAXES
VILL TAX	0.1805	x986.00=	177.97	7	
					e side for education lculation information.
				Payments	
				1 08/15/2023	EDUCATION STATE PAYMENT
				2 / /	TAX SUMMARY
					Municipal + Education

3

4

177.97

DETACH THE STUB BELOW AND RETURN WITH YOUR PAYMENT

VILLAGE OF JOHNSON

TOTAL MUNICIPAL TAX

MUNICIPAL STATE PAYMENT

MUNICIPAL NET TAX DUE

PAYMENT DUE	TAX YEAR					
08/15/2023	2023					
OWNER NAME	•					
GOODWIN PENNY						
PARCEL ID						
604-060-						
AMOUNT						
DUE	E					
AMOUNT	UNT					
PAID						

PAYABLE TO: MAIL TO: TAX BILL			OX 603 VT 05	656	NSON		
PARCEL ID BILL DATE	TAX YEAR	002 0.					
PARCEL ID BILL DATE 131-095. 09/20/2023							
Location: 209 KATY WIN RD Description: 1975 NEWPORT M	H			SPAN	# 336-104-1	.1011 SCL CO	DE:104
OWNER GOSS CIRBY 209 KATY WIN RD JOHNSON VT 0565	56						
					FOR INCO	ME TAX PURPOSES	5
ASSESSED VALUE							
REAL	2,800						
TOTAL TAXABLE VALUE	2,800						
GRAND LIST VALUES	28.00						
MUNICIPAL TAXES						TION TAXES	
TAX RATE NAME TAX RATE x GI VILL TAX 0.1805	x28.00=	TAXES 5.0	5	See revers	se side for edu		TAXES
			Paym	ax rate ca ents /15/2023	alculation info	TATE PAYMENT	
TOTAL MUNICIP. MUNICIPAL STATE P		5.0	2 3 5 4	/ /	TOTAL STATE		ion 5.05
MUNICIPAL NET T	AX DUE THE STUB BE	LOW AND R	 ETURN WI	TH YOUR	TOTAL NET	TAX DUE)

PAYMENT DUE	TAX YEAR					
08/15/2023	2023					
OWNER NAME	•					
GOSS CIRBY						
PARCEL ID						
131-095-						
AMOUNT						
DUE						
AMOUNT	INT					
PAID						

PAYABLE TO: MAIL TO: TAX BILL		PO B	OX (INSON	1		
TAY DITT		802-6	35-2	2611				
PARCEL ID BIL	L DATE TAX YEAR)						
131-110. 09/2	0/2023 2023							
Location: 222 KATY W Description: 1967 NE				SPAN	1 # 336-1	04-10172	SCL COD	E:104
OWNER GOSS CIRE 209 KATY JOHNSON V	WIN RD							
					FOR I	INCOME I	'AX PURPOSES	
ASSESSEI	O VALUE							
REAL	2,600							
TOTAL TAXABLE VALUE	2,600	-						
GRAND LIST VALUES	26.00							
	PAL TAXES					DUCATION		
	ATE x GRAND LIST = 1805 x26.00=	TAXE : 4.		RATE NAME	TA	X RATE X	GRAND LIST =	TAXES
				tax rate	erse side fo calculation			
			1	Payments 08/15/2023		ON STATE		
			2	/ /			SUMMARY al + Educatio	on 4.69
MUNICIPAL	MUNICIPAL TAX STATE PAYMENT	4.6	59 4	/ /	/	TATE PAY	MENT	1.09
MUNICIPA	AL NET TAX DUE DETACH THE STUB BE	LOW AND	RETU <u>RI</u>	N WITH YOU		NET TAX	DOR	

PAYMENT DUE	TAX YEAR					
08/15/2023	2023					
OWNER NAME						
GOSS CIRBY J						
PARCEL ID						
131-110-	131-110-					
AMOUNT						
DUE						
AMOUNT	INT					
PAID						

PAYABLE MAIL			VILL. JC	AGE PO B DHNSON	OX 6	03	NSON		
				802-6	35-2	611			
PARCEL	ID	BILL DATE	TAX YEAR)					
200-130.		09/20/2023	2023						
Location: Descripti		RTE 100C C-5.98 VIL	LAGE				# 336-104-10203 L PARCEL ACRES		104 6.00
OWNER	ATTN: 2154	MOUNTAIN PROPERTY POST ROAD AND VT 057					FOR INCOME T	AY DIDDOGES	
	ASSI	ESSED VALU	3						$ \longrightarrow $
REAL			49,950						
TOTAL TAX	ABLE VA	LUE –	49,950						
GRAND LIS	T VALUE	S	499.50						
=		JNICIPAL TAXE		-			EDUCATION		\equiv
TAX RATE NAM	Œ	TAX RATE x 0.1805	GRAND LIST = x499.50=	TAXE 90.		RATE NAME	TAX RATE x	GRAND LIST =	TAXES
						tax rate c	ese side for education calculation information		
					1	Payments 08/15/2023	EDUCATION STATE	PAYMENT	
		OTAL MUNICI		90.	2 3 16	/ /			90.16
		IPAL STATE			4	/ /	TOTAL NET TAX		
		DETACH	I THE STUB BE	LOW AND	RETURN	WITH YOUR	PAYMENT		

PAYMENT DUE	TAX YEAR						
08/15/2023	2023						
OWNER NAME							
GREEN MOUNTAIN POWER CORP	GREEN MOUNTAIN POWER CORP						
PARCEL ID							
200-130-							
AMOUNT							
DUE							
AMOUNT							
PAID							

TAX BI			802-6	35-2611	1		
PARCEL ID	BILL DATE	TAX YEAR)				
800-200.	09/20/2023	3 2023)				
Location: 144 M	UDGETT HILL	& 132 VT R	TE 100C				
Description: TR	ANSMISSION	LINES & SUB	STATIONS	3	SPAN	# 336-104-11429	SCL CODE:104
	EN MOUNTAIN N: PROPERTY						
	4 POST ROAD	IAA ADHIN					
-	LAND VT 05	701					
					l	FOR INCOME TAX	PURPOSES
AS	SESSED VALU	E					
REAL		1,445,967					
	_		_				
TOTAL TAXABLE V	ALUE	1,445,967					
GRAND LIST VALU	ES	14,459.67					
	MUNICIPAL TAXE		ma y m			EDUCATION TAX	
TAX RATE NAME	0.1805	GRAND LIST = x14,459.67=	2,609.		NAME	TAX RATE x GR	AND LIST = TAXES
VILL IAX	0.1805	X14,459.07=	2,009.	57			
						se side for education alculation information.	
					_	_	
					nts 15/2023	EDUCATION STATE PA	YMENT
				1 08/1	15/2025		
				2	/ /		UMMARY + Education
				3	/ /	TOTAL TA	
MITAI	TOTAL MUNICI ICIPAL STATE		2,609.9			TOTAL STATE PAYMEN	-
	NICIPAL NET			4	/ /	TOTAL NET TAX DU	E

VILLAGE OF JOHNSON PO BOX 603

JOHNSON VT 05656

PAYABLE TO: MAIL TO:

DETACH THE STUB BELOW AND RETURN WITH YOUR PAYMENT

PAYMENT DUE	TAX YEAR					
08/15/2023	2023					
OWNER NAME						
GREEN MOUNTAIN POWER CORP						
PARCEL ID						
800-200-						
AMOUNT						
DUE						
AMOUNT						
PAID						

PAYABLE TO: MAIL TO: TAX P		JC	AGE PO BO PONSON 802-63	X (VT	603 056	56	NSON			
PARCEL ID	BILL DAT	E TAX YEAR				-				
131-145.	09/20/202	-								
	3 KATY WIN RD 1977 CHAMPIO	N MH				SPAN	# 336-104-10	0292	SCL CODE:	104
2	RIGGS TRUDY I 243 KATY WIN F JOHNSON VT 05	2D								
							FOR INCOM	1E TAX P	URPOSES	
	ASSESSED VALU	JE								
REAL		9,700								
TOTAL TAXABL	E VALUE	9,700								
GRAND LIST V	ALUES	97.00								
TAX RATE NAME	MUNICIPAL TAX	ES GRAND LIST =	TAXES	T N V	RATE I	I A MIP		ION TAXES		TAXES
VILL TAX	0.1805	x97.00=	17.5	1	Se tax Paymer	e revers rate ca	se side for educ. alculation infor	mation.		TAXES
N	TOTAL MUNIC MUNICIPAL STATE MUNICIPAL NET DETAC	PAYMENT	17.5. LOW AND R	4	N WITH	/ / / / / /	TC TOTAL STATE TOTAL NET	TAL TAX PAYMENT	MARY Education	17.51

PAYMENT DUE	TAX YEAR						
08/15/2023	2023						
OWNER NAME							
GRIGGS TRUDY L							
PARCEL ID							
131-145-							
AMOUNT							
DUE							
AMOUNT							
PAID							

PAYABLE TO MAIL TO	0:	JC JC	AGE PO BO DHNSON	OX 60	3	NSON	
TAX	BILL		802-63	35-26	11		
PARCEL I	D BILL DATE	TAX YEAR					
500-055.	09/20/2023	2023					
	39 RAILROAD ST n: 0.21 AC & DWL					# 336-104-10862	SCL CODE:104
OWNER	GUSTAVSON JAMES 3218 STAGECOACH MORRISVILLE VT	I RD			TOTAL	PARCEL ACRES	0.21
						FOR INCOME TAX	PURPOSES
(ASSESSED VALUE	8					
	_	120,600					
TOTAL TAXA	-	120,600					
GRAND LIST		1,206.00					
TAX RATE NAME	MUNICIPAL TAXE TAX RATE x (TAXES	TAX RA	TE NAME	EDUCATION TAX TAX RATE x GI	
VILL TAX	0.1805	x1,206.00=	217.6	8		se side for education alculation information.	
					yments 08/15/2023	EDUCATION STATE PA	AYMENT
				2	/ /		SUMMARY + Education X 217.68
	TOTAL MUNICI MUNICIPAL STATE		217.6	8		TOTAL STATE PAYMER	
	MUNICIPAL NET			<u> </u>	/ /	TOTAL NET TAX DU	JE
	DETTACH	THE STUB BE	LOW AND R	ETURN W	ITH YOUR	PAYMENT)

PAYMENT DUE	TAX YEAR					
08/15/2023	2023					
OWNER NAME						
GUSTAVSON JAMES						
PARCEL ID						
500-055-						
AMOUNT						
DUE						
AMOUNT						
PAID						

PAYABLE TO: MAIL TO: TAX BILL	VILL2	AGE PO BC DHNSON	X e	503		NSON	1				
IAA BIIII		802-63	5-2	2611	-						
PARCEL ID BILL DATE	TAX YEAR										
504-015. 09/20/2023	2023										
Location: 31 LIBRARY ST Description: 0.26 AC & 2 AF	PT BLDG					# 336-10 PARCEL			SCL COI	DE:104	
OWNER GUSTAVSON JAMES 3218 STAGECOACH MORRISVILLE VT	ROAD										
						FOR	INCOME	TAX P	URPOSES		$ \rightarrow$
ASSESSED VALUE							1				
TOTAL TAXABLE VALUE	148,700										
GRAND LIST VALUES	1,487.00										
MUNICIPAL TAXES							DUCATIO				
TAX RATE NAME TAX RATE x G VILL TAX 0.1805	x1,487.00=	TAXES	T	RATE	NAME	TA	X RATE	x GRANI	D LIST =	TZ	AXES
						se side for alculation					
			1	08/1	n ts 5/2023	EDUCATI	ON STAI	Е РАҮМ	ENT		
			2		/ /		Munici	AX SUM pal + L TAX	MARY Educati		8.40
TOTAL MUNICIE MUNICIPAL STATE I	PAYMENT	268.40	4		/ /	TOTAL S	TATE PA	YMENT		200	0.40
MUNICIPAL NET I	AX DUE THE STUB BE	LOW AND RI	TURN	I WITH	I YOUR		NET TA	LX DUE			

PAYMENT DUE	TAX YEAR						
08/15/2023	2023						
OWNER NAME							
GUSTAVSON JAMES G							
PARCEL ID							
504-015-							
AMOUNT							
DUE							
AMOUNT							
PAID							

			J	OHNS		T 056	56			
TAX	BII	L.		802	-635	-2611				
PARCEL II	D	BILL DATE	TAX YEAR		000	2011				
410-050.	(09/20/2023		-						
Location: 9	<u> </u>)				HOUSESITE TAX IN	IFORMATION	
Description							SPAN	# 336-104-10811	SCL CODE:	104
-							TOTAL	PARCEL ACRES		0.28
OWNER		ND PETER M TLY KIMBER	1 - LIFE ES RLY S	TATE				SITE VALUE SITE EDUCATION TA		,800
	92 SC	HOOL ST					HOUSE	SITE MUNICIPAL TA	X 2	39.70
	JOHNS	ON VT 056	556				HOUSE	SITE TOTAL TAX		39.70
								FOR INCOME TAX	PURPOSES	
	ASSE	SSED VALUE			1					
REAL			132,800							
TOTAL TAXA	BLE VAI									
GRAND LIST			132,800 1,328.00	_						
GRAND LIST	VALUES		1,328.00					EDUCATION TAX	ES	
GRAND LIST	VALUES	S NICIPAL TAXE TAX RATE x (1,328.00 S GRAND LIST =	TZ		AX RATE 1	JAME	EDUCATION TAXN TAX RATE x GRA		TAXES
	VALUES	S NICIPAL TAXE	1,328.00	TZ	AXES T 239.70	AX RATE N	JAME			TAXES
AX RATE NAME	VALUES	S NICIPAL TAXE TAX RATE x (1,328.00 S GRAND LIST =	TZ		See	e rever:			TAXES
AX RATE NAME	VALUES	S NICIPAL TAXE TAX RATE x (1,328.00 S GRAND LIST =	TZ		Sec tax Paymen	e revers rate ca	TAX RATE x GR	AND LIST =	TAXES
TAX RATE NAME	VALUES	S NICIPAL TAXE TAX RATE x (1,328.00 S GRAND LIST =	TZ		See tax Paymen 08/1!	e revers rate ca	TAX RATE x GRA se side for education alculation information. EDUCATION STATE PAX TAX ST	AND LIST = YMENT UMMARY	
AX RATE NAME	VALUES	S NICIPAL TAXE TAX RATE x (1,328.00 S GRAND LIST =	77	239.70	See tax Paymen 08/1	e revers rate ca ts 5/2023	TAX RATE x GRA se side for education alculation information. EDUCATION STATE PA TAX SU Municipal -	AND LIST = YMENT UMMARY + Education	
AX RATE NAME	VALUES	S NICIPAL TAXE TAX RATE x 0 0.1805 0.1805	1,328.00 S GRAND LIST = x1,328.00= PAL TAX	77	239.70 1 2 39.70	See tax Paymen 08/1	e revers rate co 5/2023 / / / /	TAX RATE x GRA se side for education alculation information. EDUCATION STATE PAX TAX ST	AND LIST = YMENT UMMARY + Education X	
AX RATE NAME	VALUES	S NICIPAL TAXE TAX RATE x (0.1805	1,328.00 S GRAND LIST = x1,328.00= PAL TAX PAYMENT	77	239.70	See tax Paymen 08/1	e revers rate ca t s 5/2023 / /	TAX RATE x GRA se side for education alculation information. EDUCATION STATE PAY TAX ST Municipal - TOTAL TAX	AND LIST = YMENT UMMARY + Education X T	

VILLAGE OF JOHNSON PO BOX 603

PAYABLE TO: MAIL TO:

PAYMENT DUE	TAX YEAR							
08/15/2023	2023							
OWNER NAME								
HAMMOND PETER M - LIFE ESTA	HAMMOND PETER M - LIFE ESTATE							
PARCEL ID								
410-050-								
AMOUNT								
DUE								
AMOUNT								
PAID								

PAYABLE MAIL			VILL.	AGE PO BO DHNSON	OX (503		NSON	1			
	ЪТ			802-6	35-2	2613	1					
PARCEL	ID	BILL DATE	E TAX YEAR)								
500-270.		09/20/2023	3 2023									
Location: Descripti								# 336-1(L PARCEL			SCL CODE	:104 0.50
OWNER	SENEY 634 F	IS CONRAD X SHARI L RAILROAD S SON VT 05	т					FOR I	NCOME	TAX PU	IRPOSES	
	ASSI	ESSED VALU	E									
REAL	م ەت بە تە		114,800 114,800									
GRAND LIS		-	1,148.00									
GRAND IIIS		JNICIPAL TAXI							DUCATION	TAYES		
TAX RATE NAM			GRAND LIST =	TAXES	5 TAX	RATE	NAME			x GRAND	LIST =	TAXES
VILL TAX		0.1805	x1,148.00=	207.:		taz Payme	x rate c	EDUCATI	informat ON STAT TZ	ion. 'E PAYME AX SUMM		n
	Т	OTAL MUNIC	IPAL TAX	207.2	3 21		/ /			L TAX		207.21
	MUNIC	IPAL STATE	PAYMENT		4		/ /	TOTAL S	TATE PA NET TA			
		DETAC	H THE STUB BE	LOW AND I	RETURN	WIT:	H YOUR	PAYMENT				

PAYMENT DUE	TAX YEAR									
08/15/2023	08/15/2023 2023									
OWNER NAME	R NAME									
HARRIS CONRAD S	HARRIS CONRAD S									
PARCEL ID										
500-270-										
AMOUNT										
DUE										
AMOUNT										
PAID										

PAYABLE TO:

MAIL TO:

VILLAGE OF JOHNSON PO BOX 603

JOHNSON VT 05656

TAX BILL

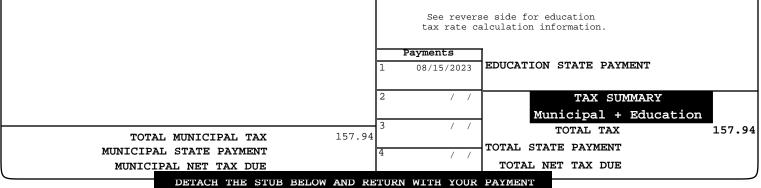
802-635-2611

PARCEL ID	BILL DATE	TAX	YEAR
200-090.	09/20/2023	2023	
Location: 170 VT	RTE 100C		
Description: 0.2	5 AC & DWL		

OWNER HARVEY KATHERINE E 170 VT RTE 100C JOHNSON VT 05656

HOUSESITE TAX INFORMATION	1
SPAN # 336-104-10469 SCL COD	E:104
TOTAL PARCEL ACRES	0.25
HOUSESITE VALUE	87,500
HOUSESITE EDUCATION TAX	
HOUSESITE MUNICIPAL TAX	157.94
HOUSESITE TOTAL TAX	157.94
FOR INCOME TAX PURPOSES	

ASSESSED 7	VALUE				
REAL	87,500				
TOTAL TAXABLE VALUE	87,500				
GRAND LIST VALUES	875.00				
MUNICIPAL	TAXES		E	DUCATION TAXES	
TAX RATE NAME TAX RAT	E x GRAND LIST =	TAXES TAX RATE	NAME TAX	X RATE x GRAND	LIST = TAXES
VILL TAX 0.18	05 x875.00=	157.94			



PAYMENT DUE	TAX YEAR									
08/15/2023	08/15/2023 2023									
OWNER NAME	IER NAME									
HARVEY KATHERINE E	HARVEY KATHERINE E									
PARCEL ID										
200-090-										
AMOUNT										
DUE	E									
AMOUNT										
PAID										

PAYABLE MAIL	то:		VILL.	AGE PO PO PO	BOX	603		NSON
TAX	BI			802-6	535-	2611		
PARCEL	ID	BILL DAT	E TAX YEAR)				
600-211.		09/20/202	3 2023]				
Location: Descripti OWNER	on: 8.5	AC & MH	PARK-8.32 AC					# 336-104-10470 SCL CODE:104 PARCEL ACRES 8.50
	-	EPPER ROAL						
						l		FOR INCOME TAX PURPOSES
	ASSI	ESSED VAL	UE					
REAL			498,500					
TOTAL TAX	ABLE VA	LUE	498,500	-				
GRAND LIS	T VALUE	s	4,985.00					
TAX RATE NAM		JNICIPAL TAX TAX RATE 2	CES CGRAND LIST =	TAXI	ES TAX	RATE N	AME	EDUCATION TAXES TAX RATE x GRAND LIST = TAXES
VILL TAX		0.1805	x4,985.00=	899	. 79		rate ca	se side for education alculation information.
					1	08/15	/2023	EDUCATION STATE PAYMENT
			ידהאד שאע	899.	2		/ /	TAX SUMMARY Municipal + Education TOTAL TAX 899.79
	MUNIC	OTAL MUNIC IPAL STATE ICIPAL NET	E PAYMENT	699.	4		/ /	TOTAL STATE PAYMENT TOTAL NET TAX DUE
		DETA	CH THE STUB B	ELOW AND	RETUR	N WITH	YOUR	PAYMENT

PAYMENT DUE	TAX YEAR							
08/15/2023	2023							
OWNER NAME	•							
HARVEY KENNETH A & MARTHA A	HARVEY KENNETH A & MARTHA A							
PARCEL ID								
600-211-								
AMOUNT	MOUNT							
DUE								
AMOUNT								
PAID								

PAYABLE TO MAIL TO):		JC VILL	AGE PO BO DHNSON	DX 6	603		NSON			
TAX	BILL			802-63	35-2	2611					
PARCEL II	BI	LL DATE	TAX YEAR)							
623-005.	09/	20/2023	2023								
Location: 4 Description			Н			s	SPAN	# 336-104-	10413	SCL CODE:	104
OWNER	HARVEY K 51 LEPPE MORRISVI	R ROAD	A & MARTHA 05661	A							
						l		FOR INC	OME TAX	PURPOSES	
	ASSESSE	D VALUE									
REAL			15,700								
TOTAL TAXAB	LE VALUE		15,700								
GRAND LIST	VALUES		157.00								
		IPAL TAXES							ATION TAXE		
TAX RATE NAME		RATE x G	RAND LIST = x157.00=	TAXES 28.3	_	RATE N	AME	TAX R	ATE X GRA	ND LIST =	TAXES
								se side for ed alculation inf			
					1	Payment 08/15		EDUCATION	STATE PAY	MENT	
					2		/ /		TAX SU + nicipal TOTAL TAX	Education	28.34
	MUNICIPA	L MUNICIP L STATE P PAL NET T	AYMENT	28.3	4		/ /	TOTAL STAT			
		DETACH	THE STUB BE	LOW AND R	ETURN	HTTW N	YOUR	PAYMENT			

PAYMENT DUE	TAX YEAR								
08/15/2023	2023								
OWNER NAME	NAME								
HARVEY KENNETH A & MARTHA A	HARVEY KENNETH A & MARTHA A								
PARCEL ID									
623-005-									
AMOUNT									
DUE									
AMOUNT									
PAID									

PAYABLE TO MAIL TO):		VILL.	AGE PO BO DHNSON)X	603		NSON
TAX	BII	,L		802-63	35-2	2611		
PARCEL II		BILL DATE	TAX YEAR)				
623-015.	C	9/20/2023	2023					
Location: 1 Description			MH				SPAN	# 336-104-10074 SCL CODE:104
OWNER	51 LEI	PPER ROAD	A & MARTHA 05661	A				
								FOR INCOME TAX PURPOSES
REAL	ASSE	SSED VALUE	16,600					
		_						
TOTAL TAXAB	BLE VAL	JUE	16,600					
GRAND LIST			166.00					
TAX RATE NAME		NICIPAL TAXES AX RATE x G		TAXES	TAX	RATE N	AME	EDUCATION TAXES TAX RATE x GRAND LIST = TAXES
VILL TAX		0.1805	x166.00=	29.9	6			
						tax	rate ca	rse side for education calculation information.
					1	08/1	ts 5/2023	EDUCATION STATE PAYMENT
					2		/ /	TAX SUMMARY Municipal + Education
	MUNICI	TAL MUNICIF PAL STATE F CIPAL NET T	PAYMENT	29.9	-		/ /	TOTAL TAX 29.96 - TOTAL STATE PAYMENT TOTAL NET TAX DUE
			THE STUB BE	LOW AND R	ETUR	N WITH	YOUR	

PAYMENT DUE	TAX YEAR							
08/15/2023	2023							
OWNER NAME								
HARVEY KENNETH A & MARTHA A	HARVEY KENNETH A & MARTHA A							
PARCEL ID								
623-015-								
AMOUNT	UNT							
DUE								
AMOUNT								
PAID								

PAYABLE TO: MAIL TO: TAX BILL		VILLAGE OF JOHNSON PO BOX 603 JOHNSON VT 05656									
IAA	BTT			802-63	35-2	2611					
PARCEL I	D	BILL DATE	TAX YEAR)							
615-032.		09/20/2023	3 2023								
Location:							\bigcap				
Description: 1980 MH							SPAN	# 336-10	4-1177	8 SCL COI	DE:104
OWNER	51 LE	Y MARTHA PPER ROAD SVILLE VT									
								FOR I	NCOME	TAX PURPOSES	
	ASSE	SSED VALU	Е								
REAL			6,500								
TOTAL TAXABLE VALUE			6,500								
GRAND LIST	VALUE	5	65.00								
MUNICIPAL TAXES								EDUCATION TAXES TAX RATE x GRAND LIST = TAXES			
TAX RATE NAME VILL TAX		0.1805	GRAND LIST = x65.00=	TAXES	_	RATE 1	NAME	TAX	RATE	x GRAND LIST =	TAXES
					See reverse side for education tax rate calculation information.						
					1	08/1	5/2023	EDUCATIO	N STATI	E PAYMENT	
					2		/ /	м	unicip	X SUMMARY al + Educati	
		OTAL MUNICI		11.7	-		. ,		TOTAL		11.73
MUNICIPAL STATE I					4		/ /	TOTAL ST			
	MUN	ICIPAL NET							NET TAX	L DUE	
		DETIA(CI	H THE STUB BE	LOW AND R	ETURI	N WITE	rour	PAYMENT			

PAYMENT DUE	TAX YEAR						
08/15/2023	2023						
OWNER NAME							
HARVEY MARTHA A							
PARCEL ID							
615-032-							
AMOUNT							
DUE							
AMOUNT							
PAID							

VILLAGE OF JOHNSON PAYABLE TO: PO BOX 603 MAIL TO: JOHNSON VT 05656 TAX BILL 802-635-2611 BILL DATE | TAX YEAR PARCEL ID 09/20/2023 2023 405-055. HOUSESITE TAX INFORMATION Location: 285 CLAY HILL Description: 1.03 AC & DWL SPAN # 336-104-11462 SCL CODE: 104 1.03 TOTAL PARCEL ACRES HASTINGS DUNCAN HOUSESITE VALUE 142,300 OWNER HOUSESITE EDUCATION TAX 285 CLAY HILL JOHNSON VT 05656 HOUSESITE MUNICIPAL TAX 256.85 HOUSESITE TOTAL TAX 256.85 FOR INCOME TAX PURPOSES ASSESSED VALUE 142,300 REAL 142,300 TOTAL TAXABLE VALUE GRAND LIST VALUES 1,423.00

\frown		MUNICIPAL	TAXES		EDUCATION TAXES					
TAX R	ATE NAME	TAX RATE	x GRAND LIST	= TAXES	TAX	RATE NAME	TAX RATE x GRAND LIST = TAXE			
VILL T	AX	0.1805	x1,423.00=	256.85						
							rse side for education calculation information.			
						Payments				
					1	08/15/2023	EDUCATION STATE PAYMENT			
					2	/ /	TAX SUMMARY			
							Municipal + Education			
		TOTAL MIN	IICIPAL TAX	256.85	3	/ /	TOTAL TAX 256.8			
		MUNICIPAL STA		200.00	4		TOTAL STATE PAYMENT			
		MUNICIPAL N				/ /	TOTAL NET TAX DUE			
		DISH	PACH THE STUR	BELOW AND RE	TUR	N WITH YOUR	PAYMENT			

PAYMENT DUE	TAX YEAR
08/15/2023	2023
OWNER NAME	
HASTINGS DUNCAN	
PARCEL ID	
405-055-	
AMOUNT	
DUE	
AMOUNT	
PAID	

PAYABLE TO: MAIL TO: TAX B	ILL		PO BO	VT 05656		1	
PARCEL ID	BILL DATE	TAX YEAR	002-05	J-2011			
507-035.	09/20/2023	3 2023)				
Location: 67 L	AMOILLE VIEW	I DR		\bigcap	HOUSES	SITE TAX INFO	ORMATION
Description: 2	.33 AC & DWI	L		SP.	AN #336-1	04-10885	SCL CODE:104
				то	TAL PARCEL	ACRES	2.33
OWNER HA	IFIELD STEVE	N R - LIFE I	ESTATE		USESITE VA		209,600
	RRY ELIZABET					UCATION TAX	
	LAMOILLE VI			-		NICIPAL TAX	378.33
00.	HNSON VT 05	020		но	USESITE TO	INCOME TAX PU	378.33
A	SSESSED VALU	т.					
REAL		210,600					
TOTAL TAXABLE	17AT ITE	210,600					
-	-						
GRAND LIST VAL	-	2,106.00					
TAX RATE NAME	MUNICIPAL TAX	ES GRAND LIST =	TAXES	TAX RATE NAM		EDUCATION TAXES X RATE X GRANI	LIST = TAXES
VILL TAX	0.1805	x2,106.00=	380.13				
				tax rat	everse side for te calculation		
				Payments 1 08/15/20	D23 EDUCATI	ON STATE PAYMI	ENT
					/	TAX SUM Municipal + 1	Education
	TOTAL MUNIC	IPAL TAX	380.13	· /		TOTAL TAX	380.13
	NICIPAL STATE			4 /	/	TATE PAYMENT	
L I	MUNICIPAL NET			TURN WITH YO		NET TAX DUE	J

PAYMENT DUE	TAX YEAR					
08/15/2023	2023					
OWNER NAME						
HATFIELD STEVEN R - LIFE ESTATE						
PARCEL ID						
507-035-						
AMOUNT						
DUE						
AMOUNT						
PAID						

PAYABLE TO: MAIL TO:	AGE PO BC DHNSON	X	603		NSON			
TAX B			802-63	5-	2611	L		
PARCEL ID	BILL DAT	E TAX YEAR		-		_		
500-120.	09/20/202	3 2023						
Location: 152 H	RAILROAD ST					\bigcap	HOUSESITE TAX INFOR	MATION
Description: 1	.07 AC & DWI	L				SPAN	# 336-104-10216 SC	CL CODE:104
						TOTAL	PARCEL ACRES	1.07
	NARD-RUTH J						SITE VALUE	173,500
	NARD-RUTH A						SITE EDUCATION TAX	
-	RAILROAD S						SITE MUNICIPAL TAX	313.17
001							FOR INCOME TAX PUR	313.17 RPOSES
AS	SESSED VALU	JE						
REAL		194,000						
TOTAL TAXABLE	VALUE	194,000						
GRAND LIST VAL	JES	1,940.00						
TAX RATE NAME	MUNICIPAL TAX TAX RATE x	ES GRAND LIST =	TAXES	TAX	RATE	NAME	EDUCATION TAXES TAX RATE X GRAND	LIST = TAXES
VILL TAX	0.1805	x1,940.00=	350.1	7				
							se side for education alculation information.	
				1	08/1	nts 15/2023	EDUCATION STATE PAYMEN	т
				2		/ /	TAX SUMMA Municipal + Ec	
	TOTAL MUNIC	IPAL TAX	350.17	3		/ /	TOTAL TAX	350.17
MUN	ICIPAL STATE	PAYMENT		4		/ /	TOTAL STATE PAYMENT	
М	UNICIPAL NET	TAX DUE H THE STUB BE					TOTAL NET TAX DUE	

PAYMENT DUE	TAX YEAR						
08/15/2023	2023						
OWNER NAME							
HENNARD-RUTH JUSTIN							
PARCEL ID							
500-120-							
AMOUNT							
DUE							
AMOUNT							
PAID							

JOHNSON VT 05656 TAX BILL 802-635-2611 BILL DATE | TAX YEAR PARCEL ID 09/20/2023 2023 520-047. Location: MAP SLIDE 128 HOUSESITE TAX INFORMATION Description: 1.52 AC & DWL SPAN # 336-104-11796 SCL CODE: 104 1.52 TOTAL PARCEL ACRES HOUSESITE VALUE 204,300 OWNER HENNINGTON LARRY D HOUSESITE EDUCATION TAX HOWERY KATHRYN 285 RIVER ROAD WEST HOUSESITE MUNICIPAL TAX 368.76 JOHNSON VT 05656 HOUSESITE TOTAL TAX 368.76 FOR INCOME TAX PURPOSES ASSESSED VALUE REAL 204,300 204,300 TOTAL TAXABLE VALUE GRAND LIST VALUES 2,043.00 MUNICIPAL TAXES EDUCATION TAXES TAX RATE NAME TAX RATE x GRAND LIST = TAXES TAX RATE NAME TAX RATE x GRAND LIST = TAXES VILL TAX 368.76 0.1805 x2.043.00= See reverse side for education tax rate calculation information. Payments EDUCATION STATE PAYMENT 08/15/2023 1 2 TAX SUMMARY 1 1 Municipal + Education 3 1 / TOTAL TAX 368.76 TOTAL MUNICIPAL TAX 368.76 TOTAL STATE PAYMENT MUNICIPAL STATE PAYMENT MUNICIPAL NET TAX DUE TOTAL NET TAX DUE DETACH THE STUB BELOW AND RETURN WITH YOUR PAYMENT

VILLAGE OF JOHNSON

PO BOX 603

PAYABLE TO:

MAIL TO:

PAYMENT DUE	TAX YEAR				
08/15/2023	2023				
OWNER NAME					
HENNINGTON LARRY D					
PARCEL ID					
520-047-					
AMOUNT					
DUE					
AMOUNT					
PAID					

MAIL IU:		JO	HNSON V	/T 05656		
TAX B	ILL					
			802-63	5-2611		
PARCEL ID	BILL DATE	TAX YEAR				
00-260.	09/20/2023	2023				
Location: 608	RAILROAD ST				HOUSESITE TAX INFO	ORMATION
Description:	0.65 AC & MH			SPAN	# 336-104-10481	SCL CODE:104
				TOTAI	L PARCEL ACRES	0.65
	RMAN PERLEY - RMAN NANCY	· LIFE ESTAT	Έ		ESITE VALUE ESITE EDUCATION TAX	81,900
	8 RAILROAD ST	•			SITE MUNICIPAL TAX	147.83
JC	HNSON VT 056	56			SITE TOTAL TAX	147.83
				l	FOR INCOME TAX PU	
	ASSESSED VALUE					
	ASSESSED VALUE	81,900				
REAL TOTAL TAXABLE	VALUE	81,900 81,900				
REAL TOTAL TAXABLE	VALUE	81,900 81,900 81,900 819.00				
REAL TOTAL TAXABLE GRAND LIST VA	VALUE	81,900 81,900 819.00	TAXES	TAX RATE NAME	EDUCATION TAXES TAX RATE X GRANI) LIST = TAXES
REAL	VALUE LUES MUNICIPAL TAXES	81,900 81,900 819.00	TAXES 147.83	See rever tax rate c		D LIST = TAXES
TOTAL TAXABLE GRAND LIST VA	VALUE LUES MUNICIPAL TAXE TAX RATE X (81,900 81,900 819.00 S GRAND LIST =	147.83	See rever tax rate c Payments 1 08/15/2023	TAX RATE X GRANE se side for education alculation information. EDUCATION STATE PAYM	ENT
TOTAL TAXABLE GRAND LIST VA	VALUE LUES MUNICIPAL TAXE TAX RATE X (81,900 81,900 819.00 S GRAND LIST =	147.83	See rever tax rate c Payments	TAX RATE X GRANE se side for education alculation information.	ent Mary
TOTAL TAXABLE GRAND LIST VA	VALUE LUES MUNICIPAL TAXES TAX RATE X (0.1805	81,900 81,900 819.00 S GRAND LIST = x819.00=	147.83	See rever tax rate c Payments 1 08/15/2023	TAX RATE X GRAND se side for education alculation information. EDUCATION STATE PAYMI TAX SUM	ent Mary
REAL TOTAL TAXABLE GRAND LIST VA AX RATE NAME ILL TAX	VALUE LUES MUNICIPAL TAXE TAX RATE X (81,900 81,900 819.00 S SRAND LIST = x819.00= PAL TAX	147.83	See rever tax rate c Payments 1 08/15/2023 2 / /	TAX RATE X GRANE se side for education alculation information. EDUCATION STATE PAYMI TAX SUM Municipal + 1	ENT MARY Education

VILLAGE OF JOHNSON PO BOX 603

PAYABLE TO: MAIL TO:

PAYMENT DUE	TAX YEAR							
08/15/2023	2023							
OWNER NAME	-							
HERMAN PERLEY - LIFE ESTATE								
PARCEL ID								
500-260-								
AMOUNT	AMOUNT							
DUE								
AMOUNT								
PAID								

PAYABLE TO MAIL TO	:	JC JC	AGE PO BC DHNSON	X 60	3	NSON	
TAX	ВІЦГ		802-63	85-26	11		
PARCEL ID	BILL DATE	TAX YEAR	1				
134-100.	09/20/2023	2023					
Location: 15 Description:	2 KATY WIN E 1982 MH				SPAN	# 336-104-10343 SCL CODE	:104
	HESS CHARLES R 62 BERRY AVE MORRISVILLE VT	05661					
					l	FOR INCOME TAX PURPOSES	
	ASSESSED VALUE						
REAL		12,200					
TOTAL TAXABI	LE VALUE	12,200					
GRAND LIST V	ALUES	122.00					
	MUNICIPAL TAXES					EDUCATION TAXES	
TAX RATE NAME	TAX RATE x G	x122.00=	TAXES 22.03		See rever	TAX RATE x GRAND LIST =	TAXES
					ments 8/15/2023	EDUCATION STATE PAYMENT	
				2	/ /	TAX SUMMARY Municipal + Education	n
	TOTAL MUNICIE MUNICIPAL STATE E		22.02	2 2 4		TOTAL TAX TOTAL STATE PAYMENT	22.02
	MUNICIPAL NET 1			<u>г</u>	/ /	TOTAL NET TAX DUE	
	DETACH	THE STUB BE	LOW AND R	ETURN W	ITH YOUR	R PAYMENT)

PAYMENT DUE	TAX YEAR						
08/15/2023	2023						
OWNER NAME	·						
HESS CHARLES R							
PARCEL ID							
134-100-							
AMOUNT							
DUE							
AMOUNT							
PAID							

PAYABLE TO: MAIL TO:		JO	AGE (PO BO HNSON	X 603	}	NSON			
TAX B			802-63	5-261	.1				
PARCEL ID	BILL DATE	TAX YEAR							
131-030.	09/20/2023	2023							
Location: 126	KATY WIN RD								
Description: 1	.986 ZIMMER MI	I			SPAN	# 336-104	4-10055	SCL CODE:	104
	SS JR CHARLES BERRY AVE	R							
MO	RRISVILLE VT	05661							
						FOR II	NCOME TAX	PURPOSES	
A	SSESSED VALUE								
REAL		16,200							
TOTAL TAXABLE	VALUE -	16,200							
GRAND LIST VAI	JUES	162.00							
=	MUNICIPAL TAXE	3	I			ED	UCATION TAX	ES	\equiv
TAX RATE NAME	TAX RATE x (RAND LIST =	TAXES	TAX RATE	E NAME	TAX	RATE x GR	AND LIST =	TAXES
VILL TAX	0.1805	x162.00=	29.24	t Paym		se side for alculation i EDUCATIO		YMENT	
	TOTAL MUNICI NICIPAL STATE MUNICIPAL NET ?	PAYMENT	29.24	2 3 4	/ /	TOTAL ST.		Т	29.24

PAYMENT DUE	TAX YEAR								
08/15/2023	08/15/2023 2023								
OWNER NAME									
HESS JR CHARLES R									
PARCEL ID									
131-030-									
AMOUNT									
DUE	DUE								
AMOUNT									
PAID									

PAYABLE TO: MAIL TO:		VILLA JOH	PO BO			ISON	Γ		
TAX I	BILL	8	02-63	5-2611					
PARCEL ID	BILL DATI								
623-013.	09/20/202								
Location: WES	SCOM RD			(
		I PARK-1.77 AC	VILLAG				4-10257 ACRES	SCL COD	DE:104 20.45
5	IGHLAND HEIGH 1 LEPPER ROAD ORRISVILLE VT								
						FOR I	NCOME TAX	PURPOSES	
	ASSESSED VALU	Έ							$ \longrightarrow $
REAL		235,650							
TOTAL TAXABLI	E VALUE	235,650							
GRAND LIST VA	ALUES	2,356.50							
TAX RATE NAME	MUNICIPAL TAX TAX RATE x	ES GRAND LIST =	TAXES	TAX RATE N	AME		DUCATION TAX K RATE x GR	ES AND LIST =	TAXES
VILL TAX	0.1805	x2,356.50=	425.35						
							education information.		
				Paymen					

		1 47		
	-	1 08/15/2023	EDUCATION STATE PAYMENT	
	:	2 / /	TAX SUMMARY	
	_		Municipal + Education	n
TOTAL MUNICIPAL TAX	425.35	3 / /	TOTAL TAX	425.35
MUNICIPAL STATE PAYMENT			TOTAL STATE PAYMENT	
	1	ч / /	TOTAL NET TAX DUE	
MUNICIPAL NET TAX DUE			TOTAL NET TAX DUE	

DETACH THE STUB BELOW AND RETURN WITH YOUR PAYMENT

VILLAGE OF JOHNSON

PAYMENT DUE	TAX YEAR									
08/15/2023	2023									
OWNER NAME	NAME									
HIGHLAND HEIGHTS, INC										
PARCEL ID										
623-013-										
AMOUNT										
DUE	DUE									
AMOUNT										
PAID										

PAYABLE TO:

MAIL TO:

VILLAGE OF JOHNSON PO BOX 603

JOHNSON VT 05656

802-635-2611

TAX BILL

PARCEL ID	BILL DATE	TAX YEAR
105-060.	09/20/2023	2023

Location: 98 ST JOHNS ST Description: 0.18 AC & DWL & (IA 105-028 .48 AC

OWNER HILL CLIFTON & PAULETTE 98 ST JOHNS ST JOHNSON VT 05656

HOUSESITE TAX INFORMATION	N
SPAN # 336-104-10490 SCL COD	E:104
TOTAL PARCEL ACRES	0.18
HOUSESITE VALUE 14	48,400
HOUSESITE EDUCATION TAX	
HOUSESITE MUNICIPAL TAX	267.86
HOUSESITE TOTAL TAX	267.86
FOR INCOME TAX PURPOSES	

	ASSESSED VALU	JE								
REAL		148,400								
TOTAL TAXABL	-	148,400								
GRAND LIST V		1,484.00								
TAX RATE NAME	MUNICIPAL TAX TAX RATE x	KES K GRAND LIST =	TA	XES	TAX RATE NAME		DUCATIO X RATE	N TAXES x GRAND	LIST =	TAXES
VILL TAX	0.1805	x1,484.00=	26	67.86	See reverse tax rate ca Payments 1 08/15/2023	lculation	informat	tion. TE PAYME		
					2 / /	P	Munici		MARY Education	267.86
	TOTAL MUNIC		26	7.86	5	TOTAL S	-	AL TAX		267.00
M	MUNICIPAL STATE				4 / /	-				
	MUNICIPAL NET	TAX DUE				TOTAL	NET TA	AX DUE		

DETACH THE STUB BELOW AND RETURN WITH YOUR PAYMENT

PAYMENT DUE	TAX YEAR							
08/15/2023	2023							
OWNER NAME								
HILL CLIFTON & PAULETTE								
PARCEL ID	PARCEL ID							
105-060-								
AMOUNT								
DUE	DUE							
AMOUNT								
PAID								

PAYABLE TO:	VILLAGE OF JOHNSON
MAIL TO:	PO BOX 603
	JOHNSON VT 05656
TAX BILL	802-635-2611
PARCEL ID BILL	DATE TAX YEAR

09/20/2023 2023 105-073. Location: 115 ST JOHNS ST Description: .07 AC

OWNER HILL CLIFTON & PAULETTE 98 ST JOHNS ST JOHNSON VT 05656

SPAN # 336-104-10492 SCL CODE: 104 TOTAL PARCEL ACRES

0.07

FOR INCOME TAX PURPOSES

(ASSESSED VA	LUE					
REAL		28,700					
TOTAL	TAXABLE VALUE	28,700					
GRAND	LIST VALUES	287.00					
TAX RATE	MUNICIPAL 1 E NAME TAX RATE	AXES x GRAND LIST =	TAX	ES 1	AX RATE	NAME	EDUCATION TAXES TAX RATE x GRAND LIST = TAXES
VILL TAX	0.1805	x287.00=	5:	1.80			se side for education alculation information.
				1	Paymer . 08/1	n ts 5/2023	EDUCATION STATE PAYMENT
				2		/ /	TAX SUMMARY Municipal + Education TOTAL TAX 51.80
	TOTAL MUN MUNICIPAL STA MUNICIPAL N		51	. 80	:	/ /	TOTAL TAX 51.80 TOTAL STATE PAYMENT TOTAL NET TAX DUE
							раумент

PAYMENT DUE	TAX YEAR								
08/15/2023	2023								
OWNER NAME									
HILL CLIFTON & PAULETTE									
PARCEL ID									
105-073-									
AMOUNT									
DUE	DUE								
AMOUNT									
PAID									

PAYABLE T MAIL T TAX	0:		VIL	LAGE PO JOHNSO	BOX	603		NSON			
	БТΤ			802-	635-	2611	L				
PARCEL 1	D	BILL DAT	TE TAX YE	AR							
405-050.	(09/20/202	23 2023								
Location:	90 CLAY	HILL					\bigcap				
Descriptio	n: 1.35	5 AC, 2 D	WLS					# 336-104		SCL CODE	
OWNER	220 P	TRAVIS ONSBURY I EASANT S					TOTAL	PARCEL A	CRES		1.35
								FOR IN	COME TAX	PURPOSES	
	ASSE	SSED VAL	UE								
TOTAL TAXA	BLE VA	JIE	282,2								
GRAND LIST			2,822.								
		NICIPAL TA						 110:3	CATION TAX	7.5	
TAX RATE NAME			x GRAND LIST	= TAX	ES TAX	RATE	NAME		RATE X GR		TAXES
VILL TAX		0.1805	x2,822.00=	= 50	9.37	tax Paymer	c rate ca	se side for e alculation in EDUCATION	formation. STATE PA TAX SI	UMMARY	
		OTAL MUNIC		509	37		/ /	TOTAL STA	TOTAL TAX	-	509.37
		IPAL STATI			4		/ /		ET TAX DU		
		DETA	CH THE STUB	BELOW AND	RETUR	N WITH	H YOUR	PAYMENT			

PAYMENT DUE	TAX YEAR
08/15/2023	2023
OWNER NAME	•
HILL TRAVIS	
PARCEL ID	
405-050-	
AMOUNT	
DUE	
AMOUNT	
PAID	

PAYABLE 1 MAIL 1			VILLZ JC	AGE PO B DHNSON	OX (603		NSON	1		
IAA	ВТТ			802-6	35-2	2611					
PARCEL I	ID	BILL DATE	TAX YEAR								
410-055.	(09/20/2023	2023								
Location: Descriptio			E ST LS & MODULA	R				# 336-10 PARCEL)4-11544 ACRES	SCL COD	E:104 1.13
OWNER	220 P	TRAVIS ONSBURY RI EASANT SC						FOR I	NCOME TAX	PURPOSES	
	ASSE	SSED VALUE	2								
REAL		_	480,600								
TOTAL TAX	ABLE VAI	LUE	480,600								
GRAND LIST			4,806.00								
TAX RATE NAME		NICIPAL TAXE TAX RATE x (TAXE	S TAX	RATE NA	AME		DUCATION TAX X RATE x GI		TAXES
VILL TAX		0.1805	x4,806.00=	867.	1		rate ca : s /2023	alculation	education information.		
	MUNIC	OTAL MUNICI IPAL STATE ICIPAL NET	PAYMENT	867. :LOW AND	4	N WITH	/ / / / YOUR	TOTAL ST TOTAL		ТI	on 867.48

PAYMENT DUE	TAX YEAR				
08/15/2023	2023				
OWNER NAME					
HILL TRAVIS					
PARCEL ID					
410-055-					
AMOUNT					
DUE					
AMOUNT					
PAID					

PAYABLE TO:

MAIL TO:

VILLAGE OF JOHNSON PO BOX 603

JOHNSON VT 05656

TAX BILL

802-635-2611


PARCEL ID	BILL DATE	TAX	YEAR
212-040.	09/20/2023	2023	

Location: 26 LOG CABIN LN Description: 0.41 AC & LOG CABIN #4

OWNER HINTON JR CLARENCE G TOURANGEAU VANESSA A 26 LOG CABIN LANE JOHNSON VT 05656

(HOUSESITE TAX INFORMATION	1	
SPAN # 336-104-10945 SCL COD	E:104	
TOTAL PARCEL ACRES	0.41	
HOUSESITE VALUE	33,000	
HOUSESITE EDUCATION TAX		
HOUSESITE MUNICIPAL TAX	149.82	
HOUSESITE TOTAL TAX	149.82	
FOR INCOME TAX PURPOSES		

	ASSESSED VAL	JUE							
REAL		83,000							
TOTAL TAXABL	E VALUE	83,000							
GRAND LIST V.	ALUES	830.00							
	MUNICIPAL TA	XES			Е	DUCATIO	N TAXES		
TAX RATE NAME	TAX RATE	x GRAND LIST =	TAXES	TAX RATE NAME	TA	K RATE	x GRAND	LIST =	TAXES
VILL TAX	0.1805	x830.00=	149.82	2					
					se side for alculation				



PAYMENT DUE	TAX YEAR
08/15/2023	2023
OWNER NAME	
HINTON JR CLARENCE G	
PARCEL ID	
212-040-	
AMOUNT	
DUE	
AMOUNT	
PAID	

PAYABLE TO: MAIL TO:	J	PO BO	OF JC DX 603 VT 0565	6 6	
TAX BILL		802-63	35-2611		
PARCEL ID BII	L DATE TAX YEAR)			
	20/2023 2023	-			
Location: 93 LOWER M Description: 0.49 AC OWNER HOAG ROB PO BOX 3 JOHNSON	2 & GARAGE AMBULAN	ICE BLDG		PAN #336-104-10500 DTAL PARCEL ACRES	SCL CODE:104 0.49
				FOR INCOME TA	AX DIRDOSES
ASSESSE	D VALUE				
REAL	209,900				
TOTAL TAXABLE VALUE	209,900	-			
GRAND LIST VALUES	2,099.00				
	PAL TAXES			EDUCATION 1	
	RATE x GRAND LIST = .1805 x2,099.00=	TAXES 378.8		ME TAX RATE x	GRAND LIST = TAXES
			tax ra Payments 1 08/15/2	EDUCATION STATE	
MUNICIPAL	MUNICIPAL TAX STATE PAYMENT AL NET TAX DUE DETACH THE STUB B	378.8 ELOW AND R	7 4 ,	TOTAL TOTAL TOTAL STATE PAYM TOTAL NET TAX	IENT

PAYMENT DUE	TAX YEAR
08/15/2023	2023
OWNER NAME	-
HOAG ROBERT	
PARCEL ID	
600-077-	
AMOUNT	
DUE	
AMOUNT	
PAID	

PAYABLE TO:

581

MAIL TO:

VILLAGE OF JOHNSON PO BOX 603

JOHNSON VT 05656

802-635-2611

TAX BILL


PARCEL ID	BILL DATE	TAX YEAR
030.	09/20/2023	2023

Location: 66 STILL RD Description: 0.7 AC & DWL

OWNER HOPKINS EDWARD & JENA GOULD 66 STILL RD JOHNSON VT 05656

HOUSESITE TAX INFORMATION	N
SPAN # 336-104-11344 SCL COD	E:104
TOTAL PARCEL ACRES	0.70
HOUSESITE VALUE 1	53,500
HOUSESITE EDUCATION TAX	
HOUSESITE MUNICIPAL TAX	277.07
HOUSESITE TOTAL TAX	277.07
FOR INCOME TAX PURPOSES	

ASSESSED	O VALUE							
REAL	153,500							
TOTAL TAXABLE VALUE	153,500							
GRAND LIST VALUES	1,535.00							
MUNICIP	AL TAXES			EDU	CATION	TAXES		
TAX RATE NAME TAX R.	ATE x GRAND LIST =	TAXES	TAX RATE NAME	TAX I	RATE :	x GRAND LIS	ST =	TAXES
VILL TAX 0.	1805 x1,535.00=	277.0	7					
				erse side for e calculation in				



PAYMENT DUE	TAX YEAR									
08/15/2023	2023									
OWNER NAME	•									
HOPKINS EDWARD & JENA GOULD										
PARCEL ID										
581-030-										
AMOUNT										
DUE										
AMOUNT										
PAID										

PAYABLE T MAIL T TAX			PO BO DHNSON	XC VT	603 056	556	NSON				
			802-63	35-3	2611	_					
PARCEL I	D BILL I	DATE TAX YEAR									
131-155.	09/20/2	2023 2023									
Location:	253 KATY WIN	RD				\bigcap					
Descriptio	n: 1976 NEWPC	DRT MH				SPAN	# 336-104	-10975	SCL (CODE: 1	04
OWNER	ISBISTER RO PO BOX 240	XANNE									
	JOHNSON VT	05656									
							FOR IN	ICOME T	AX PURPOS	ES	
	ASSESSED V	ALUE									
REAL		8,400									
TOTAL TAXA	BLE VALUE	8,400									
GRAND LIST	VALUES	84.00									
	MUNICIPAL	TAXES	•				EDU	JCATION	TAXES		\equiv
TAX RATE NAME		x GRAND LIST =	TAXES	—	RATE	NAME	TAX	RATE x	GRAND LIST	=	TAXES
VILL TAX	0.180	5 x84.00=	15.1	6	tax Paymer	rate ca	se side for e alculation in EDUCATION	nformatio N STATE	n.		
				3		/ /	Mu		al + Educa	ition	15.16
		NICIPAL TAX	15.1	6			TOTAL STA	-			
	MUNICIPAL ST MUNICIPAL	ATE PAYMENT NET TAX DUE		4		/ /	TOTAL N				
		TACH THE STUB BE	TOW AND R	ICTITIRI	и мтт	I YOUR					
	DE					1 10010	1711111111111				

PAYMENT DUE	TAX YEAR								
08/15/2023	2023								
OWNER NAME									
ISBISTER ROXANNE									
PARCEL ID									
131-155-									
AMOUNT									
DUE									
AMOUNT									
PAID									

PAYABLE TO: MAIL TO:		JO JO	AGE (PO BO PHNSON	X 60	3	NSON		
TAX I	BILL		802-63	5-26	11			
PARCEL ID	BILL DAT		002 00	5 10				
600-040.	09/20/20:							
1	0.14 AC & CO VENNA RAE TAT 159 FOOTBROO	DMM BLDG RO L3C K ROAD				# 336-104-10: PARCEL ACRE		DE:104 0.14
J	OHNSON VT 0	5656						
						FOR INCOM	E TAX PURPOSES	3
	ASSESSED VAL	UE						
REAL		152,100						
TOTAL TAXABL		152,100						
GRAND LIST VI	MUNICIPAL TA					FDUCATT	ON TAXES	
TAX RATE NAME		x GRAND LIST =	TAXES	TAX RAT	E NAME		x GRAND LIST =	TAXES
VILL TAX	0.1805	x1,521.00=	274.54	Pay		Munic	ation. ATE PAYMENT TAX SUMMARY ipal + Educat.	
	TOTAL MUNI	-	274.54	-	/ /	TOT TOTAL STATE P	AL TAX	274.54
ŀ	MUNICIPAL STAT			4	/ /	TOTAL NET 1		
		CH THE STUB BE	low and <u>re</u>	TURN W	ITH YOUR)

PAYMENT DUE	TAX YEAR								
08/15/2023	2023								
OWNER NAME									
JENNA RAE TATRO L3C									
PARCEL ID									
600-040-									
AMOUNT									
DUE									
AMOUNT									
PAID									

PAYABLE T MAIL T	0:	-		LAGE PO E JOHNSON	SOX	603		NSON	1				
TAX	BTT			802-6	35-	261	1						
PARCEL I	D	BILL DAT	TE TAX YEAR	रो									
420-010.		09/20/202	23 2023	_									
Location: 1	14 MACF	K MUDGETI	DR				\bigcap						
Description								# 336-10			SCL COD	0.91	
OWNER		RENTAL											
		FOOTE BR ON VT 0											
	001110	011 11 0	5050										
							L	FOR I	INCOME	TAX P	URPOSES		
	ASSE	SSED VAL	UE										
REAL			130,50	0									
TOTAL TAXA	BLE VA	LUE	130,50	0									
GRAND LIST	VALUES	5	1,305.0	0									
	-	NICIPAL TA							DUCATIO				5
TAX RATE NAME			x GRAND LIST =			RATE	NAME	TA	X RATE	x GRAN	D LIST =	TAX	ES
VILL TAX		0.1805	x1,305.00=	235	.55 1 2	ta: Payme	x rate c	se side for alculation EDUCATIO	informat ON STAT	TE PAYN	MARY		
					3		/ /	-			Educati		
	T	TAL MUNI	CIPAL TAX	235.			/ /		-	L TAX		235.	.55
		IPAL STAT			4		/ /	TOTAL S					
	MUN	ICIPAL NE							NET TA	X DUE			
		DETA	CH THE STUB	BELOW AND	RETUR	N WIT	H YOUR	PAYMENT					

PAYMENT DUE	TAX YEAR								
08/15/2023	2023								
OWNER NAME									
JENNA RENTAL LLC	JENNA RENTAL LLC								
PARCEL ID									
420-010-									
AMOUNT									
DUE									
AMOUNT									
PAID									

PAYABLE 1 MAIL 1 TAX		.	VILL.	PO E DHNSON	OX (VT	603 056	556	NSON	1			
			·	802-6	35-2	2611	-					
PARCEL	ID	BILL DATE	TAX YEAR)								
600-104.		09/20/2023	2023	J								
Location:	136 LO	WER MAIN W					\bigcap					
Descriptio	on: 0.2	5 AC & DWL						# 336-10			SCL COD	0.25
OWNER		SON MARIA										
	118 I	OWER MAIN	ST									
	JOHNS	SON VT 056	556									
							\square	FOR 1	INCOME	TAX I	VRPOSES	
(ASSI	ESSED VALUI	3						•			
REAL			46,000									
TOTAL TAX	ABLE VA	LUE _	46,000	-								
GRAND LIST	r value	S	460.00									
		NICIPAL TAXE							DUCATIO			
TAX RATE NAME	5	0.1805	GRAND LIST = x460.00=	TAXE 83.		RATE	NAME	TA	X RATE	x GRAN	ID LIST =	TAXES
								se side for alculation				
					1	08/1	nts 5/2023	EDUCATI	ON STAT	TE PAYI	IENT	
					2		/ /		Munici		MMARY Educati	
	Т	OTAL MUNICI	PAL TAX	83.	-		/ /		-	L TAX		83.03
		IPAL STATE			4		/ /	TOTAL S				
l	MUN	ICIPAL NET							NET TA	X DUE		J
		DETACH	I THE STUB BE	SLOW AND	RETUR	N WITH	I YOUR	PAYMENT				

PAYMENT DUE	TAX YEAR									
08/15/2023	2023									
OWNER NAME										
JENNISON MARIA D	JENNISON MARIA D									
PARCEL ID										
600-104-										
AMOUNT										
DUE										
AMOUNT										
PAID										

PAYABLE TO: MAIL TO: VILLAGE OF JOHNSON PO BOX 603

JOHNSON VT 05656

802-635-2611

TAX BILL

PARCEL ID	BILL DATE	TAX YEAR
600-100.	09/20/2023	2023

Location: 118 LOWER MAIN W Description: 0.22 AC & DWL/4 APTS

OWNER JENNISON WILLIAM H 118 LOWER MAIN W JOHNSON VT 05656

HOUSESITE TAX INFORMATION	
SPAN # 336-104-10546 SCL CODE: 104	
TOTAL PARCEL ACRES 0.22	
HOUSESITE VALUE 179,800	
HOUSESITE EDUCATION TAX	
HOUSESITE MUNICIPAL TAX 324.54	
HOUSESITE TOTAL TAX 324.54	
FOR INCOME TAX PURPOSES	

TOTAL NET TAX DUE

	ASSESSED VA	LUE								
REAL		326,800								
	TAXABLE VALUE	326,800								
GRAND	LIST VALUES	3,268.00								
	MUNICIPAL 1	AXES				E	DUCATIO	N TAXES		
TAX RATE	E NAME TAX RATE	x GRAND LIST =	TAX	ES T.	AX RATE NAME	TA	K RATE	x GRAND I	LIST =	TAXES
VILL TAX	0.1805	x3,268.00=	589	9.87	See revers tax rate ca	se side for alculation				
				1	Payments 08/15/2023	EDUCATIO	ON STAT	re paymen	T	
				2	/ /	ľ	ſunici		ARY lucation	
	TOTAL MUN	ICIPAL TAX	589		/ /		TOTA	L TAX		589.87
	MUNICIPAL STA	TE PAYMENT		4	/ /	TOTAL ST	FATE PA	AYMENT		

DETACH THE STUB BELOW AND RETURN WITH YOUR PAYMENT

VILLAGE OF JOHNSON

MUNICIPAL NET TAX DUE

PAYMENT DUE	TAX YEAR								
08/15/2023	2023								
OWNER NAME									
JENNISON WILLIAM H									
PARCEL ID									
600-100-									
AMOUNT									
DUE									
AMOUNT									
PAID									

		JO	HNSON	I VT 05	656		
TAX BI	LL		802-6	35-261	1		
PARCEL ID	BILL DATE	TAX YEAR					
14-015.	09/20/2023	2023					
Location: 15 GIH Description: 2.3	8 AC & BLDG	A & IA 414	1-033/4	14-051		# 336-104-1114 PARCEL ACRES	9 SCL CODE:104 2.38
C/O 41 O	SON COMMUNI ALLIANCE PROL LD PUMP ROAI CHO VT 0540	OPERTY MGMI D	INC			FOR INCOME '	TAX PURPOSES
ASS	ESSED VALUE						
REAL SPECIAL EXEMPTIC	DN	1,057,400				-	
TOTAL TAXABLE VA		1,057,400					
M	UNICIPAL TAXES TAX RATE x G		I	S TAX RATE	NAME	EDUCATION	TAXES x GRAND LIST = TAXES
ILL TAX		x10,574.00=	1,908.	.61 S ta Payme	See revers	se side for educatio alculation informati EDUCATION STATE TA Municip	n on. E PAYMENT X SUMMARY al + Education
	TOTAL MUNICIP CIPAL STATE P		1,908.	-		TOTAL TOTAL STATE PAY	• • • • • • •
MUN	NICIPAL NET T	AX DUE THE STUB BE				TOTAL NET TAX	K DUE

VILLAGE OF JOHNSON PO BOX 603

PAYABLE TO: MAIL TO:

PAYMENT DUE	TAX YEAR								
08/15/2023	2023								
OWNER NAME									
JOHNSON COMMUNITY HLP									
PARCEL ID									
414-015-									
AMOUNT									
DUE									
AMOUNT									
PAID									

PAYABLE	<i>TO:</i>	VILLAGE OF JOHNSON
MAIL	<i>TO:</i>	PO BOX 603
		JOHNSON VT 05656

TAX BILL

802-635-2611

PARCEL ID	BILL DATE	TAX YEAR
420-025.	09/20/2023	2023

Location: 71 MACK MUDGETT DR Description: 0.88 AC & DUPLEX

OWNER JOHNSON COMMUNITY HLP C/O ALLIANCE PROPERTY MGMT INC 41 OLD PUMP ROAD JERICHO VT 05465

SPAN # 336-104-10631 SCL CODE: 104 TOTAL PARCEL ACRES

0.88

FOR INCOME TAX PURPOSES

ASSESSED VAL	LUE	
REAL	57,500	
SPECIAL EXEMPTION		-
TOTAL TAXABLE VALUE	57,500	
GRAND LIST VALUES	575.00	

(MUNICIPAL TAXES		EDUCATION TAXES				
TAX RATE NAME	TAX RATE x GRAND	LIST = TAXES	TAX	RATE NAME	TAX RATE	x GRAND LIST =	TAXES
VILL TAX	0.1805 x57	5.00= 103.79					
					se side for education alculation informat		
				Payments	1		
			1	08/15/2023	EDUCATION STAT	E PAYMENT	
			2	/ /	T2	AX SUMMARY	
					Municip	oal + Education	
			3	/ /	TOTA	L TAX	103.79
	TOTAL MUNICIPAL TA				TOTAL STATE PA		
	MUNICIPAL STATE PAYME	1T	4	/ /	IOTAL STATE PA	IMENI	
	MUNICIPAL NET TAX DU	JE			TOTAL NET TA	X DUE	
	DETACH THE	STUB BELOW AND RE	TUR	N WITH YOUR	PAYMENT		

PAYMENT DUE	TAX YEAR								
08/15/2023	2023								
OWNER NAME									
JOHNSON COMMUNITY HLP									
PARCEL ID									
420-025-									
AMOUNT									
DUE									
AMOUNT									
PAID									

PAYABLE	TO:	

MAIL TO:

VILLAGE OF JOHNSON PO BOX 603

JOHNSON VT 05656

TAX BILL

802-635-2611

PARCEL ID	BILL DATE	TAX YEAR
600-152.	09/20/2023	2023

Location: 334 LOWER MAIN W Description: 0.72 AC & DUPLEX

OWNER JOHNSON COMMUNITY HLP C/O ALLIANCE PROPERTY MGMT INC 41 OLD PUMP RD JERICHO VT 05465

SPAN # 336-104-10630 SCL CODE: 104 TOTAL PARCEL ACRES

0.72

FOR INCOME TAX PURPOSES

ASSESSED VA	LUE		
REAL	68,600		
SPECIAL EXEMPTION		-	
TOTAL TAXABLE VALUE	68,600		
GRAND LIST VALUES	686.00		
MUNICIPAL T	AXES	EDUCATION TAXES	

TAX	RATE	NAME	TAX RATE	x GRAND LIST	= TAXES	TAX	RATE NAME	TAX RA	TE	x GRAND I	LIST =	TAXES
VILL	TAX		0.1805	x686.00=	123.82							
							_					
								se side for edu alculation info				
						<u> </u>	Payments	1				
						1	08/15/2023	EDUCATION S	STATI	E PAYMEN	Т	
						2	/ /		TA	X SUMMA	RY	
								Muni	icip	al + Ed	lucation	1
				ICIPAL TAX	123.82	3	/ /	Т	'OTAI	L TAX		123.82
				TE PAYMENT	123.02			TOTAL STATE	E PAS	YMENT		
			-			4	/ /	TOTAL NET	י יי יי	שוות א		
		MU		ET TAX DUE		I			1A2	V DOF		
			D) 24	CACH THE STUB	BELOW AND RE	TUR	N WITH YOUR	PAYMENT				

PAYMENT DUE	TAX YEAR
08/15/2023	2023
OWNER NAME	•
JOHNSON COMMUNITY HLP	
PARCEL ID	
600-152-	
AMOUNT	
DUE	
AMOUNT	
PAID	

PAYABLE TO:

MAIL TO:

VILLAGE OF JOHNSON PO BOX 603

JOHNSON VT 05656

TAX BILL

802-635-2611

PARCEL ID	BILL DATE	TAX	YEAR
105-045.	09/20/2023	2023	

Location: 69 ST JOHNS ST Description: 1.9 AC & 20 APT BLDG

OWNER JOHNSON HOUSING ASSOC LTD PRTN 247 COMMERCIAL ST ROCKPORT ME 04856

SPAN # 336-104-10566 SCL CODE: 104 TOTAL PARCEL ACRES

1.90

FOR INCOME TAX PURPOSES

	ASSESSED VA	LUE								
REAL		1,237,200								
SPECIAL EXEM	PTION						_			
TOTAL TAXABLI	E VALUE	1,237,200								
GRAND LIST VA	ALUES	12,372.00								
	MUNICIPAL T							ON TAXES		
TAX RATE NAME	TAX RATE	x GRAND LIST =	TAX	ES TAX	RATE NAME	TA	X RATE	x GRAND	LIST =	TAXES
VILL TAX	0.1805	x12,372.00=	2,233	3.15		se side for alculation				
				1	Payments 08/15/2023	EDUCATIO	ON STA	TE PAYME	NT	
				2	/ /			TAX SUMM lpal + E		n
	TOTAL MUNI	CTPAL TAX	2,233	.15	/ /		TOT	AL TAX		2,233.15
м	UNICIPAL STAT	-	2,235	4		TOTAL S	TATE P	AYMENT		
	MUNICIPAL NE	T TAX DUE			/ /	TOTAL	NET T.	AX DUE		

DETACH THE STUB BELOW AND RETURN WITH YOUR PAYMENT

PAYMENT DUE	TAX YEAR							
08/15/2023	2023							
OWNER NAME	IAME							
JOHNSON HOUSING ASSOC LTD PRTN	JOHNSON HOUSING ASSOC LTD PRTN							
PARCEL ID	PARCEL ID							
105-045-	105-045-							
AMOUNT								
DUE								
AMOUNT								
PAID								

PAYABLE TO:

MAIL TO:

VILLAGE OF JOHNSON PO BOX 603

JOHNSON VT 05656

TAX BILL

802-635-2611

PARCEL ID	BILL DATE	TAX YEAR)
200-040.	09/20/2023	2023	J

Location: 86 VT RTE 100C Description: 0.31 AC/ 7 APT BLDG

OWNER JOHNSON VILLAGE APARTMENTS LLC PO BOX 337 JOHNSON VT 05656

SPAN # 336-104-10298 SCL CODE: 104 TOTAL PARCEL ACRES

0.31

FOR INCOME TAX PURPOSES

ASSESSED VALUE		
REAL 252,000		
TOTAL TAXABLE VALUE 252,000		
GRAND LIST VALUES 2,520.00		
MUNICIPAL TAXES		EDUCATION TAXES
TAX RATE NAME TAX RATE x GRAND LIST =	TAXE	XES TAX RATE NAME TAX RATE x GRAND LIST = TAXES
VILL TAX 0.1805 x2,520.00=	454	4.86 See reverse side for education tax rate calculation information.
		Payments 1 08/15/2023 EDUCATION STATE PAYMENT
		2 / / TAX SUMMARY Municipal + Education
TOTAL MUNICIPAL TAX MUNICIPAL STATE PAYMENT	454.	H.86 4 / / TOTAL TAX 454.86 4 / / TOTAL STATE PAYMENT
MUNICIPAL NET TAX DUE	_	TOTAL NET TAX DUE

PAYMENT DUE	TAX YEAR							
08/15/2023	2023							
OWNER NAME								
JOHNSON VILLAGE APARTMENTS LLC								
PARCEL ID								
200-040-								
AMOUNT								
DUE	E							
AMOUNT								
PAID								

PAYABLE 1 MAIL 1			VILL.	AGE PO B DHNSON	OX 6	503		ISON
				802-6	35-2	2611		
PARCEL	ID	BILL DATE	TAX YEAR)				
600-221.	(09/20/2023	2023					
Location: Descriptic			RE83 AC	VILLAGE				# 336-104-10136 SCL CODE: 104 PARCEL ACRES 0.95
OWNER		Y ASSOCIAT	ES					
		X 671 LBANS VT	05478					
	51 . A		03470					FOR INCOME TAX PURPOSES
	ASSE	SSED VALUE						
REAL			984,800					
TOTAL TAX	ABLE VA	LUE –	984,800	-				
GRAND LIST	C VALUES	5	9,848.00					
TAX RATE NAME		NICIPAL TAXE TAX RATE x (TAXE	5 TAX	RATE NAM	E	EDUCATION TAXES TAX RATE x GRAND LIST = TAXES
VILL TAX		0.1805	x9,848.00=	1,777.				
								e side for education lculation information.
						Payments 08/15/20	0.0.2	EDUCATION STATE PAYMENT
					1	08/15/20	023	
					2	/	/	TAX SUMMARY Municipal + Education
	т	OTAL MUNICI	PAL TAX	1,777.5	3	/	/	TOTAL TAX 1,777.56
		IPAL STATE			4	/	/	TOTAL STATE PAYMENT
	MUN	ICIPAL NET						TOTAL NET TAX DUE
		DETACH	THE STUB B	LOW AND	RETURN	WITH Y	OUR	PAYMENT

PAYMENT DUE	TAX YEAR						
08/15/2023	2023						
OWNER NAME							
JOLLEY ASSOCIATES							
PARCEL ID							
600-221-							
AMOUNT							
DUE							
AMOUNT							
PAID							

PAYABLE I MAIL I TAX	'0 :	11	VILL.	PO E DHNSON	OX (VT	603 056		NSON			
				802-6	35-	2611					
PARCEL 1	D	BILL DATI	E TAX YEAR)							
134-010.		09/20/202	3 2023	J							
Location:	16 KAT	Y WIN E				(
Descriptio	n: 198	8 DEROSE A	AMHERST MH			5	SPAN	# 336-104-1	L0364	SCL CODE: 1	L04
OWNER	16 K#	JESSICA ATY WIN E									
	JOHNS	SON VT 05	656								
						l		FOR INCO	ME TAX	PURPOSES	
(ASSI	ESSED VALU	IE								
REAL			12,200								
TOTAL TAXA	BLE VA	LUE	12,200	-							
GRAND LIST	VALUE	S	122.00								
		JNICIPAL TAX							TION TAXE		
TAX RATE NAME			GRAND LIST =	TAXE		RATE N	AME	TAX RA	TE x GRA	ND LIST =	TAXES
VILL TAX		0.1805	x122.00=	22.	1 2		rate ca . s /2023 / /	e side for edu alculation info EDUCATION S	STATE PAY TAX SU		
	Т	OTAL MUNIC	IPAL TAX	22.	3 02		/ /	т	OTAL TAX		22.02
		IPAL STATE			4		/ /	TOTAL STATE	E PAYMENT	•	
	MUN	ICIPAL NET	TAX DUE				. ,	TOTAL NET	TAX DUE	:	
		DETAC	H THE STUB BE	LOW AND	RETUR	N WITH	YOUR	PAYMENT			

PAYMENT DUE	TAX YEAR
08/15/2023	2023
OWNER NAME	·
JONES JESSICA	
PARCEL ID	
134-010-	
AMOUNT	
DUE	
AMOUNT	
PAID	

VILLAGE OF JOHNSON PO BOX 603 PAYABLE TO: MAIL TO:

JOHNSON VT 05656

802-635-2611

TAX BILL

PARCEL ID	BILL DATE	TAX	YEAR
628-140.	09/20/2023	2023	

Location: 178 WEST HIGHLAND DR Description: 1998 FAIRMONT MH

OWNER K A HARVEY MANUFACTURED HOUSING 270-2 HARREL ST MORRISVILLE VT 05661

SPAN # 336-104-11183 SCL CODE: 104

FOR INCOME TAX PURPOSES

		ASSESSED VA	LUE								
GRAND LIST VALUES 273.00 MUNICIPAL TAXES EDUCATION TAXES TAX RATE x GRAND LIST = TAXES EDUCATION TAXES VILL TAX 0.1805 x273.00= 49.28 See reverse side for education tax rate calculation information. Payments EDUCATION STATE PAYMENT 2 / / TAX SUMMARY MUNICIPAL TAX 49.28 3 / TOTAL MUNICIPAL TAX 49.28 3 / MUNICIPAL STATE PAYMENT 49.28 4 /	REAL		27,300								
MUNICIPAL TAXES EDUCATION TAXES TAX RATE NAME TAX RATE x GRAND LIST = TAXES VILL TAX 0.1805 x273.00= 49.28 See reverse side for education tax rate calculation information. See reverse side for education tax rate calculation information. Payments 1 08/15/2023 EDUCATION STATE PAYMENT TOTAL MUNICIPAL TAX 49.28 3 / MUNICIPAL STATE PAYMENT 49.28 3 /	-	-									
TAX RATE TAX RATE x GRAND LIST = TAXES TAX RATE TAX RATE x GRAND LIST = TAXES VILL TAX 0.1805 x273.00= 49.28 See reverse side for education information. See reverse side for education information. Image: Comparison of the comparison of th	GRAND LIST	VALUES	273.00								
VILL TAX 0.1805 x273.00= 49.28 See reverse side for education tax rate calculation information. Payments 1 08/15/2023 EDUCATION STATE PAYMENT 2 / / TAX SUMMARY Municipal + Education TOTAL MUNICIPAL TAX 49.28 4 / / TOTAL STATE PAYMENT 4 / / TOTAL STATE PAYMENT 4 / / TOTAL STATE PAYMENT		MUNICIPAL T	AXES				1	EDUCATIO	N TAXES		
See reverse side for education tax rate calculation information. Payments 1 08/15/2023 EDUCATION STATE PAYMENT 2 / / 3 / / TOTAL MUNICIPAL TAX 49.28 4 / / 4 / /	TAX RATE NAME	TAX RATE	x GRAND LIST =	TAXES	TAX R	ATE NAME	TA	X RATE	x GRAND	LIST =	TAXES
TOTAL MUNICIPAL TAX 49.28 3 / / Municipal + Education MUNICIPAL STATE PAYMENT 4 / / TOTAL STATE PAYMENT 49.28	VILL TAX	0.1805	x273.00=	49.2		tax rate ca	alculation	informat	ion.	NT	
TOTAL MUNICIPAL TAX 49.28 TOTAL TAX 49.28 MUNICIPAL STATE PAYMENT 49.28 49.28 TOTAL STATE PAYMENT 49.28								Munici	pal + E		
MUNICIPAL NET TAX DUE		MUNICIPAL STA	TE PAYMENT	49.2	8	/ /	-	TATE PA	YMENT		49.28
	l	MUNICIPAL N	ET TAX DUE				TOTAL	NET TA	X DUE		

PAYMENT DUE	TAX YEAR					
08/15/2023	2023					
OWNER NAME						
K A HARVEY MANUFACTURED HOUSING						
PARCEL ID						
628-140-	628-140-					
AMOUNT						
DUE						
AMOUNT						
PAID						

PAYABLE	TO:	

MAIL TO:

VILLAGE OF JOHNSON PO BOX 603

JOHNSON VT 05656

TAX BILL

802-635-2611

PARCEL ID	BILL DATE	TAX YEAR
600-203.	09/20/2023	2023

Location: 599 LOWER MAIN W Description: AC

OWNER K A HARVEY MANUFACTURED HOUSING INC 270-2 HARREL ST MORRISVILLE VT 05661

SPAN # 336-104-10039 SCL CODE: 104 TOTAL PARCEL ACRES

0.24

FOR INCOME TAX PURPOSES

		ASSESSED VA	LUE									
REAL			32,200									
		LE VALUE	32,200									
GRAND	LIST	VALUES	322.00									
		MUNICIPAL T							EDUCATIO			
TAX RATE	NAME	TAX RATE	x GRAND LIST =	TAX	CES	TAX	RATE NAME		TAX RATE	x GRAND	LIST =	TAXES
VILL TAX		0.1805	x322.00=	5	8.12				for educat on informa			
					ľ		Payments					
						1	08/15/202	3 EDUCA	TION STA	TE PAYME	ENT	
						2	/	/		AX SUMN. pal + B	MARY Educatio	on
			ICIPAL TAX	58	3.12	3	/	, 	TOT	AL TAX		58.12
		MUNICIPAL STA	TE PAYMENT		ľ	4	/	/ TOTAL	STATE P	AYMEN'I'		
		MUNICIPAL N	ET TAX DUE					TOT	AL NET T	AX DUE		
			ACH THE STILL BE		יסס ו							

	PAYMENT DUE	TAX YEAR				
	08/15/2023	2023				
OWNER NAME						
K A HARVEY MANUFACTURED HOUSING INC						
PARCEL	ID					
600-203	600-203-					
AMOUNT						
DUE	DUE					
AMOUNT	AMOUNT					
PAID						

PAYABLE TO:	VILLAGE OF JOHNSON
MAIL TO:	PO BOX 603

JOHNSON VT 05656

TAX BILL

802-635	-2611
---------	-------

TAX	BILL DATE	PARCEL ID
2023	09/20/2023	615-024.
2023	09/20/2023	615-024.

Location: 48 PARK ST Description: 1990 DEROSE MH

OWNER K A HARVEY MANUFACTURED HOUSING INC 270-2 HARREL ST MORRISVILLE VT 05661

SPAN # 336-104-11206 SCL CODE: 104

FOR INCOME TAX PURPOSES

		ASSESSED VA	LUE										
REAL			15,300										
TOTAL	TAXA	BLE VALUE	15,300										
GRAND	LIST	VALUES	153.00										
		MUNICIPAL T	AXES					E	DUCATIO	ON TAXES			
TAX RATE	NAME	TAX RATE	x GRAND LIST =	TA	XES	TAX	RATE NAME	TAX	K RATE	x GRANI	LIST	=	TAXES
VILL TAX		0.1805	x153.00=	2	27.62			se side for alculation					
						1	Payments 08/15/2023	EDUCATIO	ON STA	TE PAYM	ENT		
						2	/ /	h	ſunici	AX SUM pal +		ition	
		MUNICIPAL STA		2	7.62	4		TOTAL ST	TATE P				27.62
l		MUNICIPAL N	ET TAX DUE					TOTAL	NET T.	AX DUE			

DETACH THE STUB BELOW AND RETURN WITH YOUR PAYMENT

PAYMENT DUE	TAX YEAR						
08/15/2023	2023						
OWNER NAME	OWNER NAME						
K A HARVEY MANUFACTURED HOUSING INC							
PARCEL ID							
615-024-	615-024-						
AMOUNT							
DUE	UE						
AMOUNT	MOUNT						
PAID							

PAYABLE	<i>TO:</i>	VILLAGE OF JOHNSON
MAIL	<i>TO:</i>	PO BOX 603

JOHNSON VT 05656

TAX BILL

615-105.

PARCEL ID	BILL DATE	TAX	Y

802-635-2611

L ID	BILL DATE	TAX	YEAR
	09/20/2023	2023	

Location: 147 PARK ST Description: 1986 KENILWORTH MH

KA HARVEYS MANUFACTURED HOUSING INC OWNER 270-2 HARRELL ST MORRISVILLE VT 05661

SPAN # 336-104-11055 SCL CODE: 104

FOR INCOME TAX PURPOSES

ASSESSED VALUE		
REAL 11,500		
TOTAL TAXABLE VALUE 11,500		
GRAND LIST VALUES 115.00		
MUNICIPAL TAXES		EDUCATION TAXES
TAX RATE NAME TAX RATE x GRAND LIST =	TAX	XES TAX RATE NAME TAX RATE x GRAND LIST = TAXES
VILL TAX 0.1805 x115.00=	20	20.76 See reverse side for education tax rate calculation information.
		Payments
		1 08/15/2023 EDUCATION STATE PAYMENT
		2 / / TAX SUMMARY Municipal + Education
TOTAL MUNICIPAL TAX MUNICIPAL STATE PAYMENT	20	3 / TOTAL TAX 20.76 4 / / TOTAL STATE PAYMENT 20.76
MUNICIPAL NET TAX DUE		TOTAL NET TAX DUE

DETACH THE STUB BELOW AND RETURN WITH YOUR PAYMENT

PAYMENT DUE	TAX YEAR						
08/15/2023	2023						
OWNER NAME							
KA HARVEYS MANUFACTURED HOUSING I	KA HARVEYS MANUFACTURED HOUSING INC						
PARCEL ID							
615-105-							
AMOUNT							
DUE							
AMOUNT							
PAID							

PAYABLE TO:

MAIL TO:

VILLAGE OF JOHNSON PO BOX 603

JOHNSON VT 05656

TAX BILL

8	0	2-	6	3	5	-	2	6	1	1	
---	---	----	---	---	---	---	---	---	---	---	--


PARCEL ID	BILL DATE	TAX '	YEAR
604-125.	09/20/2023	2023	

Location: 525 GOULD HILL Description: 0.7 AC & DW

OWNER KILBURN LOUIS & DONNA M 525 GOULD HILL JOHNSON VT 05656

(HOUSESITE TAX INFORMATION	1
SPAN # 336-104-10797 SCL COD	E:104
TOTAL PARCEL ACRES	0.70
HOUSESITE VALUE 13	30,100
HOUSESITE EDUCATION TAX	
HOUSESITE MUNICIPAL TAX	234.83
HOUSESITE TOTAL TAX	234.83
FOR INCOME TAX PURPOSES	

	A	SSESSED VA	LUE							
REAL			130,100							
TOTAL	TAXABLE	VALUE	130,100							
GRAND	LIST VA	LUES	1,301.00							
		MUNICIPAL T	AXES			E	DUCATIO	N TAXES		
TAX RATE	I NAME	TAX RATE	x GRAND LIST =	TAXES	TAX RATE NAME	TA	X RATE	x GRAND	LIST =	TAXES
VILL TAX		0.1805	x1,301.00=	234.8	3					
					Soo rovoro	se side for	odugati	0 7		
					tax rate ca					
					Payments	I				



PAYMENT DUE	TAX YEAR
08/15/2023	2023
OWNER NAME	÷
KILBURN LOUIS & DONNA M	
PARCEL ID	
604-125-	
AMOUNT	
DUE	
AMOUNT	
PAID	

PAYABLE TO: MAIL TO: TAX BILL	JC VILL	AGE (PO BO DHNSON	X 6	03	NSON
IAX BIIII		802-63	5-2	611	
PARCEL ID BILL DAT	E TAX YEAR				
405-170. 09/20/202	3 2023				
Location: 542 CLAY HILL					HOUSESITE TAX INFORMATION
Description: 1.19 AC & DW	L91 IN VI	LL		SPAN	# 336-104-11466 SCL CODE:104
				TOTAL	PARCEL ACRES 1.19
OWNER KNIGHT CAROLY	I T				
KNIGHT MERLE S					SITE EDUCATION TAX
542 CLAY HILL JOHNSON VT 09					SITE MUNICIPAL TAX
JOHNSON VI US	0000			HOUSE	SITE TOTAL TAX FOR INCOME TAX PURPOSES
ASSESSED VAL	ידבי				FOR INCOME TAX FORFOSED
REAL	193,250				
TOTAL TAXABLE VALUE	193,250				
GRAND LIST VALUES	1,932.50				
MUNICIPAL TAX TAX RATE NAME TAX RATE X	ES GRAND LIST =	TAXES	TAX R	ATE NAME	EDUCATION TAXES TAX RATE x GRAND LIST = TAXES
VILL TAX 0.1805	x1,932.50=	348.82	2		
					se side for education alculation information.
			Р	ayments]
			1	08/15/2023	EDUCATION STATE PAYMENT
			2	/ /	TAX SUMMARY Municipal + Education
			3	/ /	TOTAL TAX 348.82
TOTAL MUNIC MUNICIPAL STATE		348.82			TOTAL STATE PAYMENT
MUNICIPAL SIATE			[±]	/ /	TOTAL NET TAX DUE
	CH THE STUB BE	LOW AND RE	TURN	WITH YOUR	PAYMENT

PAYMENT DUE	TAX YEAR
08/15/2023	2023
OWNER NAME	·
KNIGHT CAROLYN T	
PARCEL ID	
405-170-	
AMOUNT	
DUE	
AMOUNT	
PAID	

PAYABLE TO: MAIL TO: TAX BI	444		GE OF C PO BOX 603 INSON VT 05		
			02-635-261	.1	
PARCEL ID	BILL DATE	TAX YEAR			
500-257.	09/20/2023	2023			
Location: 593 H	RAILROAD ST				
Description: .8	37 AC & 1976	FESTIVAL VIS	TA MH	SPAN # 336-104-11459	SCL CODE:104
				TOTAL PARCEL ACRES	0.87

KOVAL VALERIE A 1649 N FLOSSMOOR RD FORT MEYERS FL 33919

OWNER

FOR INCOME TAX PURPOSES

(ASSESSED VAI	JUE				
REAL		47,100				
TOTAL TAXAI	BLE VALUE	47,100				
GRAND LIST	VALUES	471.00				
	MUNICIPAL TA	XES			EDUCATION TAXES	
TAX RATE NAME	TAX RATE	x GRAND LIST =	TAXES	TAX RATE NAME	TAX RATE x GRAND LIST =	TAXES
VILL TAX	0.1805	x471.00=	85.0	See revers	se side for education alculation information.	
				Payments 1 08/15/2023	EDUCATION STATE PAYMENT	
				2 / /	TAX SUMMARY Municipal + Education	
	TOTAL MUNI	CIPAL TAX	2 3 / /	TOTAL TAX	85.02	
	MUNICIPAL STAT		4 / /	TOTAL STATE PAYMENT		
	MUNICIPAL NE		/ /	TOTAL NET TAX DUE		
	DETA	CH THE STUB BELO	W AND R	ETURN WITH YOUR	PAYMENT	

PAYMENT DUE	TAX YEAR								
08/15/2023	2023								
OWNER NAME	OWNER NAME								
KOVAL VALERIE A	KOVAL VALERIE A								
PARCEL ID									
500-257-									
AMOUNT	Т								
DUE									
AMOUNT									
PAID									

T7	AX BI	LL	JC	HNSON								
	EL ID		TAX YEAR	802-63	5-1	2011						
	.61 10	BILL DATE										
615-035.		09/20/2023	2023									
	on: 55 PAF									- 0		104
Descr1]	ption: 197	3 CROWN MH					SPAN	# 336-10)4-118	52	SCL CODE:	104
OWNE	650	SSE MICHEL LACASSE RD OTT VT 050										
								FOR I	NCOME	TAX	PURPOSES	
	ASS	ESSED VALU	2									
REAL			8,300									
		_										
TOTAL	TAXABLE VA	ALUE	8,300									
GRAND	LIST VALUE	S	83.00									
TAX RATE		UNICIPAL TAXE TAX RATE x		TAXES	тах	RATE 1	JAME		DUCATIO X RATE		S ND LIST =	TAXES
VILL TAX	MADIS	0.1805	x83.00=	14.9	-	KAIE I		174	A KAIL	A GIA		IAAES
								se side for alculation				
						Paymer		EDUCATIO	ראד כידדאיז	עגם שי	MENTIT	
						08/1	5/2023	EDUCATIO	JN SIA	LE FAI	115 <u>1</u> N 1	
					2		/ /	N			MMARY Education	
		TOTAL MUNICI	PAL TAX	14.9	3		/ /		-	L TAX		14.98
		CIPAL STATE			4		/ /	TOTAL ST				
	MUI	NICIPAL NET							NET TZ	AX DUE		
		DETACI	I THE STUB BE	LOW AND R	ETURN	WITH	YOUR	PAYMENT				

VILLAGE OF JOHNSON PO BOX 603

PAYABLE TO: MAIL TO:

PAYMENT DUE	TAX YEAR							
08/15/2023	2023							
OWNER NAME	OWNER NAME							
LACASSE MICHEL & SANDRA	LACASSE MICHEL & SANDRA							
PARCEL ID								
615-035-								
AMOUNT	INT							
DUE								
AMOUNT								
PAID								

PAYABLE TO: MAIL TO:		VILLZ	PO BO)X (603		NSON	
		JC	HNSON	VT	056	56		
TAX BI	LL		802-63	35-3	2611			
PARCEL ID	BILL DATE	TAX YEAR	002 00					
	09/20/2023	2023						
520-029.	09/20/2023	2023						
Location: 187 RI	VER RD W						HOUSESITE TAX INFOR	RMATION
Description: 0.2	9 AC & DWL					SPAN	# 336-104-10704 S	CL CODE:104
						-	PARCEL ACRES	0.29
	FIELD MATTH FIELD AMAND						SITE VALUE SITE EDUCATION TAX	140,200
	FIELD AMAND RIVER RD W	~					SITE MUNICIPAL TAX	252 06
-	SON VT 056	56					SITE TOTAL TAX	253.06 253.06
							FOR INCOME TAX PUR	
ASS	ESSED VALUE							
REAL		140,200						
TOTAL TAXABLE VA	ALUE —	140,200						
GRAND LIST VALUE	S	1,402.00						
TAX RATE NAME	UNICIPAL TAXES TAX RATE x G		TAVEC	T A V	RATE N	AME	EDUCATION TAXES TAX RATE x GRAND	LIST = TAXES
VILL TAX	0.1805	x1,402.00=	253.0	-	KAIL N	AME	IAX RAIE X GRAND	
					Sec	rever	se side for education	
							alculation information.	
					Paymen	ts	1	
				1		5/2023	EDUCATION STATE PAYMEN	1T
				2				
						/ /	TAX SUMM Municipal + E	
			050.5	3		/ /	TOTAL TAX	253.06
	IOTAL MUNICIE CIPAL STATE E		253.00			<i>, .</i>	TOTAL STATE PAYMENT	
	NICIPAL NET I			ľ		/ /	TOTAL NET TAX DUE	
		THE STUB BE	LOW AND R	ETUR	N WITH	YOUR	PAYMENT)

PAYMENT DUE	TAX YEAR						
08/15/2023	2023						
OWNER NAME							
LACEFIELD MATTHEW							
PARCEL ID							
520-029-							
AMOUNT							
DUE							
AMOUNT							
PAID							

PAYABLE TO MAIL TO TAX	0:	L	JC VILLZ	AGE PO BO DHNSON 802-63	OX 6 VT	503 056	56	NSON			
PARCEL I	D	BILL DATE	TAX YEAR								
600-062.	(09/20/2023	2023								
Location: 5	58 LOWE	R MAIN W					\bigcap	HOUSES	TE TAX I	NFORMAT	ION
Description	n: 0.09	AC & DWL					SPAN	# 336-10	4-11131	SCL (CODE:104
OWNER		ANNE WER MAIN W ON VT 056					HOUSE HOUSE HOUSE	SITE MUN SITE TOI	UE CATION T. ICIPAL T.	AX	0.09 112,600 203.24 203.24 SES
	ASSE	SSED VALUE	2								
TOTAL TAXA		-	112,600								
	MU	NICIPAL TAXE	S	l				ED	UCATION TAX	KES	
TAX RATE NAME		TAX RATE x (0.1805	3RAND LIST = x1,126.00=	<u>TAXES</u> 203.2	4	tax Paymer	e revers rate ca 5/2023 / /	se side for alculation i EDUCATIO	nformation. N STATE PA	AYMENT SUMMARY	
	MUNIC	DTAL MUNICI IPAL STATE ICIPAL NET	PAYMENT	203.2	4	N WITH	/ / / /	TOTAL	TOTAL TA ATE PAYMEI NET TAX DI	T	203.2

PAYMENT DUE	TAX YEAR							
08/15/2023	2023							
OWNER NAME								
LACEY ANNE								
PARCEL ID	PARCEL ID							
600-062-								
AMOUNT								
DUE	DUE							
AMOUNT	TUL							
PAID								

MAIL TO:	T T		PO BO DHNSON)X 6	03	NSON	N		
TAX BI	ب الم ال		802-63	35-2	611				
PARCEL ID	BILL DATE	TAX YEAR							
615-021.	09/20/2023	2023							
Location: 43 PA Description: 19		ИН			SPAN		SITE TAX INFOR 04-11750 SC	MATION CL CODE:10)4
PO E	LAIR NICOLE BOX 243 NSON VT 056				HOUS	ESITE MU ESITE TO	DUCATION TAX	24.	00 .91 .91
ASS	SESSED VALUE								
REAL TOTAL TAXABLE V	-	13,800 13,800							
GRAND LIST VALU	ES MUNICIPAL TAXES	138.00					EDUCATION TAXES		$ \longrightarrow $
TAX RATE NAME	TAX RATE x G		TAXES	TAX	RATE NAME		X RATE X GRAND I	LIST =	TAXES
VILL TAX	0.1805	x138.00=	24.9			EDUCATI	information. ON STATE PAYMEN TAX SUMMA	RY	
	TOTAL MUNICIE CIPAL STATE E NICIPAL NET I	PAYMENT	24.9	3 1 4	/ /	TOTAL S	Municipal + Ed TOTAL TAX TATE PAYMENT NET TAX DUE	lucation	24.91

PAYMENT DUE	TAX YEAR							
08/15/2023	2023							
OWNER NAME								
LACLAIR NICOLE L								
PARCEL ID	PARCEL ID							
615-021-								
AMOUNT	AMOUNT							
DUE								
AMOUNT	T							
PAID								

PAYABLE TO:	VILLAGE OF JOHNSON
MAIL TO:	PO BOX 603

JOHNSON VT 05656

802-635-2611

TAX BILL

PARCEL	ID	BILL	DATE	TAX	YEAR
134-075.		09/20,	/2023	2023	
Location:	127 KA	TY WIN	ΙE		

Description: 1985 TITAN MH

OWNER LAGUE RANDY & SUZANNE 127 KATY WIN E JOHNSON VT 05656

HOUSESITE TAX INFORMATION	1
SPAN # 336-104-10619 SCL COD	E:104
HOUSESITE VALUE	6,700
HOUSESITE EDUCATION TAX	
HOUSESITE MUNICIPAL TAX	12.09
HOUSESITE TOTAL TAX	12.09
FOR INCOME TAX PURPOSES	

(ASSESSED VA	LUE							
REAL		6,700							
		-							
TOTAT	TAXABLE VALUE	6,700							
TOTAL	TAXABLE VALUE	8,700							
GRAND	LIST VALUES	67.00							
	MUNICIPAL T	AXES			Е	DUCATIC	N TAXES		
TAX RATE	NAME TAX RATE	x GRAND LIST = 1	AXES	TAX RATE NAME	TA	X RATE	x GRAND	LIST =	= TAXES
VILL TAX	0.1805	x67.00=	12.09						
				See reverse sid	e for	educat	ion		
				tax rate calcula	tion	informat	tion.		

	Payments
	1 08/15/2023 EDUCATION STATE PAYMENT
	2 / / TAX SUMMARY
	Municipal + Education
TOTAL MUNICIPAL TAX 12.09	
MUNICIPAL STATE PAYMENT	4 TOTAL STATE PAYMENT
MUNICIPAL NET TAX DUE	TOTAL NET TAX DUE
DETACH THE STUB BELOW AND RE	ETURN WITH YOUR PAYMENT

PAYMENT DUE	TAX YEAR							
08/15/2023	2023							
OWNER NAME	ER NAME							
LAGUE RANDY & SUZANNE								
PARCEL ID								
134-075-								
AMOUNT								
DUE								
AMOUNT								
PAID								

		JC	OHNSON	VT	05656				
TAX BI	., L.		802-6	35-2	2611				
PARCEL ID	BILL DATE	TAX YEAR)						
200-070.	09/20/2023	2023)						
Location: 120 VT Description: 0.3		OME				# 336-10 L PARCEL			CODE: 104 0.30
JOHNS PO BO	ILLE COUNTY SON GROUP HO DX 406 SON VT 056	OME	ALTH SER	V INC		FOR I	NCOME	TAX PURPOS	SES
ASSI	ESSED VALUE								
REAL		234,100							
SPECIAL EXEMPTIO	N						-		
TOTAL TAXABLE VA	LUE	234,100	-						
GRAND LIST VALUE	S	2,341.00							
	JNICIPAL TAXES						DUCATION		
TAX RATE NAME	TAX RATE x G	RAND LIST = x2,341.00=	TAXE : 422.		RATE NAME	TA	X RATE	x GRAND LIST	' = TAXES
						rse side for calculation			
				1	Payments 08/15/2023	EDUCATIO	ON STAT	E PAYMENT	
				2	/ /	1	Municip	AX SUMMARY pal + Educa L TAX	
MUNIC	OTAL MUNICIP IPAL STATE F ICIPAL NET T	AYMENT	422.	55	/ /		-	YMENT	422.33
		THE STUB BE	LOW AND	RETURN	WITH YOU				

VILLAGE OF JOHNSON PO BOX 603

PAYABLE TO: MAIL TO:

PAYMENT DUE	TAX YEAR						
08/15/2023	2023						
OWNER NAME							
LAMOILLE COUNTY MENTAL HEALTH SERV INC							
PARCEL ID							
200-070-							
AMOUNT							
DUE	UE						
AMOUNT	T						
PAID							

PAYABLE TO: MAIL TO:	VILLAGE PO JOHNSC	BOX 6	03	NSON	
TAX BILL	802-	635-2	511		
PARCEL ID BILL DATE	TAX YEAR				
600-204. 09/20/2023	2023				
Location: Description: ACRES & DWL				# 336-104-11951 PARCEL ACRES	SCL CODE:104 1.21
72 HARREL ST	MENTAL HEALTH S	ERVICES			
MORRISVIILLE VI	05001			FOR INCOME TAX	PURPOSES
ASSESSED VALUE	1				
REAL	226,000				
GRAND LIST VALUES	2,260.00				
MUNICIPAL TAXE	-			EDUCATION TAX	ŒS
TAX RATE NAME TAX RATE X (XES TAX R	ATE NAME	TAX RATE x GF	
VILL TAX 0.1805	x2,260.00= 4	1 2			AYMENT SUMMARY + Education
TOTAL MUNICI MUNICIPAL STATE MUNICIPAL NET	PAYMENT	7.93 4	/ /	TOTAL TA TOTAL STATE PAYMEN TOTAL NET TAX DU	7 T

PAYMENT DUE	TAX YEAR		
08/15/2023	2023		
OWNER NAME			
LAMOILLE COUNTY MENTAL HEALTH SEF	VICES		
PARCEL ID			
600-204-			
AMOUNT			
DUE			
AMOUNT			
PAID			

		JO	HNSON	VT 056	56			
TAX BI			802-63	5-2611				
PARCEL ID	BILL DATE	TAX YEAR						
576-005.	09/20/2023	2023						
Location: CREAM Description: 0.						# 336-104-10882 PARCEL ACRES	SCL CODE:1	.04
PO	OILLE VALLEY BOX 569 NSON VT 056!		LLC			FOR INCOME TA	X PURPOSES	
AS	SESSED VALUE							
REAL		21,000						
TOTAL TAXABLE V	/ALUE	21,000						
GRAND LIST VALU	JES	210.00						
TAX RATE NAME	MUNICIPAL TAXES TAX RATE x G	RAND LIST =	TAXES	TAX RATE N	AME	EDUCATION TA TAX RATE x (AXES GRAND LIST =	TAXES
VILL TAX	0.1805	x210.00=	37.9	See tax Payment	rate ca		PAYMENT SUMMARY	
	TOTAL MUNICIP ICIPAL STATE F INICIPAL NET T	AYMENT AX DUE	37.91	4	/ /	TOTAL T TOTAL STATE PAYME TOTAL NET TAX D	INT	37.91
	DETACH	THE STUB BE	LOW AND R	TURN WITH	YOUR	PAYMENT		

VILLAGE OF JOHNSON PO BOX 603

PAYABLE TO: MAIL TO:

PAYMENT DUE	TAX YEAR				
08/15/2023	2023				
OWNER NAME					
LAMOILLE VALLEY BIKE TOURS	LLC				
PARCEL ID					
576-005-					
AMOUNT					
DUE					
AMOUNT					
PAID					

PAYABLE TO: MAIL TO:		JC	AGE PO BO DHNSON	OX 60	3	NSON		
TAX BI	LL		802-63	35-26	11			
PARCEL ID	BILL DATE	TAX YEAR						
581-065.	09/20/2023	2023						
Location: 77-2 S Description: CON					SPAN	HOUSESI1 # 336-104-	TE TAX INFOR -11733 SC	MATION CL CODE:104
77-2	RE CHELSEA STILL RD SON VT 056	56			HOUSE	ESITE VALU ESITE EDUC ESITE MUNI	ATION TAX	139,400
JOHN	SON VI 056	50				SITE TOTA		251.62 251.62 POSES
ASS	ESSED VALUE							
TOTAL TAXABLE V	ALUE —	139,400 139,400						
GRAND LIST VALUE	S	1,394.00						
TAX RATE NAME	UNICIPAL TAXES TAX RATE x G		TAXES	TAX RA	TE NAME		CATION TAXES RATE x GRAND 1	LIST = TAXES
VILL TAX	0.1805	x1,394.00=	251.6	Pay	tax rate c	se side for ec alculation inf	formation.	
				2	08/15/2023		STATE PAYMEN TAX SUMMA nicipal + Ec	RY lucation
MUNI	FOTAL MUNICIE CIPAL STATE E NIC <u>IPAL NET T</u>	PAYMENT	251.6	-	/ /		TOTAL TAX FE PAYMENT ET TAX DUE	251.62

PAYMENT DUE	TAX YEAR
08/15/2023	2023
OWNER NAME	·
LAMORE CHELSEA	
PARCEL ID	
581-065-	
AMOUNT	
DUE	
AMOUNT	
PAID	

PAYABLE TO: MAIL TO:		VILLZ JC	AGE PO BC DHNSON	Х	603		ISON	
TAX BI			802-63	5-	2611			
PARCEL ID	BILL DATE	TAX YEAR	002-03	5-	2011			
	09/20/2023							
507-020.	09/20/2023	2023						
Location: 46 LA	MOILLE VIEW	DR			ſ		HOUSESITE TAX INFORM	IATION
Description: 1.	7 AC & DWL							L CODE:104
		_			-		PARCEL ACRES	1.70
	OS JR ALLEN OS DARLENE	E					SITE VALUE SITE EDUCATION TAX	211,800
	LAMOILLE VIE	W DR					SITE MUNICIPAL TAX	382.30
JOH	ISON VT 056	56			нон	USES	SITE TOTAL TAX	382.30
							FOR INCOME TAX PURE	POSES
AS	SESSED VALUE	6						
REAL	_	211,800						
TOTAL TAXABLE V	ALUE	211,800						
GRAND LIST VALU	ES	2,118.00						
TAX RATE NAME	MUNICIPAL TAXE TAX RATE x (TAXES	тах	RATE NAME	R	EDUCATION TAXES TAX RATE x GRAND LI	IST = TAXES
VILL TAX	0.1805	x2,118.00=	382.30	<u> </u>	KATE NAM	-	TALKATE A GRAND L.	
							e side for education lculation information.	
				1	Payments 08/15/20)23	EDUCATION STATE PAYMENT	
				2	/	/	TAX SUMMAN Municipal + Edu	ucation
	TOTAL MUNICI		382.30		/		TOTAL TAX	382.30
	CIPAL STATE			4	/	/	TOTAL STATE PAYMENT TOTAL NET TAX DUE	
MU	NICIPAL NET	TAX DUE THE STUB BE						

PAYMENT DUE	TAX YEAR
08/15/2023	2023
OWNER NAME	·
LAMOS JR ALLEN E	
PARCEL ID	
507-020-	
AMOUNT	
DUE	
AMOUNT	
PAID	

PO BOX 603 MAIL TO: JOHNSON VT 05656 TAX BILL 802-635-2611 PARCEL ID BILL DATE | TAX YEAR 09/20/2023 2023 405-040. Location: 52 CLAY HILL HOUSESITE TAX INFORMATION Description: 0.24 AC & DWL/1 APT SPAN # 336-104-10139 SCL CODE: 104 0.24 TOTAL PARCEL ACRES HOUSESITE VALUE 82,000 OWNER LANE STANLEY HOUSESITE EDUCATION TAX PO BOX 376 JOHNSON VT 05656 HOUSESITE MUNICIPAL TAX 148.01 HOUSESITE TOTAL TAX 148.01 FOR INCOME TAX PURPOSES ASSESSED VALUE REAL 131,800 131,800 TOTAL TAXABLE VALUE GRAND LIST VALUES 1,318.00 MUNICIPAL TAXES EDUCATION TAXES TAX RATE x GRAND LIST = TAX RATE NAME TAXES TAX RATE NAME TAX RATE x GRAND LIST = TAXES VILL TAX x1,318.00= 237.90 0.1805 See reverse side for education tax rate calculation information. Payments EDUCATION STATE PAYMENT 08/15/2023 1 2 TAX SUMMARY 1 1 Municipal + Education 3 1 / TOTAL TAX 237.90 TOTAL MUNICIPAL TAX 237.90 TOTAL STATE PAYMENT MUNICIPAL STATE PAYMENT

TOTAL NET TAX DUE

VILLAGE OF JOHNSON

PAYABLE TO:

VILLAGE OF JOHNSON

DETACH THE STUB BELOW AND RETURN WITH YOUR PAYMENT

MUNICIPAL NET TAX DUE

PAYMENT DUE	TAX YEAR
08/15/2023	2023
OWNER NAME	•
LANE STANLEY	
PARCEL ID	
405-040-	
AMOUNT	
DUE	
AMOUNT	
PAID	

MAIL TO:

VILLAGE OF JOHNSON PO BOX 603

JOHNSON VT 05656

TAX BILL

802-635-2611


PARCEL ID	BILL DATE	TAX	YEAR
200-100.	09/20/2023	2023	
Location: 182 V	T RTE 100C		

Description: 0.25 AC & DWL

OWNER LANGEVIN DAVID 182 VT RTE 100C JOHNSON VT 05656

HOUSESITE TAX INFORMATION	1	
SPAN # 336-104-10760 SCL COD	E:104	
TOTAL PARCEL ACRES	0.25	
HOUSESITE VALUE 1:	20,300	
HOUSESITE EDUCATION TAX		
HOUSESITE MUNICIPAL TAX	217.14	
HOUSESITE TOTAL TAX	217.14	
FOR INCOME TAX PURPOSES		

ASSESSED 7	VALUE)
REAL	120,300				
TOTAL TAXABLE VALUE	120,300				
GRAND LIST VALUES	1,203.00				
MUNICIPAL	TAXES		EDUCATION	TAXES	
TAX RATE NAME TAX RAT	$E \times GRAND LIST =$	TAXES TAX RATE NAME	TAX RATE	GRAND LIST =	TAXES



PAYMENT DUE	TAX YEAR
08/15/2023	2023
OWNER NAME	
LANGEVIN DAVID	
PARCEL ID	
200-100-	
AMOUNT	
DUE	
AMOUNT	
PAID	

PAYABLE TO MAIL TO TAX	:		GE (PO BO INSON 302-63	X 60 VT 0	3 5656	NSON	
PARCEL ID	BILL DA	TE TAX YEAR					
619-005.	09/20/20	23 2023					
Location: 13 Description:	CENTER ST 1977 ASTRO N	ИН			SPAN	HOUSESITE TAX INFORMA # 336-104-11849 SCL	TION CODE:104
:	LANPHER JILL 13 CENTER ST JOHNSON VT 0				HOUSE HOUSE	SITE VALUE SITE EDUCATION TAX SITE MUNICIPAL TAX SITE TOTAL TAX FOR INCOME TAX PURPO	6,200 11.19 11.19 DSES
	ASSESSED VAI	JUE					
REAL TOTAL TAXABI	LE VALUE	6,200 <u></u>					
GRAND LIST V	ALUES	62.00					
	MUNICIPAL TA	XES	•			EDUCATION TAXES	
TAX RATE NAME	TAX RATE 0.1805	x GRAND LIST =	TAXES 11.19	TAX RA		TAX RATE x GRAND LIS se side for education alculation information.	T = TAXES
					/ments 08/15/2023 / /	EDUCATION STATE PAYMENT	Y
	TOTAL MUNI MUNICIPAL STAT MUNICIPAL NE	E PAYMENT	11.19	3	/ /	Municipal + Educ TOTAL TAX TOTAL STATE PAYMENT TOTAL NET TAX DUE	

PAYMENT DUE	TAX YEAR						
08/15/2023	2023						
OWNER NAME	·						
LANPHER JILL K							
PARCEL ID							
619-005-							
AMOUNT							
DUE							
AMOUNT							
PAID							

MAIL TO:

VILLAGE OF JOHNSON PO BOX 603

JOHNSON VT 05656

TAX BILL

802-635-2611

PARCEL ID	BILL DATE	TAX YEAR
200-185.	09/20/2023	2023

Location: 657 VT RTE 100C Description: 0.71 AC & 2 APT BLDG

OWNER LEHOUILLIER GILLES R PO BOX 624 JOHNSON VT 05656

HOUSESITE TAX INFORMATION	
SPAN # 336-104-10668 SCL CODE: 104	
TOTAL PARCEL ACRES 0.71	
HOUSESITE VALUE 148,700	
HOUSESITE EDUCATION TAX	
HOUSESITE MUNICIPAL TAX 268.40	
HOUSESITE TOTAL TAX 268.40	
FOR INCOME TAX PURPOSES	

TOTAL TAX

TOTAL STATE PAYMENT

TOTAL NET TAX DUE

268.40

\bigcap	ASSESSED VA	LUE						
REAL		148,700						
	TAXABLE VALUE	148,700						
GRAND	LIST VALUES	1,487.00						
TAX RATE	MUNICIPAL T NAME TAX RATE	AXES x GRAND LIST =	TAXE	ES TAX	RATE NAME	EDUCATIC TAX RATE	N TAXES x GRAND LIST =	TAXES
VILL TAX	0.1805	x1,487.00=	268		See rever	se side for educati alculation informat	ion	
				1	Payments 08/15/2023	EDUCATION STAT	fe payment	
				2	/ /		AX SUMMARY	

3

268.40

DETACH THE STUB BELOW AND RETURN WITH YOUR PAYMENT

VILLAGE OF JOHNSON

TOTAL MUNICIPAL TAX

MUNICIPAL STATE PAYMENT MUNICIPAL NET TAX DUE

PAYMENT DUE	TAX YEAR						
08/15/2023	2023						
OWNER NAME	•						
LEHOUILLIER GILLES R							
PARCEL ID							
200-185-							
AMOUNT							
DUE							
AMOUNT							
PAID							

MAIL TO:

VILLAGE OF JOHNSON PO BOX 603

JOHNSON VT 05656

802-635-2611

TAX BILL

PARCEL ID	BILL DATE	TAX YEAR
429-005.	09/20/2023	2023
		I J

Location: 29 CRABTREE LN Description: 1.07 AC & DWL

OWNER LEONARD WILLARD J & MARTHA J PO BOX 283 JOHNSON VT 05656

MUNICIPAL NET TAX DUE

HOUSESITE TAX INFORMATION	
SPAN # 336-104-10681 SCL CODE: 104	
TOTAL PARCEL ACRES 1.07	
HOUSESITE VALUE 107,000	
HOUSESITE EDUCATION TAX	
HOUSESITE MUNICIPAL TAX 193.14	
HOUSESITE TOTAL TAX 193.14	
FOR INCOME TAX PURPOSES	

\square	ASSESSED V	ALUE							
REAL		107,000							
	TAXABLE VALUE	107,000							
GRAND	LIST VALUES	1,070.00							
	MUNICIPAL	TAXES				E	DUCATION TAX	ŒS	
TAX RATE	E NAME TAX RATE	x GRAND LIST =	TAXES	5 TAX	RATE NAME	TA	X RATE X GI	RAND LIST =	TAXES
VILL TAX	0.1805	5 x1,070.00=	193.	14			r education information.		
					Payments	I			
				1	08/15/2023	EDUCATI	ON STATE PA	AYMENT	
				2	/ /			SUMMARY + Education	
		VICIPAL TAX	193.1	.4 3	/ /	_	TOTAL TA	x	193.14
	MUNICIPAL ST	ATE PAYMENT		4	1 1		INIC FAIMER	и т	

DETACH THE STUB BELOW AND RETURN WITH YOUR PAYMENT

/ /

TOTAL NET TAX DUE

	PAYMENT DUE	TAX YEAR							
08	8/15/2023	2023							
OWNER NA	WNER NAME								
LEONARD	LEONARD WILLARD J & MARTHA J								
PARCEL I	D								
429-005-	-								
AMOUNT									
DUE	DUE								
AMOUNT									
PAID									

PAYABLE (MAIL (TAX		414		PO I OHNSON	30X 6 1 VT	05656	NSON			
				802-6	535-2	611				
PARCEL	ID	BILL DA	TE TAX YEAR	_)						
200-135.		09/20/20	23 2023	J						
Location: Descriptio			С				# 336-104		SCL CODE	:104 0.86
OWNER	GORHZ 50 PC	E LAUREN M CONNON WERS ROM PARK VT	R AD							
	1.00						FOR II	NCOME TAX	PURPOSES	
REAL	ASSI	ESSED VA	170,000				I			
TOTAL TAX	ABLE VA	LUE	170,000	_						
GRAND LIS			1,700.00							
	м	JNICIPAL T		I			ED	UCATION TAXE	S	$ \longrightarrow $
TAX RATE NAM	E	TAX RATE 0.1805	x GRAND LIST = x1,700.00=	TAXI 306	2 S TAX F .85	ATE NAME	TAX	RATE x GRA	AND LIST =	TAXES
							se side for alculation i			
					Р 1	ayments 08/15/2023	EDUCATIO	N STATE PAY	(MENT	
					2	/ /	м	unicipal –	JMMARY Educatio	
			ICIPAL TAX FE PAYMENT	306.	. 85		TOTAL ST.	TOTAL TAX ATE PAYMENT		306.85
			TE PAIMENT		4	/ /		NET TAX DU		
		DETA	ACH THE STUB B	ELOW AND	RETURN	WITH YOUR	PAYMENT			

PAYMENT DUE	TAX YEAR			
08/15/2023	2023			
OWNER NAME	•			
LEPAGE LAUREN				
PARCEL ID				
200-135-				
AMOUNT				
DUE				
AMOUNT				
PAID				

PAYABLE TO: MAIL TO:		JC JC	AGE PO BO DHNSON)X (503		NSON	Γ		
TAX BI	ملاويا		802-63	35-2	2611	L				
PARCEL ID	BILL DATE	TAX YEAR								
615-012.	09/20/2023	2023								
Location: 32 PAF Description: 198						SPAN	# 336-10	4-118	67 SCL CODE	5:104
32 P	GGI ERICA ARK ST SON VT 056	56								
							FOR I	NCOME	TAX PURPOSES	
ASS	ESSED VALUE									
REAL		11,700								
TOTAL TAXABLE V	ALUE	11,700								
GRAND LIST VALUE	IS	117.00								
TAX RATE NAME	UNICIPAL TAXES TAX RATE x G		TAXES	mav	RATE	NAME		DUCATIO	N TAXES x GRAND LIST =	TAXES
VILL TAX	0.1805	x117.00=	21.1	_			se side for			IAAES
							alculation			
				1	08/1	nts 15/2023	EDUCATIO	ON STAI	'E PAYMENT	
				2		/ /	M	funici	AX SUMMARY pal + Educatic	
	TOTAL MUNICIE		21.12	-		. ,		-	L TAX	21.12
	CIPAL STATE P NICIPAL NET I			4		/ /	TOTAL SI TOTAL	NET TA		
		THE STUB BE	LOW AND R	ETURI	N WITI	H YOUR				

PAYMENT DUE	TAX YEAR			
08/15/2023	2023			
OWNER NAME				
LEVAGGI ERICA				
PARCEL ID				
615-012-				
AMOUNT				
DUE				
AMOUNT				
PAID				

PAYABLE MAIL		L	VILL2 JC	AGE PO BO DHNSON 802-63	OX (VT	603 056		NSON
	TD		TAX YEAR	002-0.	55-2	ZOTT		
PARCEL		BILL DATE						
604-230.		09/20/2029	2023					
Location: Description			AC VILLAGE					# 336-104-10685 SCL CODE: 104 L PARCEL ACRES 2.00
OWNER	788 G	DOWSKI MIC OULD HILL ON VT 056						
								FOR INCOME TAX PURPOSES
	ASSE	SSED VALU	3					
REAL			109,800					
TOTAL TAX	ABLE VA	LUE –	109,800					
GRAND LIS	T VALUE	S	1,098.00					
	MU	NICIPAL TAXE	S					EDUCATION TAXES
TAX RATE NAM	E	0.1805	GRAND LIST = x1,098.00=	TAXES 198.1	—	RATE N	AME	TAX RATE x GRAND LIST = TAXES
					1	tax Paymen	rate ca	ese side for education calculation information.
	MUNIC	OTAL MUNICI IPAL STATE IC <u>IPAL NET</u>	PAYMENT	198.1	2 9 3 9 4		/ /	TAX SUMMARY Municipal + Education TOTAL TAX 198.19 TOTAL STATE PAYMENT 107AL NET TAX DUE
	MUN		TAX DUE THE STUB BE	LOW AND R	ETURI	м мітн	YOUR	

PAYMENT DUE	TAX YEAR		
08/15/2023	2023		
OWNER NAME			
LEWANDOWSKI MICHAEL			
PARCEL ID			
604-230-			
AMOUNT			
DUE			
AMOUNT			
PAID			

JOHNSON VT 05656 TAX BILL 802-635-2611 BILL DATE | TAX YEAR PARCEL ID 09/20/2023 2023 581-020. Location: 40 STILL RD HOUSESITE TAX INFORMATION Description: 0.63 AC & DWL SPAN #336-104-11335 SCL CODE: 104 0.63 TOTAL PARCEL ACRES HOUSESITE VALUE 173,200 OWNER LIBERTY KIMBERLY R HOUSESITE EDUCATION TAX LEGGETT SPENCER J P.O. BOX 524 HOUSESITE MUNICIPAL TAX 312.63 JOHNSON VT 05656 HOUSESITE TOTAL TAX 312.63 FOR INCOME TAX PURPOSES ASSESSED VALUE REAL 173,200 173,200 TOTAL TAXABLE VALUE 1,732.00 GRAND LIST VALUES MUNICIPAL TAXES EDUCATION TAXES TAX RATE x GRAND LIST = TAX RATE NAME TAXES TAX RATE NAME TAX RATE x GRAND LIST = TAXES VILL TAX x1,732.00= 312.63 0.1805 See reverse side for education tax rate calculation information. Payments EDUCATION STATE PAYMENT 08/15/2023 1 2 TAX SUMMARY 1 1 Municipal + Education 3 1 / TOTAL TAX 312.63 TOTAL MUNICIPAL TAX 312.63 TOTAL STATE PAYMENT MUNICIPAL STATE PAYMENT MUNICIPAL NET TAX DUE TOTAL NET TAX DUE DETACH THE STUB BELOW AND RETURN WITH YOUR PAYMENT

VILLAGE OF JOHNSON

PO BOX 603

PAYABLE TO:

MAIL TO:

PA	YMENT DUE	TAX YEAR				
08/15	/2023	2023				
OWNER NAME						
LIBERTY KIM	LIBERTY KIMBERLY R					
PARCEL ID						
581-020-						
AMOUNT						
DUE						
AMOUNT						
PAID						

MAIL TO:

VILLAGE OF JOHNSON PO BOX 603

JOHNSON VT 05656

802-635-2611

TAX BILL

PARCEL ID	BILL DATE	TAX YEAR	٦
420-020.	09/20/2023	2023	

Location: 54 MACK MUDGETT DR Description: 1.58 AC & DWL

OWNER LOCKE DEAN B & KELLY O 54 MACK MUDGETT DR JOHNSON VT 05656

HOUSESITE TAX INFORMATION	1
SPAN # 336-104-10821 SCL COD	E:104
TOTAL PARCEL ACRES	1.58
HOUSESITE VALUE 1	57,000
HOUSESITE EDUCATION TAX	
HOUSESITE MUNICIPAL TAX	283.39
HOUSESITE TOTAL TAX	283.39
FOR INCOME TAX PURPOSES	

TOTAL TAX

TOTAL STATE PAYMENT

TOTAL NET TAX DUE

283.39

\square	ASSESSED VA	LUE			
REAL		157,000			
TOTAL	TAXABLE VALUE	157,000			
GRAND	LIST VALUES	1,570.00			
	MUNICIPAL T	AXES		EDUCATION	TAXES
TAX RATE	NAME TAX RATE	x GRAND LIST =	TAXE	TAX RATE NAME TAX RATE x	GRAND LIST = TAXES
VILL TAX	0.1805	x1,570.00=	283.	See reverse side for education tax rate calculation informatio	n.
				2 / / TAX	SUMMARY

3

283.39

DETACH THE STUB BELOW AND RETURN WITH YOUR PAYMENT

VILLAGE OF JOHNSON

TOTAL MUNICIPAL TAX

MUNICIPAL STATE PAYMENT MUNICIPAL NET TAX DUE

PAYMENT DUE	TAX YEAR			
08/15/2023	2023			
OWNER NAME				
LOCKE DEAN B & KELLY O				
PARCEL ID				
420-020-				
AMOUNT				
DUE				
AMOUNT				
PAID				

MAIL TO:

VILLAGE OF JOHNSON PO BOX 603

JOHNSON VT 05656

TAX BILL

802-635-2611

BILL DATE	TAX YEAR
09/20/2023	2023

Location: 193 RIVER RD W Description: 0.37 AC & DWL

OWNER LONGE WAYNE A 193 RIVER RD W JOHNSON VT 05656

HOUSESITE TAX INFORMATION	
SPAN # 336-104-10698 SCL CODE: 104	
TOTAL PARCEL ACRES 0.37	
HOUSESITE VALUE 131,700	
HOUSESITE EDUCATION TAX	
HOUSESITE MUNICIPAL TAX 237.72	
HOUSESITE TOTAL TAX 237.72	
FOR INCOME TAX PURPOSES	,

TOTAL STATE PAYMENT

TOTAL NET TAX DUE

		ASSESSED VA	LUE								
REAL			131,700								
TOTAL	TAXAE	BLE VALUE	131,700								
GRAND	LIST	VALUES	1,317.00								
		MUNICIPAL 1	TAXES				EI	DUCATIO	N TAXES		
TAX RATE	E NAME	TAX RATE	x GRAND LIST =	TAX	ES TA	X RATE NAME	TAX	RATE	x GRAND I	LIST =	TAXES
VILL TAX		0.1805	x1,317.00=	237	7.72						
							rse side for calculation				
						Payments	7				
					1	08/15/2023	EDUCATIO	N STAT	TE PAYMEN	Т	
					2	/ /			AX SUMMA pal + Ed		
					3	/ /	╡ ■		L TAX	labacton	237.72

 MUNICIPAL NET TAX DUE
 TOTAL

 DETACH THE STUB BELOW AND RETURN WITH YOUR PAYMENT

237.72

VILLAGE OF JOHNSON

TOTAL MUNICIPAL TAX

MUNICIPAL STATE PAYMENT

PAYMENT DUE	TAX YEAR	
08/15/2023	2023	
OWNER NAME	1	
LONGE WAYNE A		
PARCEL ID		
520-035-		
AMOUNT		
DUE		
AMOUNT		
PAID		

		.то			603 05656		
TAX I	BILL			-			
-			802-6	535-2	2611		
PARCEL ID	BILL DATE	TAX YEAR					
507-025.	09/20/2023	2023					
Location: 65	LAMOILLE VIEW	DR				HOUSESITE TAX INF	ORMATION
Description:	1.15 AC & DWL/	'1 APT			SPAI	N #336-104-10478	SCL CODE:104
					тоти	AL PARCEL ACRES	1.15
	LONGTIN RUSSELL	L				SESITE VALUE	250,500
	DALEY ROBYN 55 LAMOILLE VIE					SESITE EDUCATION TAX SESITE MUNICIPAL TAX	
	JOHNSON VT 056					SESITE TOTAL TAX	452.15
-						FOR INCOME TAX F	
-	ASSESSED VALUE						
REAL		250,500					
ТОТАТ. Таха вт.	E VALUE	250 500					
TOTAL TAXABL		250,500					
TOTAL TAXABL GRAND LIST V		2,505.00				EDUCATION TAXES	
GRAND LIST V	ALUES	2,505.00	TAX	ES TAX	RATE NAME	EDUCATION TAXES TAX RATE x GRAN	
-	ALUES MUNICIPAL TAXES	2,505.00		ES TAX 2.15	RATE NAME		
GRAND LIST V	ALUES MUNICIPAL TAXES TAX RATE x G	2,505.00 RAND LIST =			RATE NAME		
GRAND LIST V	ALUES MUNICIPAL TAXES TAX RATE x G	2,505.00 RAND LIST =			See reve	TAX RATE x GRAN	
GRAND LIST V	ALUES MUNICIPAL TAXES TAX RATE x G	2,505.00 RAND LIST =		2.15	See reve tax rate	TAX RATE x GRAN	
GRAND LIST V	ALUES MUNICIPAL TAXES TAX RATE x G	2,505.00 RAND LIST =			See reve tax rate Payments	TAX RATE X GRAN	ID LIST = TAXES
GRAND LIST V	ALUES MUNICIPAL TAXES TAX RATE x G	2,505.00 RAND LIST =		2.15	See reve tax rate	TAX RATE X GRAN	ID LIST = TAXES
GRAND LIST V	ALUES MUNICIPAL TAXES TAX RATE x G	2,505.00 RAND LIST =			See reve tax rate Payments	TAX RATE X GRAN	ND LIST = TAXES
GRAND LIST V	ALUES MUNICIPAL TAXES TAX RATE x G	2,505.00 RAND LIST =		2.15 1 2	See reve tax rate Payments 08/15/2023	TAX RATE x GRAN	MENT Education
GRAND LIST V	ALUES MUNICIPAL TAXES TAX RATE × G 0.1805 TOTAL MUNICIE	2,505.00 RAND LIST = x2,505.00=		2.15 1 2 3	See reve tax rate Payments 08/15/2023	TAX RATE x GRAN	ND LIST = TAXES
GRAND LIST V.	ALUES MUNICIPAL TAXES TAX RATE × G 0.1805	2,505.00 RAND LIST = x2,505.00= PAL TAX PAYMENT	452	2.15 1 2 3	See reve tax rate Payments 08/15/2023	TAX RATE x GRAN	MENT Education

VILLAGE OF JOHNSON PO BOX 603

PAYABLE TO: MAIL TO:

PAYMENT DUE	TAX YEAR
08/15/2023	2023
OWNER NAME	·
LONGTIN RUSSELL L	
PARCEL ID	
507-025-	
AMOUNT	
DUE	
AMOUNT	
PAID	

PAYABLE TO: MAIL TO: TAX B	TLL		PO BO DHNSON	OF JOH 0X 603 VT 05656 5-2611	NSON	
PARCEL ID	BILL DATI	E TAX YEAR				
515-065.	09/20/202	3 2023				
Location: 121	CLARK AVE				HOUSESITE TAX INFOR	MATION
Description:	1.03 AC & DWI	_		SPAN	# 336-104-10578 S	CL CODE:104
				TOTAI	DARCEL ACRES	1.03
OWNER LC	SCOMB WILLIA	ME		HOUSE	SITE VALUE	176,700
	RRIS MEGAN M	I			SITE EDUCATION TAX	
	21 CLARK AVE 2000 VT 05	656			ESITE MUNICIPAL TAX	318.94
00	HISON VI US	050		HOUSE	FOR INCOME TAX PUB	318.94
	ASSESSED VALU	IR.				
REAL		176,700				
TOTAL TAXABLE	VALUE	176,700				
GRAND LIST VA	LUES	1,767.00				
TAX RATE NAME	MUNICIPAL TAX	ES GRAND LIST =	TAXES	TAX RATE NAME	EDUCATION TAXES TAX RATE x GRAND	LIST = TAXES
VILL TAX	0.1805	x1,767.00=	318.94			
					se side for education alculation information.	
				Payments 1 08/15/2023	EDUCATION STATE PAYMEN	1T
				2 / /	TAX SUMM Municipal + E TOTAL TAX	
	TOTAL MUNIC		318.94		TOTAL TAX TOTAL STATE PAYMENT	318.94
	JNICIPAL STATE MUNICIPAL NET			4 / /	TOTAL NET TAX DUE	
				TURN WITH YOUR		

PAYMENT DUE	TAX YEAR
08/15/2023	2023
OWNER NAME	•
LOSCOMB WILLIAM E	
PARCEL ID	
515-065-	
AMOUNT	
DUE	
AMOUNT	
PAID	

VILLAGE OF JOHNSON PO BOX 603 PAYABLE TO: MAIL TO:

JOHNSON VT 05656

TAX BILL

802-635-2611

PARCEL	BILL	DATE	TAX	YEAR		
100-066.			09/20/	2023	2023	
Location:	74	& 8	0 LOWE	R MAI	ΝE	

Description: 0.24 AC & 5 APT BLDG

OWNER LOWER MAIN AND 100C LLC PO BOX 337 JOHNSON VT 05656

SPAN # 336-104-11106 SCL CODE: 104 TOTAL PARCEL ACRES

0.24

FOR INCOME TAX PURPOSES

	ASSESSED VA	LUE						
REAL		273,500						
TOTAL TAX	ABLE VALUE	273,500						
GRAND LIS	T VALUES	2,735.00						
=	MUNICIPAL	TAXES	•		EDUCA	TION TAXES		$ \rightarrow $
TAX RATE NAM		x GRAND LIST =	TAXES	TAX RATE NAME	TAX RA		IST = '	TAXES
VILL TAX	0.1805	x2,735.00=	493.67	See reve tax rate	rse side for edu calculation info			
				Payments		STATE PAYMENT		
				1 08/15/2023				
				2 / /	Mun:	TAX SUMMAF icipal + Edu		
		ТСТРАТ. ТАХ	493.67	3 / /	Т	OTAL TAX	4:	93.67
	TOTAL MUNICIPAL TAX 4 MUNICIPAL STATE PAYMENT		199.07		TOTAL STATE PAYMENT			
	MUNICIPAL N			4 / /	TOTAL NET	TAX DUE		
	DET	ACH THE STUB BELO	OW AND RE	TURN WITH YOU	R PAYMENT			

PAYMENT DUE	TAX YEAR
08/15/2023	2023
OWNER NAME	•
LOWER MAIN AND 100C LLC	
PARCEL ID	
100-066-	
AMOUNT	
DUE	
AMOUNT	
PAID	

MAIL TO:

VILLAGE OF JOHNSON PO BOX 603

JOHNSON VT 05656

802-635-2611

TAX BILL

PARCEL ID	BILL DATE	TAX YEAR
576-015.	09/20/2023	2023

Location: 51 CREAMERY RD Description: 0.32 AC & DWL

OWNER MACGREGOR ROBERT GORDON LIVING TRUST MACGREGOR ROBERT GORDON - TRUSTEE 51 CREAMERY RD JOHNSON VT 05656

MUNICIPAL NET TAX DUE

HOUSESITE TAX INFORMATION	N
SPAN # 336-104-10707 SCL COL	DE:104
TOTAL PARCEL ACRES	0.32
HOUSESITE VALUE 1	42,400
HOUSESITE EDUCATION TAX	
HOUSESITE MUNICIPAL TAX	257.03
HOUSESITE TOTAL TAX	257.03
FOR INCOME TAX PURPOSES	

TOTAL NET TAX DUE

	ASSESSED VAL	UE								
REAL		142,400								
TOTAL TAXAB	LE VALUE	142,400								
GRAND LIST	VALUES	1,424.00								
	MUNICIPAL TA	XES				E	DUCATIO	N TAXES		
TAX RATE NAME	TAX RATE	x GRAND LIST =	TAX	KES	TAX RATE NAME	TA	X RATE	x GRAND L	IST =	TAXES
VILL TAX	0.1805	x1,424.00=	25	7.03	See revers tax rate ca	se side for alculation				
				-	Payments 1 08/15/2023	EDUCATI	ON STAI	E PAYMEN	r	
					2 / /		Munici	AX SUMMA pal + Ed		
	TOTAL MUNI	CIPAL TAX	257	7.03	5 / /		TOTA	L TAX		257.03
	MUNICIPAL STAT	E PAYMENT		ŀ	4 / /	TOTAL S	TATE PA	YMENT		

DETACH THE STUB BELOW AND RETURN WITH YOUR PAYMENT

PAYMENT DUE	TAX YEAR						
08/15/2023	2023						
OWNER NAME							
MACGREGOR ROBERT GORDON LIVING TR	MACGREGOR ROBERT GORDON LIVING TRUST						
PARCEL ID							
576-015-	576-015-						
AMOUNT							
DUE							
AMOUNT							
PAID	ID						

MAIL TO:

VILLAGE OF JOHNSON PO BOX 603

JOHNSON VT 05656

802-635-2611

TAX BILL

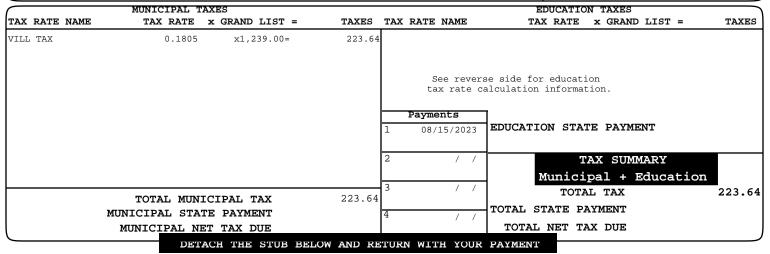
PARCEL II)	BILL 3	DATE	TAX	YEAR
581-004.		09/20/	2023	2023	
Location: 8	STIL	L RD			

Description: 0.73 AC & DWL

OWNER MACH JACOB 8 STILL RD JOHNSON VT 05656

HOUSESITE TAX INFORMATION	1
SPAN # 336-104-10237 SCL COD	E:104
TOTAL PARCEL ACRES	0.73
HOUSESITE VALUE 10	53,900
HOUSESITE EDUCATION TAX	
HOUSESITE MUNICIPAL TAX	295.84
HOUSESITE TOTAL TAX	295.84
FOR INCOME TAX PURPOSES	

ASSESSED	VALUE		
REAL	163,900		
EXEMPTION			
VETERANS	- 40,000	-	
TOTAL TAXABLE VALUE	123,900		
GRAND LIST VALUES	1,239.00		



PAYMENT DUE	TAX YEAR	
08/15/2023	2023	
OWNER NAME		_
MACH JACOB		
PARCEL ID		
581-004-		
AMOUNT		
DUE		
AMOUNT		
PAID		

PAYABLE TO MAIL TO		VILLZ JC	PO BC	OF J 0X 603 VT 056		ISON		
	ртпп		802-63	85-2611				
PARCEL I	D BILL DA	TE TAX YEAR						
133-040.	09/20/20	23 2023						
	70 KATY WIN W n: 1989 TITAN	MH			SPAN #	# 336-104-114	40 SCL CODE	:104
OWNER	MACHIA GLEN 70 KATY WIN V JOHNSON VT (
						FOR INCOME	TAX PURPOSES	
(ASSESSED VA	LUE				<u> </u>		
REAL TOTAL TAXA		16,600 						
GRAND LIST		166.00						
GRAND HIST	MUNICIPAL TZ					EDUCATIO		
TAX RATE NAME		x GRAND LIST =	TAXES	TAX RATE N	AME		x GRAND LIST =	TAXES
VILL TAX	0.1805	x166.00=	29.9	See tax Paymen	rate cal	e side for educati lculation informat EDUCATION STAT	ion.	
	TOTAL MUNI MUNICIPAL STAT MUNICIPAL NE DEWM	E PAYMENT	29.96 LOW AND R	4	/ /	Munici TOTA TOTAL STATE PA TOTAL NET TA	pal + Education L TAX NYMENT	29.96

PAYMENT DUE	TAX YEAR							
08/15/2023	2023							
OWNER NAME	•							
MACHIA GLEN								
PARCEL ID								
133-040-								
AMOUNT								
DUE								
AMOUNT	NT							
PAID								

PAYABLE I MAIL I TAX		L	VILL.	AGE POB DHNSON 802-6	OX 6 VT	503 056	556	NSON
				002-0	55-2	2011	-	
PARCEL 1		BILL DATE						
100-150.		09/20/2023	2023)				
Location: Descriptio								# 336-104-11083 SCL CODE:104 L PARCEL ACRES 0.10
OWNER	WESTC PO BO	AL NEAL OTT KATE X 104 ON VT 056	556					
	001110	011 11 05						FOR INCOME TAX PURPOSES
	ASSE	SSED VALU	E					
REAL			124,000					
TOTAL TAXA	ABLE VA	LUE	124,000	•				
GRAND LIST	VALUES	5	1,240.00					
TAX RATE NAME		NICIPAL TAXE TAX RATE x	S GRAND LIST =	TAXE	s tax	RATE]	NAME	EDUCATION TAXES TAX RATE x GRAND LIST = TAXES
VILL TAX		0.1805	x1,240.00=	223.	1	tax Paymer	rate ca nts 5/2023 / /	rse side for education calculation information. EDUCATION STATE PAYMENT TAX SUMMARY Municipal + Education
	T	OTAL MUNICI	PAL TAX	223.	82 3		/ /	TOTAL TAX 223.82
		IPAL STATE			4		/ /	TOTAL STATE PAYMENT
	MUN	ICIPAL NET						TOTAL NET TAX DUE
		DETACI	I THE STUB BE	HOW AND	RETURN	L MT.I.F	I YOUR	K PAYMEN'I

PAYMENT DUE	TAX YEAR						
08/15/2023	2023						
OWNER NAME	•						
MACNEAL NEAL							
PARCEL ID							
100-150-							
AMOUNT							
DUE							
AMOUNT	UNT						
PAID							

PAYABLE TO: MAIL TO: TAX BI		VILLZ JC	AGE PO BO DHNSON	XC	603		NSON			
IAA DI			802-6	35-	2611	L				
PARCEL ID	BILL DATE	TAX YEAR)							
600-005.	09/20/2023	2023								
Location: 5 LOWE	R MAIN W					\bigcap				
Description: 0.3	5 AC & OFFI	ICE/4 APTS				SPAN	# 336-104 ·	-10564	SCL CODE	
PO B	STREET NO OX 411 SON VT 056					TOTAL	PARCEL A	ACRES		0.35
							FOR INC	COME TAX	PURPOSES	,
ASS	ESSED VALUE	2								
REAL	_	217,900								
TOTAL TAXABLE V	ALUE	217,900								
GRAND LIST VALUE	S	2,179.00								
TAX RATE NAME	UNICIPAL TAXE: TAX RATE x (TAXES	TAY	RATE	NAME	-	CATION TAXE RATE x GRA		TAXES
VILL TAX	0.1805	x2,179.00=	393.3		Se	e revers	se side for ealculation in	ducation		TALES
				1	Payme 08/1	nts 5/2023	EDUCATION	STATE PAY	MENT	
				2		/ /	Mu		Education	
MUNI	TOTAL MUNICI CIPAL STATE :	PAYMENT	393.3	1 4		/ /	TOTAL STA	TOTAL TAX TE PAYMENT ET TAX DUI	r	393.31
MUI	DETTACH	TAX DUE THE STUB BE	LOW AND F	ETUR	N WITI	H YOUR		GI IAA DUI		

PAYMENT DUE	TAX YEAR						
08/15/2023	2023						
OWNER NAME	-						
MAIN STREET NO 5 LLC							
PARCEL ID							
600-005-							
AMOUNT							
DUE	DUE						
AMOUNT	INT						
PAID							

MAIL TO:

VILLAGE OF JOHNSON PO BOX 603

JOHNSON VT 05656

TAX BILL

802-635-2611

PARCEL ID	BILL DATE	TAX YEAR
529-010.	09/20/2023	2023

Location: 66, 202, 203 & 418 RIVER RD E Description: 14.19 AC & BLDGS- 2.15 AC IN VILLAGE

OWNER MANCHESTER INVESTMENTS INC PO BOX 304 JOHNSON VT 05656

SPAN	# 336-104-10716 PARCEL ACRES	
TOTAL	PARCEL ACRES	

SCL CODE:104 13.28

FOR INCOME TAX PURPOSES

\bigcap	ASSESSED VA	LUE								
REAL		493,170								
_	TAXABLE VALUE	493,170	\downarrow							
										$ \longrightarrow$
TAX RATE I	MUNICIPAL TA NAME TAX RATE		TAXE	ES TAX	RATE NAME		DUCATION X RATE	N TAXES X GRAND LI	IST =	TAXES
VILL TAX	0.1805	x4,931.70=	890.		tax rate c	se side for alculation				
				1	Payments 08/15/2023	EDUCATIO	ON STAT	E PAYMENT	1	
				2	/ /	1	Municip	AX SUMMAF pal + Edu	ucation	
	TOTAL MUNI MUNICIPAL STAT		890.	.17	/ /	TOTAL S	-	L TAX YMENT		890.17
	MINICIPAL SIAI			4	/ /	TOTAL	NET TA	אווס צ		

DETACH THE STUB BELOW AND RETURN WITH YOUR PAYMENT

PAYMENT DUE	TAX YEAR			
08/15/2023	2023			
OWNER NAME				
MANCHESTER INVESTMENTS INC				
PARCEL ID				
529-010-				
AMOUNT				
DUE				
AMOUNT				
PAID				

MAIL TO:

VILLAGE OF JOHNSON PO BOX 603

JOHNSON VT 05656

TAX BILL

802-635-2611

PARCEL ID	BILL DATE	TAX YEAR
585-035.	09/20/2023	2023

Location: 81 UPPER FRENCH HILL RD Description: 18.32 AC & 1 APT BLDG-.78 AC VILLAGE

MUNICIPAL NET TAX DUE

OWNER MANCHESTER INVESTMENTS INC PO BOX 304 JOHNSON VT 05656

SPAN #	336-104-10842 PARCEL ACRES
TOTAL	PARCEL ACRES

SCL CODE:104 18.32

FOR INCOME TAX PURPOSES

TOTAL NET TAX DUE

\square	ASSESSED VA	LUE								
REAL		1,250								
TOTAL	TAXABLE VALUE	1,250								
GRAND	LIST VALUES	12.50								
	MUNICIPAL 1	AXES					EDUCATIO	N TAXES		
TAX RATE	NAME TAX RATE	x GRAND LIST =	TAX	ES TA	X RATE NAME	T	AX RATE	x GRAND LIST	=	TAXES
VILL TAX	0.1805	x12.50=	2	2.26	See revers tax rate ca					
				1	Payments 08/15/2023	EDUCAT	ION STAT	FE PAYMENT		
				2	/ /		Munici	AX SUMMARY pal + Educa AL TAX	ition	2.26
	TOTAL MUN MUNICIPAL STA	ICIPAL TAX TE PAYMENT	2	. 26		TOTAL S	STATE PA	AYMENT		

DETACH THE STUB BELOW AND RETURN WITH YOUR PAYMENT

PAYMENT DUE	TAX YEAR				
08/15/2023	2023				
OWNER NAME	•				
MANCHESTER INVESTMENTS INC					
PARCEL ID					
585-035-					
AMOUNT					
DUE					
AMOUNT					
PAID					

MAIL TO:

VILLAGE OF JOHNSON PO BOX 603

JOHNSON VT 05656

802-635-2611

TAX BILL

PARCEL ID	BILL DATE	TAX YEAR
00-140.	09/20/2023	2023

Location: 208 RAILROAD ST Description: 1.02 AC & DWL/2 APTS

OWNER MANCHESTER SETH J - LIFE ESTATE 208 RAILROAD ST JOHNSON VT 05656

HOUSESITE TAX INFORMATION	N
SPAN # 336-104-10727 SCL COI	DE:104
TOTAL PARCEL ACRES	1.02
HOUSESITE VALUE 1	22,500
HOUSESITE EDUCATION TAX	
HOUSESITE MUNICIPAL TAX	221.11
HOUSESITE TOTAL TAX	221.11
FOR INCOME TAX PURPOSES	

	ASSESSED VAL	UE								
REAL		236,700								
TOTAL TAXABL	-	236,700								
GRAND LIST V		2,367.00								
TAX RATE NAME	MUNICIPAL TA TAX RATE	XES x GRAND LIST =	ТΑ	XES	TAX RATE NAME		DUCATIC X RATE	N TAXES x GRAND LIS	г = т	TAXES
VILL TAX	0.1805	x2,367.00=		27.24	See revers tax rate ca Payments 1 08/15/2023	se side for alculation	educat. informa DN STA	ion tion. TE PAYMENT		
1	TOTAL MUNIC MUNICIPAL STAT MUNICIPAL NE	E PAYMENT	42	7.24	2 / / 3 / / 4 / /	TOTAL S	Munici TOTA TATE P.	AX SUMMARY pal + Educ AL TAX AYMENT AX DUE	ation	27.24

DETACH THE STUB BELOW AND RETURN WITH YOUR PAYMENT

PAYMENT DUE	TAX YEAR						
08/15/2023	2023						
OWNER NAME	NAME						
MANCHESTER SETH J - LIFE ESTATE							
PARCEL ID	PARCEL ID						
500-140-							
AMOUNT							
DUE							
AMOUNT							
PAID							

MAIL TO:

VILLAGE OF JOHNSON PO BOX 603

JOHNSON VT 05656

TAX BILL

802-635-2611


PARCEL ID	BILL DATE	TAX YEAR
133-060.	09/20/2023	2023

Location: 90 KATY WIN W Description: 1988 COMMODORE NOVA MH

OWNER MANSFIELD DARYL C PO BOX 283 JEFFERSONVILLE VT 05464

HOUSESITE TAX INFORMATION	1
SPAN # 336-104-10466 SCL COD	E:104
HOUSESITE VALUE	10,900
HOUSESITE EDUCATION TAX	
HOUSESITE MUNICIPAL TAX	19.67
HOUSESITE TOTAL TAX	19.67
FOR INCOME TAX PURPOSES	

ASSESSED VA	LUE			`
REAL	10,900			
TOTAL TAXABLE VALUE	10,900			
GRAND LIST VALUES	109.00			
MUNICIPAL	TAXES		EDUCATION TAXES	
TAX RATE NAME TAX RATE	x GRAND LIST =	TAXES TAX RATE NAM	E TAX RATE x GRAND LIST =	TAXES
VILL TAX 0.1805	x109.00=	19.67		



PAYMENT DUE	TAX YEAR							
08/15/2023	2023							
OWNER NAME	VER NAME							
MANSFIELD DARYL C								
PARCEL ID								
133-060-								
AMOUNT								
DUE								
AMOUNT								
PAID								

PAYABLE MAIL	_		V		AGE PO I DHNSOI	зох	603		NSON	1			
					802-0	535-	2611	L					
PARCEL	ID	BILL D	ATE TA	X YEAR)								
576-035.		09/20/2	023 202	23)								
Location:	103 & 1	105 CRE#	AMERY F	RD				\bigcap					
Descripti	on: 0.7	AC & DV	WL					SPAN	# 336-10	04-113	40	SCL CODE	:104
								TOTAL	PARCEL	ACRES	3		0.70
OWNER		'IELD SH REAMERY		I									
	JOHNS	ON VT	05656										
									FOR I	INCOME	TAX PI	JRPOSES	
	ASSE	SSED VA	ALUE										
REAL				252,700									
TOTAL TAX	ABLE VA	LUE	;	252,700	-								
GRAND LIS	T VALUE:	5	2	,527.00									
		NICIPAL 1								DUCATIO			
TAX RATE NAM	E	TAX RATE			TAX		RATE	NAME	TA	X RATE	x GRANI) LIST =	TAXES
VILL TAX		0.1805	¥2,	527.00=	490	1 2	tax Paymer	k rate ca	se side for alculation	informat ON STAT	ion. TE PAYMI AX SUM	MARY	
						3		/ /	2			Educatio	
		OTAL MUN			456				TOTAL S	-	L TAX		456.12
		IPAL STA				4		/ /		NET TA			
	MUN.	ICIPAL N								MET TA	AN DUE		
		DEI	FACH THE	STUB BE	CLOW AND	RETUR	N WITH	H YOUR	PAYMENT				

PAYMENT DUE	TAX YEAR						
08/15/2023	2023						
OWNER NAME	•						
MANSFIELD SHARON L	MANSFIELD SHARON L						
PARCEL ID							
576-035-							
AMOUNT							
DUE							
AMOUNT	NT						
PAID							

MAIL TO:

VILLAGE OF JOHNSON PO BOX 603

JOHNSON VT 05656

TAX BILL

			00
٢D	BILL DATE	TAX YEAR	

802-635-2611


PARCEL ID	BILL DATE	TAX YEAR
405-180.	09/20/2023	2023

Location: 570 CLAY HILL Description: .74 AC & DWL

OWNER MANSUR SHAWN I & SARA L 570 CLAY HILL JOHNSON VT 05656

HOUSESITE TAX INFORMATION	
SPAN # 336-104-11453 SCL CODE: 104	
TOTAL PARCEL ACRES 0.74	
HOUSESITE VALUE 187,200	
HOUSESITE EDUCATION TAX	
HOUSESITE MUNICIPAL TAX 337.90	
HOUSESITE TOTAL TAX 337.90	
FOR INCOME TAX PURPOSES	

ASSESSE	D VALUE			
REAL	187,200			
TOTAL TAXABLE VALUE	187,200			
GRAND LIST VALUES	1,872.00			
MUNICI	IPAL TAXES		EDUCATION TAXES	
TAX RATE NAME TAX	RATE x GRAND LIST =	TAXES TAX RATE NAME	TAX RATE x GRAND LIST =	TAXES



PAYMENT DUE	TAX YEAR						
08/15/2023	2023						
OWNER NAME	•						
MANSUR SHAWN I & SARA L	MANSUR SHAWN I & SARA L						
PARCEL ID							
405-180-							
AMOUNT	NT						
DUE							
AMOUNT							
PAID							

PAYABLE '	ΓΟ:		VILLZ JC	AGE PO B DHNSON	ox e	503		N		
TAX	BII			802-6	35-2	2611				
PARCEL	ID	BILL DATE	E TAX YEAR							
200-095.		09/20/202	3 2023							
Location: Descriptio							PAN # 336- DTAL PARCI	104-11134 EL ACRES	SCL CODE	2:104 2.10
OWNER	PO BC	RUK EDWAR DX 126 I HYDE PAR								
							FOR	INCOME TAX	PURPOSES	J
	ASSE	SSED VALU	Έ							
REAL			80,800							
TOTAL TAX	ABLE VA	LUE	80,800							
GRAND LIS	T VALUE	S	808.00							
		NICIPAL TAX						EDUCATION TAX		
TAX RATE NAME	5	<u>TAX RATE x</u> 0.1805	GRAND LIST = x808.00=	TAXE : 145.			everse side :	TAX RATE x GR	AND LIST =	TAXES
						Payments 08/15/2		FION STATE PA	YMENT	
					2	/	/		UMMARY	
	MUNIC	OTAL MUNIC IPAL STATE ICIPAL NET	PAYMENT	145.8	34 4	/	/	TOTAL TA STATE PAYMEN AL NET TAX DU	Т	145.84
		DETAC	H THE STUB BE	LOW AND	RETURN	WITH Y	OUR PAYMEN	т		

PAYMENT DUE	TAX YEAR						
08/15/2023	2023						
OWNER NAME							
MANTURUK EDWARD P	MANTURUK EDWARD P						
PARCEL ID							
200-095-							
AMOUNT							
DUE							
AMOUNT							
PAID							

PAYABLE TO MAIL TO TAX):	I.		PO E JOHNSON	30X 6 1 VT	05656	NSON	I		
				802-6	535-2	611				
PARCEL II	D	BILL DAT	E TAX YEAF	2						
200-085.	(09/20/202	3 2023	J						
Location: 1 Description							# 336-10	4-10509 ACRES	SCL CODE	:104 0.35
OWNER	MANTU PO BO	RUK REVOO X 126	RD P - TRUS C LIVING TR 7T 05665				FOR I	NCOME TAX	PURPOSES	
	ASSE	SSED VALU	JE							
REAL TOTAL TAXAE			33,50 33,50	0						
GRAND LIST			335.0	0						
TAX RATE NAME	-	NICIPAL TAX FAX RATE X	ES GRAND LIST =	TAXE	S TAX I	RATE NAME		DUCATION TAX K RATE x GR	ES AND LIST =	TAXES
VILL TAX		0.1805	x335.00=	60	. 47		se side for alculation	education information.		
					I	Payments 08/15/2023	EDUCATIO	ON STATE PA	YMENT	
	TC	OTAL MUNIC	IPAL TAX	60.	2 47	/ /		funicipal TOTAL TA		n 60.47
		IPAL STATE		BELOW AND	4	/ /	TOTAL	TATE PAYMEN		

PAYMENT DUE	TAX YEAR						
08/15/2023	2023						
OWNER NAME							
MANTURUK EDWARD P - TRUSTEE							
PARCEL ID							
200-085-							
AMOUNT							
DUE							
AMOUNT	T						
PAID							

		JC	HNSON	VT	056	56						
TAX BI			802-6	35-2	2611							
PARCEL ID	BILL DATE	TAX YEAR										
105-030.	09/20/2023	2023										
Location: 48 ST Description: 197			1	SPAN	# 336-10	94-103	68	SCL C	ODE:10	04		
48 SI	LE KIMBERLY I JOHNS ST SON VT 056						FOR I	NCOME	TAX	PURPOS:	ES	
ASSI	ESSED VALUE											$ \longrightarrow $
REAL		3,200										
TOTAL TAXABLE VA		3,200										
	UNICIPAL TAXES							DUCATIO	N TAXE	S		$ \longrightarrow $
TAX RATE NAME	TAXES	TAX	RATE N	AME				ND LIST	=	TAXES		
VILL TAX	0.1805	x32.00=	5.'		tax Paymen	rate ca	se side for alculation EDUCATIC	informat DN STAT	TE PAY	MMARY		
MUNIC	OTAL MUNICIE CIPAL STATE E NICIPAL NET T DETACH	AYMENT	5.7 Low and F	4	N WITH	/ / / / YOUR	TOTAL SI TOTAL	TOTA	AL TAX	•	tion	5.78

VILLAGE OF JOHNSON PO BOX 603

PAYABLE TO: MAIL TO:

PAYMENT DUE	TAX YEAR						
08/15/2023	2023						
OWNER NAME							
MARBLE KIMBERLY M HILL							
PARCEL ID							
105-030-							
AMOUNT							
DUE							
AMOUNT							
PAID							

PAYABLE T MAIL T	0:		JC VILL	AGE PO B DHNSON	OX	603		NSON	1			
TAX	BTT	مله		802-6	35-	261	1					
PARCEL I	D	BILL DATE	TAX YEAR	١								
604-025.		09/20/2023	2023)								
Location: 4 Description OWNER	n: 0.29 MARTI 355 W							# 336-10			SCL CODE	:104 0.29
								FOR I	INCOME	TAX PI	JRPOSES	
	ASSE	SSED VALUE	1									
REAL			28,300									
TOTAL TAXA	BLE VA	LUE	28,300									
GRAND LIST	VALUE	5	283.00									
		NICIPAL TAXES							DUCATION			
TAX RATE NAME VILL TAX		TAX RATE x C	x283.00=	<u>TAXE</u> 51.		ta	ee revers x rate ca	TA se side for alculation	educatio	on) LIST =	TAXES
					1 2 3	Payme 08/2	/ /	EDUCATIO	T <i>i</i> Municir	AX SUM		
	т	OTAL MUNICIE	PAL TAX	51.			/ /			L TAX		51.08
		IPAL STATE			4		/ /	TOTAL ST				
	MUN	ICIPAL NET 1						1	NET TA	X DUE		
		DENACH	THE STUB BE	HOW AND	KETUR	N WIT	H YOUR	EAST MENT				

PAYMENT DUE	TAX YEAR						
08/15/2023	2023						
OWNER NAME	OWNER NAME						
MARTIN YVONNE							
PARCEL ID	PARCEL ID						
604-025-							
AMOUNT	AMOUNT						
DUE							
AMOUNT							
PAID							

PAYABLE	ТО:	

MAIL TO:

VILLAGE OF JOHNSON PO BOX 603

JOHNSON VT 05656

TAX BILL

802-635-2611

PARCEL ID	BILL DATE	TAX	YEAR
133-035.	09/20/2023	2023	

Location: 69 KATY WIN W Description: 1988 DEROSE MH

OWNER MCALLISTER JR PAUL G & ANA A MCALLISTER SR PAUL G 69 KATY WIN W JOHNSON VT 05656

(нс	DUSESITE TAX INFORMAT	ION
SPAN # 33	36-104-11329 SCL (CODE:104
HOUSESIT	'E VALUE	9,300
HOUSESIT	E EDUCATION TAX	
HOUSESIT	E MUNICIPAL TAX	16.79
HOUSESIT	'E TOTAL TAX	16.79
L F	FOR INCOME TAX PURPOS	ES

	ASSESSED VALU	3					
REAL		9,300					
TOTAL TAXABLE	E VALUE	9,300					
GRAND LIST VA	LUES	93.00					
	MUNICIPAL TAXE	S			EDUCATIC	N TAXES	
TAX RATE NAME	TAX RATE x	GRAND LIST =	TAXES	TAX RATE NAME	TAX RATE	x GRAND LIST =	TAXES
VILL TAX	0.1805	x93.00=	16.79				
						tion. CATION TAX	
				1 08/15/2023	DUCATION STAT		

		EDUCATION NET TAX DUE
	2 / /	TAX SUMMARY
		Municipal + Education
TOTAL MUNICIPAL TAX 16.79	3 / /	TOTAL TAX 16.79
MUNICIPAL STATE PAYMENT	4 / /	TOTAL STATE PAYMENT
MUNICIPAL NET TAX DUE		TOTAL NET TAX DUE
DETACH THE STUB BELOW AND RE	TURN WITH YOUR	PAYMENT

PAYMENT DUE	TAX YEAR					
08/15/2023	2023					
OWNER NAME						
MCALLISTER JR PAUL G & ANA A						
PARCEL ID						
133-035-						
AMOUNT	AMOUNT					
DUE						
AMOUNT						
PAID						

PAYABLE TO MAIL TO TAX			PO BO HNSON	OX 6 VT	03 05656	NSON	
			802-63	35-2	611		
PARCEL ID	BILL DATE	TAX YEAR					
102-005.	09/20/2023	2023					
Location: MC Description:						# 336-104-11594 L PARCEL ACRES	SCL CODE:104 0.06
9	ACCUIN LARRY E 941 CEMETERY RI JOHNSON VT 056)	R				
						FOR INCOME TAX	PURPOSES
	ASSESSED VALUE	6					
REAL		400					
TOTAL TAXABL	E VALUE	400					
GRAND LIST V	ALUES	4.00					
TAX RATE NAME	MUNICIPAL TAXE TAX RATE x (TAXES	TAX R	ATE NAME	EDUCATION TAX TAX RATE x GR	
VILL TAX	0.1805	x4.00=	0.7			ese side for education calculation information.	YMENT
	TOTAL MUNICI MUNICIPAL STATE MUNICIPAL NET	PAYMENT	0.7	4	/ / / / / /	Municipal TOTAL TAX TOTAL STATE PAYMEN TOTAL NET TAX DU	Т

PAYMENT DUE	TAX YEAR					
08/15/2023	2023					
OWNER NAME						
MCCUIN LARRY E & KATHLEEN R	MCCUIN LARRY E & KATHLEEN R					
PARCEL ID	PARCEL ID					
102-005-	102-005-					
AMOUNT						
DUE	2					
AMOUNT	JNT					
PAID						

PAYABLE TO: MAIL TO: TAX B		VILLZ JC	AGE PO BO DHNSON)X 6	03	NSON			
			802-63	85-2	611				
PARCEL ID	BILL DA	TE TAX YEAR							
102-020.	09/20/20	23 2023							
Location: MCC Description:						# 336-104-1		SCL CODE	:104 3.03
94	CCUIN LARRY 41 CEMETERY DHNSON VT 0		R			FOR INCO	ለፑ ጥለያ	DIIPDOSES	
	ASSESSED VAL	JUE				FOR INCO		FORFODED	
REAL TOTAL TAXABLE		37,300 37,300							
GRAND LIST VA		373.00							
TAX RATE NAME		XES x GRAND LIST =	TAXES	-	ATE NAME		TION TAXE E x GRA	S ND LIST =	TAXES
VILL TAX	0.1805	x373.00=	67.3			se side for educ alculation infor EDUCATION S	mation.	MENT	
м	TOTAL MUNI UNICIPAL STAT MUNICIPAL NE	E PAYMENT	67.3	4	/ / / / / /	TC TOTAL STATE TOTAL NET)TAL TAX PAYMENI	Education	n 67.33

PAYMENT DUE	TAX YEAR					
08/15/2023	2023					
OWNER NAME						
MCCUIN LARRY E & KATHLEEN R						
PARCEL ID						
102-020-	102-020-					
AMOUNT						
DUE	JE					
AMOUNT						
PAID						

PAYABLE T MAIL T	0:		V		AGE PO I OHNSOI	зох	603		NSON	T		
TAX	BII	ηL			802-0	535·	-261	1				
PARCEL I	D	BILL DA	ATE TA	X YEAR)			_				
100-185.	(09/20/20		3]							
Location: 3	301 LOV	VER MAIN	J E		•			\bigcap				
Description	n: .9 A	AC & 2	APT BLI	DG					# 336-10 L PARCEL	4-10382 ACRES	SCL CO	DE:104 0.90
OWNER		LOUGH D K HILL										
		N MA 0										
									FOR I	NCOME TAX	X PURPOSES	5
	ASSE	SSED VA	LUE									
REAL			1	43,800								
TOTAL TAXA	BLE VA	LUE	1	43,800	-							
GRAND LIST	VALUES	5	1,	438.00								
		NICIPAL T								DUCATION TA		
TAX RATE NAME VILL TAX		TAX RATE 0.1805		LIST =	TAX 259	ES TA	X RATE	NAME	TA	K RATE X G	RAND LIST =	TAXES
									se side for alculation	education information.		
						1	Payme 08/	ents 15/2023	EDUCATIO	ON STATE P	AYMENT	
						2		/ /	M	funicipal	SUMMARY + Educat:	
		OTAL MUN	-		259	-		, /		TOTAL T		259.56
		IPAL STA				4		/ /		FATE PAYME NET TAX D		
	MUN	ICIPAL N				DIRUDA			PAYMENT	NET TAX D	0E	
				<u>эт өр - В</u>								

PAYMENT DUE	TAX YEAR							
08/15/2023	2023							
OWNER NAME								
MCCULLOUGH DONALD								
PARCEL ID								
100-185-								
AMOUNT								
DUE								
AMOUNT								
PAID								

PAYABLE	TO:	

MAIL TO:

VILLAGE OF JOHNSON PO BOX 603

JOHNSON VT 05656

802-635-2611

TAX BILL

PARCEL ID	BILL DATE	TAX YEAR
515-020.	09/20/2023	2023

Location: 46 CLARK AVE Description: 0.21 AC & DWL

OWNER MCGOWN LORRAINE RUTH DENSMORE 46 CLARK ST JOHNSON VT 05656

HOUSESITE TAX INFORMATION	N
SPAN # 336-104-10767 SCL COD	E:104
TOTAL PARCEL ACRES	0.21
HOUSESITE VALUE 1	40,900
HOUSESITE EDUCATION TAX	
HOUSESITE MUNICIPAL TAX	254.32
HOUSESITE TOTAL TAX	254.32
FOR INCOME TAX PURPOSES	

	ASSESSED VAL	UE								
REAL		140,900								
TOTAL TAXAB	-	140,900								
GRAND LIST		1,409.00								
TAX RATE NAME	MUNICIPAL TAX TAX RATE X	KES K GRAND LIST =	ТАХ		RATE NAME		DUCATIC K RATE	N TAXES x GRAND LIS	277 -	TAXES
VILL TAX	0.1805	x1,409.00=		4.32		se side for alculation	educat: informa ON STA	ion tion. TE PAYMENT		
	TOTAL MUNIC MUNICIPAL STATE MUNICIPAL NET	E PAYMENT	254	2 . 32 4	/ / / /	TOTAL ST	Munici TOTA TATE PA	'AX SUMMAR' .pal + Edu AL TAX AYMENT AX DUE		254.32

DETACH THE STUB BELOW AND RETURN WITH YOUR PAYMENT

PAYMENT	DUE	TAX YEAR									
08/15/2023		2023									
OWNER NAME	OWNER NAME										
MCGOWN LORRAINE R	MCGOWN LORRAINE RUTH DENSMORE										
PARCEL ID											
515-020-											
AMOUNT											
DUE											
AMOUNT											
PAID											

		JOH	INSON	VT 05	656			
TAX BI	616	8	802-63	5-261	1			
PARCEL ID	BILL DATE	TAX YEAR						
615-080.	09/20/2023	2023						
Location: 126 PA Description: 200		LINE SPRINGE	BROOK		SPAN		ITE TAX INFOR 94-11930 SC	MATION L CODE:104
OWNER MCNAULTY CHARMAINE N PO BOX 237 JOHNSON VT 05656					HOUSE		LUE UCATION TAX NICIPAL TAX	42,000 75.81
					HOUSE	SITE TO FOR I	TAL TAX NCOME TAX PUR	75.81
ASSI	ESSED VALUE							
REAL		42,000						
TOTAL TAXABLE VA	LUE —	42,000						
GRAND LIST VALUE	S	420.00						
	JNICIPAL TAXES		TAXES		NAME		DUCATION TAXES	IST = TAXES
TAX RATE NAME	TAX RATE x G	RAND LIST = x420.00=	75.81	TAX RATE	NAME	14/	KRATE X GRAND I	1151 = TAAES
						se side for alculation	education information.	
				Payme 1 08/	ents 15/2023	EDUCATIO	ON STATE PAYMEN	r
				2	/ /	M	TAX SUMMA Municipal + Ed	ucation
MUNIC	OTAL MUNICIP IPAL STATE P	AYMENT	75.81	4	/ /		TOTAL TAX	75.81
MUN	ICIPAL NET T	AX DUE THE STUB BELC				1	NET TAX DUE	

VILLAGE OF JOHNSON PO BOX 603

PAYABLE TO: MAIL TO:

PAYMENT DUE	TAX YEAR									
08/15/2023	2023									
OWNER NAME										
MCNAULTY CHARMAINE N										
PARCEL ID										
615-080-										
AMOUNT										
DUE										
AMOUNT										
PAID										

PAYABLE MAIL TAX		41.	VILLZ JC	PO E	BOX (VT	503 05656		N		
		1		002-0		2011				
PARCEL	ID	BILL DATE	TAX YEAR							
131-090.		09/20/2023	2023							
Location:	198 KA	TY WIN RD				\bigcap				
Descripti	on: MHU					SPA	AN #336-1	.04-10442	2 SCL CODE:	104
OWNER	198 F	EENEY AMANI KATY WIN RI SON VT 056)							
							FOR	INCOME 7	TAX PURPOSES	
(ASSI	ESSED VALUE	2							
REAL			6,200							
TOTAL TAX	ABLE VA	LUE –	6,200							
GRAND LIS	T VALUE	S	62.00							
		JNICIPAL TAXE						EDUCATION		
TAX RATE NAM	IE	TAX RATE x (x62.00=			RATE NAME	<u> </u>	AX RATE 2	K GRAND LIST =	TAXES
							verse side fo e calculation			
					1	Payments 08/15/20:	23 EDUCAT	ION STATE	PAYMENT	
					2	/		Municipa	X SUMMARY al + Education	
	Т	OTAL MUNICI	PAL TAX	11.		/		TOTAL		11.19
		IPAL STATE			4	/	/	STATE PAY		
	MUN	ICIPAL NET						L NET TAX	DUE	
		DETACH	THE STUB BE	LOW AND	RETURN	V WITH YO	UR PAYMEN	Ľ		

PAYMENT DUE	TAX YEAR					
08/15/2023	2023					
OWNER NAME						
MCSWEENEY AMANDA						
PARCEL ID						
131-090-						
AMOUNT						
DUE						
AMOUNT						
PAID						

PAYABLE TO MAIL TO	0:	-	JC VILL	AGE PO B DHNSON	OX 6	503	INSO	N		
TAX	ВТТ			802-6	35-2	2611				
PARCEL I	D I	BILL DATE	TAX YEAR	١						
619-015.	0	9/20/2023	2023)						
Location: 2 Description						SPAN	1 # 336-1	04-10648	3 SCL CODE:	:104
OWNER	PO BOX	I TERRY 483 DN VT 0565	56							
							FOR	INCOME 7	TAX PURPOSES	
	ASSES	SSED VALUE								
REAL			7,500							
TOTAL TAXA	BLE VAL	UE —	7,500							
GRAND LIST	VALUES		75.00							
	MUN	ICIPAL TAXES		I				EDUCATION	TAXES	
TAX RATE NAME	T	AX RATE x G	x75.00=	TAXE: 13.		RATE NAME	Tź	AX RATE >	GRAND LIST =	TAXES
					1 2		/	n informatio ION STATE TAX	on.	
	<u>ም</u> ርሳ	TAL MUNICIP	ΔΤ. ΤΆΥ	13.5	3	/ /		TOTAL		13.54
		PAL STATE P		±J.,	4	/ /	TOTAL S	STATE PAY	MENT	
		CIPAL NET T.				/ /		<u>NET TAX</u>	DUE	
		DETACH	THE STUB BE	LOW AND	RETURN	WITH YOU	R PAYMENT			

PAYMENT DUE	TAX YEAR
08/15/2023	2023
OWNER NAME	
MELTON TERRY	
PARCEL ID	
619-015-	
AMOUNT	
DUE	
AMOUNT	
PAID	

PAYABLE I MAIL I	70:			JAGE PO P JOHNSON	BOX 6		NSON			
TAX	BII	ملده		802-6	535-2	611				
PARCEL 1	ID	BILL DAT	E TAX YEA	R						
625-054.		09/20/202	3 2023							
Location: Descriptio						SPAN	# 336-104	-11815	SCL CODE:	104
OWNER	207 M	ANT GARY ODDY'S MI NNA ME 0		ACEY A						
							FOR INC	COME TAX I	PURPOSES	
	ASSE	SSED VALU	Έ							
TOTAL TAXA	ABLE VA	LUE	71,90	0						
GRAND LIST	VALUE:	5	719.0	0						
	MU	NICIPAL TAX	ES	•			EDU	CATION TAXES	5	\equiv
TAX RATE NAME		TAX RATE x	GRAND LIST : x719.00=	= TAXH 129	.78		rse side for ea alculation in	formation.		TAXES
	MUNIC	OTAL MUNIC IPAL STATE IC <u>IPAL NE</u> T	PAYMENT	129.	1 2 .78 4	08/15/2023	Mu: TOTAL STA	STATE PAY TAX SU nicipal + TOTAL TAX TE PAYMENT ET TAX DUE		129.78
		ICIPAL NET		BELOW AND			TOTAL NI			

PAYMENT DUE	TAX YEAR								
08/15/2023	2023								
OWNER NAME	OWNER NAME								
MERCHANT GARY S JR & STACEY A									
PARCEL ID									
625-054-									
AMOUNT									
DUE									
AMOUNT									
PAID									

MAIL TO:

VILLAGE OF JOHNSON PO BOX 603

JOHNSON VT 05656

TAX BILL

802-635-2611

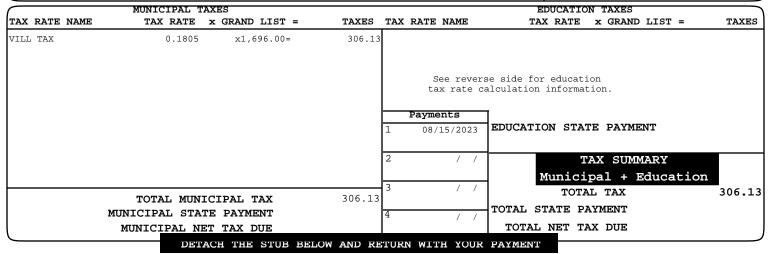
PARCEL ID	BILL DATE	TAX	YEAR
410-060.	09/20/2023	2023	

Location: 100 SCHOOL ST Description: 0.78 AC & DWL

OWNER MESSIER LARRY G 100 SCHOOL ST JOHNSON VT 05656

(HOUSESITE TAX INFORMATION	1
SPAN # 336-104-10787 SCL COD	E:104
TOTAL PARCEL ACRES	0.78
HOUSESITE VALUE 20	09,600
HOUSESITE EDUCATION TAX	
HOUSESITE MUNICIPAL TAX	378.33
HOUSESITE TOTAL TAX	378.33
FOR INCOME TAX PURPOSES	

ASSESSED	VALUE		
REAL	209,600		
EXEMPTION			
VETERANS	- 40,000	-	
TOTAL TAXABLE VALUE	169,600		
GRAND LIST VALUES	1,696.00		



PAYMENT DUE	TAX YEAR
08/15/2023	2023
OWNER NAME	•
MESSIER LARRY G	
PARCEL ID	
410-060-	
AMOUNT	
DUE	
AMOUNT	
PAID	

PAYABLE TO: MAIL TO:		VILLZ		X 603		NSON
TAX B			802-63	5-261	1	
PARCEL ID	BILL DATE	TAX YEAR		• -•		
133-020.	09/20/2023	2023				
Location: 56 K Description: 2		BERATION MH			SPAN	HOUSESITE TAX INFORMATION # 336-104-10926 SCL CODE:104
56	SSIER SHIRLEY KATY WIN W INSON VT 056				HOUSE	ESITE VALUE 38,400 ESITE EDUCATION TAX ESITE MUNICIPAL TAX 69.31
					HOUSE	FOR INCOME TAX PURPOSES 69.31
A	SSESSED VALUE	5				
TOTAL TAXABLE	VALUE	38,400				
GRAND LIST VAL		384.00				
TAX RATE NAME	MUNICIPAL TAXE TAX RATE x (TAXES	TAX RATE	NAME	EDUCATION TAXES TAX RATE x GRAND LIST = TAXE
VILL TAX	0.1805	x384.00=	69.31	S		se side for education alculation information.
				Payme 1 08/3	ents 15/2023	EDUCATION STATE PAYMENT
	TOTAL MUNICI	PAYMENT	69.31	2	/ /	TAX SUMMARY Municipal + Education TOTAL TAX 69.3 TOTAL STATE PAYMENT
M	UNICIPAL NET	TAX DUE THE STUB BE				TOTAL NET TAX DUE

PAYMENT DUE	TAX YEAR
08/15/2023	2023
OWNER NAME	•
MESSIER SHIRLEY	
PARCEL ID	
133-020-	
AMOUNT	
DUE	
AMOUNT	
PAID	

	JC	HNSON	VT 05656		
ILL		802-63	5-2611		
BTLL DATE		001 00	5 2011		
CLAY HILL				HOUSESITE TAX INFOR	MATION
.8 AC & DWL					CL CODE:104 2.80
KLEY KIM			HOUS	ESITE VALUE ESITE EDUCATION TAX	129,300
	56			ESITE TOTAL TAX	233.39 233.39 RPOSES
SSESSED VALUE	2				
	131,100				
	131,100				
		TAXES	TAX RATE NAME	TAX RATE x GRAND	LIST = TAXES
0.1805	x1,311.00=	236.64	tax rate o Payments 1 08/15/2023	EDUCATION STATE PAYMEN	
		236.64	3 / /	Municipal + Ec TOTAL TAX	
	09/20/2023 CLAY HILL .8 AC & DWL VER SCOTT NKLEY KIM 2 CLAY HILL HNSON VT 056 SSESSED VALUE VALUE UES MUNICIPAL TAXE TAX RATE x 0	BILL DATE TAX YEAR 09/20/2023 2023 CLAY HILL .8 AC & DWL VER SCOTT .8 AC & DWL VKLEY KIM .8 AC & DWL 2 CLAY HILL .8 AC & DWL SSESSED VALUE .131,100 VALUE .131,100 VALUE .1,311.00 MUNICIPAL TAXES .3 GRAND LIST =	BILL DATE TAX YEAR 09/20/2023 2023 CLAY HILL .8 AC & DWL VER SCOTT .8 AC & DWL VKLEY KIM .2 CLAY HILL HNSON VT 05656 SSESSED VALUE 131,100 VALUE 131,100 UES 1,311.00 MUNICIPAL TAXES TAX RATE X GRAND LIST = TAXES	BILL DATE TAX YEAR 09/20/2023 2023 CLAY HILL .8 AC & DWL .8 AC & DWL SPAN YER SCOTT HOUS: VKLEY KIM HOUS: 2 CLAY HILL HOUS: HNSON VT 05656 HOUS: SSESSED VALUE 131,100 VALUE 131,100 VALUE 1,311.00 MUNICIPAL TAXES TAX RATE x GRAND LIST = TAX RATE x GRAND LIST = TAXES TAX RATE NAME 0.1805 x1,311.00= 236.64	B02-635-2611 ELLL DATE TAX YEAR 09/20/2023 2023 09/20/2023 2023 HOUSESITE TAX INFOR SPAN # 336-104-11463 St TOTAL PARCEL ACRES HOUSESITE VALUE NOUSESITE VALUE HOUSESITE MUNICIPAL TAX HOUSESITE MUNICIPAL TAX HOUSESITE TOTAL TAX SESSED VALUE 131,100 VALUE 131,100 VALUE 131,100 EDUCATION TAXES TAX RATE x GRAND LIST = TAXES TAX RATE NAME CLAY HILL HOUSESITE TOTAL TAX FOR INCOME TAX PUP SESSED VALUE 0.1805 x1,311.00 See reverse side for education tax rate calculation information. See reverse side for education tax rate calculation information. Payments 1 08/15/2023 EDUCATION STATE PAYMEN 2

VILLAGE OF JOHNSON PO BOX 603

PAYABLE TO: MAIL TO:

PAYMENT DUE	TAX YEAR
08/15/2023	2023
OWNER NAME	
MEYER SCOTT	
PARCEL ID	
405-090-	
AMOUNT	
DUE	
AMOUNT	
PAID	

PAYABLE 4 MAIL 4 TAX			JC JC	PO BO DHNSON	X (VT	603 050	656	NSON	Γ		
				802-63	35-2	2613	1				
PARCEL	ID	BILL DATE	TAX YEAR	١							
600-177.		09/20/2023	2023								
	on: 0.3 MICHE	WER MAIN W 7 AC & DWL ELSON THOMA: AR HILL RD	s C					# 336-10 . PARCEL	4-10789 ACRES	SCL CODE	:104 0.37
		E VT 05472									
								FOR I	NCOME TA	X PURPOSES	
	ASSI	ESSED VALUE									
REAL			48,000								
TOTAL TAX	ABLE VA	LUE —	48,000								
GRAND LIS	T VALUE	S	480.00								
	м	JNICIPAL TAXES		I				E	DUCATION TA	AXES	
TAX RATE NAM	E	TAX RATE x G	RAND LIST =	TAXES	TAX	RATE	NAME	TAX	(RATE x (GRAND LIST =	TAXES
VILL TAX		0.1805	x480.00=	86.6	4		x rate ca	se side for alculation]	education information		
					1 2 3		/ /			SUMMARY + Education	
		OTAL MUNICIP		86.6	-		, ,		TOTAL 1 TATE PAYMI		86.64
		IPAL STATE F			4		/ /		NET TAX I		
	MUN	ICIPAL NET T	AX DUE THE STUB BE	T.OW AND B	Raines			1	NEI IAA I		
		<i>Dention</i>					I TOOK				

PAYMENT DUE	TAX YEAR					
08/15/2023	2023					
OWNER NAME						
MICHELSON THOMAS C						
PARCEL ID						
600-177-						
AMOUNT						
DUE						
AMOUNT						
PAID						

PAYABLE TO: MAIL TO:		VILLZ	PO BC	X 603		NSON	
TAX BI	LL	JC	0HNSON 802-63				
PARCEL ID	BILL DATE	TAX YEAR					
615-085.	09/20/2023	2023					
Location: 131 P. Description: MH					SPAN	HOUSESITE TAX INFOR # 336-104-11197 S	RMATION CL CODE:104
MILI 131	LER ABIGAIL LER ARTHUR PARK ST NSON VT 0565	56			HOUSE HOUSE	SITE VALUE SITE EDUCATION TAX SITE MUNICIPAL TAX SITE TOTAL TAX FOR INCOME TAX PUB	77,200 139.35 139.35 RPOSES
AS	SESSED VALUE						
TOTAL TAXABLE V	ALUE	77,200					
GRAND LIST VALU	ES	772.00					
TAX RATE NAME	MUNICIPAL TAXES TAX RATE x G		TAXES	TAX RATE	NAME	EDUCATION TAXES TAX RATE x GRAND	LIST = TAXES
VILL TAX	0.1805	x772.00=	139.3	ta Paymo	ax rate c	se side for education alculation information. EDUCATION STATE PAYMEN TAX SUMM Municipal + Education	ARY
	TOTAL MUNICIP CCIPAL STATE P NICIPAL NET T	AYMENT	139.35	4	/ /	TOTAL TAX TOTAL STATE PAYMENT TOTAL NET TAX DUE	139.35

PAYMENT DUE	TAX YEAR				
08/15/2023	2023				
OWNER NAME	·				
MILLER ABIGAIL					
PARCEL ID					
615-085-					
AMOUNT					
DUE					
AMOUNT					
PAID					

PAYABLE TO: MAIL TO:		VILLA JO		X 603		NSON
TAX B			802-63	5-261	1	
PARCEL ID	BILL DAT	E TAX YEAR				
109-015.	09/20/202	3 2023				
PO		FICE				#336-104-11282 SCL CODE:104 L PARCEL ACRES 0.45
						FOR INCOME TAX PURPOSES
As	SSESSED VALU	JE				
REAL		73,200				
TOTAL TAXABLE	VALUE	73,200				
GRAND LIST VAL	UES	732.00				
TAX RATE NAME	MUNICIPAL TAX TAX RATE x	ES GRAND LIST =	TAXES	TAX RATE	NAME	EDUCATION TAXES TAX RATE x GRAND LIST = TAXES
VILL TAX	0.1805	x732.00=	132.1	ta Payme	ax rate c	se side for education alculation information. EDUCATION STATE PAYMENT
			120.12	2	/ /	TAX SUMMARY Municipal + Education TOTAL TAX 132.13
MUN	TOTAL MUNIC NICIPAL STATE		132.13	4		TOTAL STATE PAYMENT
	UNICIPAL NET	TAX DUE			/ /	TOTAL NET TAX DUE
	DETAC	H THE STUB BE.	LOW AND RI	STURN WIT	TH YOUR	PAYMENT

PAYMENT DUE	TAX YEAR					
08/15/2023	2023					
OWNER NAME	-					
MINK GLENN						
PARCEL ID						
109-015-						
AMOUNT						
DUE						
AMOUNT						
PAID						

PAYABLE MAIL		L. I.	VILL.	PO E DHNSON	OX 6	03 05656	NSON	1		
				802-6	35-2	2611				
PARCEL	ID	BILL DAT	E TAX YEAR							
615-095.		09/20/202	3 2023	J						
Location:	139 PA	RK ST					HOUSES	SITE TAX INFO	RMATION	
Descripti			RE			SPAN	# 336-10	04-11869 S	CL CODE:1	04
OWNER		HELL JOHN PARK ST					SITE VA SITE ED	LUE UCATION TAX	36,1	.00
	JOHNS	SON VT 0	5656			HOUSE	SITE MU	NICIPAL TAX	65	.16
						HOUSE	SITE TO	TAL TAX	65	.16
							FOR 1	INCOME TAX PU	RPOSES	
	ASSI	ESSED VAL	JE					-		
REAL			36,100							
TOTAL TAX	ABLE VA	LUE	36,100	-						
GRAND LIS	T VALUE	S	361.00							
TAX RATE NAM		JNICIPAL TAX TAX RATE >	KES GRAND LIST =	TAXE	S TAX	RATE NAME		DUCATION TAXES X RATE x GRAND	LIST =	TAXES
VILL TAX		0.1805	x361.00=	65.	.16					
								r education information.		
					1	Payments]			
					1	08/15/2023	EDUCATI	ON STATE PAYME	NT	
					2			TAX SUMM Municipal + E		
	Т	OTAL MUNIC	IPAL TAX	65.	3 16	/ /		TOTAL TAX		65.16
		IPAL STATE			4	/ /		TATE PAYMENT		
l	MUN	ICIPAL NET	TAX DUE				TOTAL	NET TAX DUE		J
		DETA	CH THE STUB BE	CLOW AND	RETURN	WITH YOUR	PAYMENT			

PAYMENT DUE	TAX YEAR					
08/15/2023	2023					
OWNER NAME	· ·					
MITCHELL JOHN						
PARCEL ID						
615-095-						
AMOUNT						
DUE						
AMOUNT						
PAID						

MAIL TO:

VILLAGE OF JOHNSON PO BOX 603

JOHNSON VT 05656

TAX BILL

802-6	635-	2611
-------	------	------

PARCEL ID	BILL DATE	TAX YEAR
600-116.	09/20/2023	2023

Location: 218 LOWER MAIN W Description: 0.22 AC & DWL

OWNER MOBBS ROBERT L & GLORIA J HALL G & BUTT S & MOBBS,D 218 LOWER MAIN W JOHNSON VT 05656

HOUSESITE TAX INFORMATION	1	
SPAN # 336-104-10809 SCL COD	E:104	
TOTAL PARCEL ACRES	0.22	
HOUSESITE VALUE 10	02,400	
HOUSESITE EDUCATION TAX		
HOUSESITE MUNICIPAL TAX	184.83	
HOUSESITE TOTAL TAX	184.83	
FOR INCOME TAX PURPOSES		

ASSESSEI	D VALUE		
REAL	102,400		
TOTAL TAXABLE VALUE	102,400		
GRAND LIST VALUES	1,024.00		
MUNICIE	PAL TAXES	E	DUCATION TAXES
TAX RATE NAME TAX R	ATE x GRAND LIST =	TAXES TAX RATE NAME TAX	K RATE x GRAND LIST = TAXES
VILL TAX 0.	1805 x1,024.00=	184.83	

	See reverse side for education tax rate calculation information.		
		Payments	
	1	08/15/2023	EDUCATION STATE PAYMENT
	2	/ /	TAX SUMMARY Municipal + Education
TOTAL MUNICIPAL TAX 184.83	3	/ /	TOTAL TAX 184.83
MUNICIPAL STATE PAYMENT	4	1 1	TOTAL STATE PAYMENT
MUNICIPAL NET TAX DUE	-	/ /	TOTAL NET TAX DUE
DETACH THE STUB BELOW AND RE	TURM	WITH YOUR	PAYMENT

PAYMENT DUE	TAX YEAR						
08/15/2023	2023						
OWNER NAME	NAME						
MOBBS ROBERT L & GLORIA J	OBBS ROBERT L & GLORIA J						
PARCEL ID							
600-116-							
AMOUNT							
DUE							
AMOUNT							
PAID							

MAIL TO:

VILLAGE OF JOHNSON PO BOX 603

JOHNSON VT 05656

TAX BILL

802-635-2611

DAID	11111	YEAR
2023	2023	J
		2023 2023

Location: 73 KATY WIN E Description: 1993 ASTRO MH

OWNER MORRIS WILLIAM & MARGARET 73 KATY WIN E JOHNSON VT 05656

(HOUSESITE TAX INFORMATION	ſ
SPAN # 336-104-10012 SCL COD	E:104
HOUSESITE VALUE	25,600
HOUSESITE EDUCATION TAX	
HOUSESITE MUNICIPAL TAX	46.21
HOUSESITE TOTAL TAX	46.21
FOR INCOME TAX PURPOSES	

EDUCATION STATE PAYMENT

TOTAL STATE PAYMENT

TOTAL NET TAX DUE

TOTAL TAX

TAX SUMMARY

Municipal + Education

46.21

[ASSESSED VA	LUE					
REAL		25,600					
TOTAL T	AXABLE VALUE	25,600					
GRAND LI	IST VALUES	256.00					
	MUNICIPAL T	AXES			EDUCAT	ION TAXES	
TAX RATE N	AME TAX RATE	x GRAND LIST =	TAXES	TAX RATE NAME	TAX RAT	E x GRAND LIS	ST = TAXES
VILL TAX	0.1805	x256.00=	46.21				
				See reverse s	side for educa	tion	
				tax rate calcu	lation inform	nation.	

1

2

3

4

46.21

DETACH THE STUB BELOW AND RETURN WITH YOUR PAYMENT

Payments

08/15/2023

1 1

1 1

VILLAGE OF JOHNSON

TOTAL MUNICIPAL TAX

MUNICIPAL STATE PAYMENT

MUNICIPAL NET TAX DUE

PAYMENT DUE	TAX YEAR					
08/15/2023	2023					
OWNER NAME	· ·					
MORRIS WILLIAM & MARGARET	MORRIS WILLIAM & MARGARET					
PARCEL ID						
134-065-	134-065-					
AMOUNT						
DUE						
AMOUNT	NT					
PAID						

MAIL TO:

VILLAGE OF JOHNSON PO BOX 603

JOHNSON VT 05656

TAX BILL

802-635-2611

PARCEL ID	BILL DATE	TAX YEAR
500-185.	09/20/2023	2023

Location: 297 RAILROAD ST Description: 2.74 AC & DWL

OWNER MOSKOVITZ ANDREW SOLOMON TRUST MOSKOVITZ ERIN ELISSE TRUST 297 RAILROAD ST JOHNSON VT 05656

SPAN # 336-104-10800 SCL CODE: 104 TOTAL PARCEL ACRES

2.74

FOR INCOME TAX PURPOSES

	ASSESS	SED VAI	UE .								
REAL			315,200								
TOTAL I	TAXABLE VALU	E	315,200								
GRAND L	IST VALUES		3,152.00								
=	MUNT	CIPAL TA	XES					EDUCATIO	N TAXES		
TAX RATE I		-	x GRAND LIST =	TAXE	5 TA	X RATE NAME	1	TAX RATE	x GRAND LI	ST =	TAXES
VILL TAX		0.1805	x3,152.00=	568.	94	See rever tax rate c Payments 08/15/2023	alculatic				
	MUNICIP	AL STAT	CIPAL TAX E PAYMENT T TAX DUE	568.	2 3 94 4	/ / / / / /		Munici			568.94
		DETA	CH THE STUB BE	LOW AND	RETU	RN WITH YOUR	PAYMEN	т			

PAYMENT DUE	TAX YEAR
08/15/2023	2023
OWNER NAME	
MOSKOVITZ ANDREW SOLOMON TRUST	
PARCEL ID	
500-185-	
AMOUNT	
DUE	
AMOUNT	
PAID	

PAYABLE TO:	VILLAGE OF JOHNSON
MAIL TO:	PO BOX 603
	JOHNSON VT 05656
TAX BILL	802-635-2611

PARCEL ID BILL DATE | TAX YEAR 09/20/2023 2023 100-120.

Location: 214 LOWER MAIN E Description: 0.41 AC & 3 APT BLDG

OWNER MULLIGAN RANDALL P 591A CRICKET HILL ROAD HYDE PARK VT 05655

SPAN # 336-104-11379 SCL CODE: 104 TOTAL PARCEL ACRES

0.41

FOR INCOME TAX PURPOSES

	ASSESSI	ED VALUE		-							
REAL		84	,400								
-	AXABLE VALUE		,400								
GRAND LI	IST VALUES	84	4.00								
	MUNIC	IPAL TAXES						EDUCATI	ON TAXES		
TAX RATE N	AME TAX	RATE x GRAND LI	ST = TA	XES 1	TAX R	ATE NAME		TAX RATE	x GRAN	D LIST =	TAXES
VILL TAX		0.1805 x844.	00= 1	52.34		tax rate o		for educa on inform			
					Pa	ayments					
				1	1	08/15/2023	EDUCA	TION STA	ATE PAYM	ENT	
					2	/ /			TAX SUM ipal +	MARY Educati	
	-	L MUNICIPAL TAX	15	2.34	3	/ /		TOI STATE	TAL TAX		152.34
		L STATE PAYMENT		4	4	/ /	-				
l	MUNICI	PAL NET TAX DUE					TOT.	AL NET :	FAX DUE		
		DETACH THE ST			TTON			NTT			

PAYMENT DUE	TAX YEAR					
08/15/2023	2023					
OWNER NAME	•					
MULLIGAN RANDALL P	MULLIGAN RANDALL P					
PARCEL ID						
100-120-						
AMOUNT						
DUE						
AMOUNT						
PAID						

PAYABLE TO:	VILLAGE OF JOHNSON
MAIL TO:	PO BOX 603
	JOHNSON VT 05656
TAX BILL	802-635-2611

PARCEL ID	BILL DATE	TAX YEAR
100-130.	09/20/2023	2023

Location: 234 LOWER MAIN E Description: 0.21 AC & DWL

OWNER MULLIGAN RANDALL P 591A CRICKET HILL ROAD HYDE PARK VT 05655

SPAN # 336-104-10415 SCL CODE: 104 TOTAL PARCEL ACRES

0.21

FOR INCOME TAX PURPOSES

		ASSESSED \	/ALUE											
REAL			85,700											
TOTAL	TAXABI	E VALUE	85,700											
GRAND	LIST V	ALUES	857.00											
		MUNICIPAL	TAXES						EDUCA	ATION	TAXES			
TAX RATE	NAME	TAX RATE	E x GRAND LIST =	TAX	(ES	TAX R	ATE NAME		TAX RA	ATE 2	GRAND	LIST :	=	TAXES
VILL TAX		0.180	05 x857.00=	15	4.69	1	See rever tax rate c ayments 08/15/2023	alculati	on info	ormatio	on.			
		MUNICIPAL SI MUNICIPAL	NICIPAL TAX TATE PAYMENT NET TAX DUE STACH THE STUB BE	-	1.69	2 3 4	/ / / / / /	-	T STATI AL NET	icip TOTAL E PAY	MENT			154.69

PAYMENT DUE	TAX YEAR
08/15/2023	2023
OWNER NAME	•
MULLIGAN RANDALL P	
PARCEL ID	
100-130-	
AMOUNT	
DUE	
AMOUNT	
PAID	

PAYABLE MAIL MAIL		77		JOHNSO	BOX N VI	603 056	56	NSON	ſ		
				802-	635-	2611	•				
PARCEL	ID	BILL DA	TE TAX YEAD	2							
100-180.		09/20/20	23 2023	J							
Location:	278 LO	WER MAIN	E				\bigcap				
Descriptio	on: .23	AC AC &	DUPLEX				SPAN	# 336-10	4-10488	SCL COD	E:104
							TOTAL	PARCEL	ACRES		0.23
OWNER	591A	IGAN RANI CRICKET PARK VT	HILL ROAD								
								FOR I	NCOME TAX	PURPOSES	
	ASSI	ESSED VA	LUE								
REAL			134,50	0							
TOTAL TAX	ABLE VA	LUE	134,50	0							
GRAND LIS	T VALUE	S	1,345.0	0							
	M	JNICIPAL T	AXES					EI	DUCATION TAX	KES	
TAX RATE NAM	E		x GRAND LIST =			K RATE I	NAME	TAX	RATE x G	RAND LIST =	TAXES
VILL TAX		0.1805	x1,345.00=	24:	2.77 1 2	tax Paymer	rate ca	EDUCATIC	information. ON STATE Pi TAX S	AYMENT SUMMARY + Educati	on
			ICIPAL TAX	242	77 3		/ /] 🗖	TOTAL TA		242.77
			TE PAYMENT	242	. / /		/ /	TOTAL ST	ATE PAYME	лт	
			ET TAX DUE				/ /	TOTAL	NET TAX D	JE	
		DET	ACH THE STUB	BELOW AND	RETUR	RN WITH	YOUR	PAYMENT			

PAYMENT DUE	TAX YEAR
08/15/2023	2023
OWNER NAME	· ·
MULLIGAN RANDALL P	
PARCEL ID	
100-180-	
AMOUNT	
DUE	
AMOUNT	
PAID	

MAIL TO:

VILLAGE OF JOHNSON PO BOX 603

JOHNSON VT 05656

TAX BILL

802-635-2611

PARCEL ID	BILL DATE	TAX YEAR
500-065.	09/20/2023	2023

Location: 95 RAILROAD ST Description: 0.37 ACRES, 2 APT DWL/1 APT GARAGE

OWNER MULLIGAN RANDALL P 591A CRICKET HILL ROAD HYDE PARK VT 05655

SPAN # 336-104-11252 SCL CODE: 104 TOTAL PARCEL ACRES

0.37

FOR INCOME TAX PURPOSES

	ASSESSED VA	LUE								
REAL		190,000								
TOTAL TAXAE	BLE VALUE	190,000								
GRAND LIST	VALUES	1,900.00								
=	MUNICIPAL T	AXES					EDUCATIO	N TAXES		
TAX RATE NAME	TAX RATE	x GRAND LIST =	TAXE	S TAX	K RATE NAME	г	TAX RATE	x GRAND	LIST =	TAXES
VILL TAX	0.1805	x1,900.00=	342.	95	See revers tax rate ca Payments 08/15/2023	alculatic	or educati n informat TION STAT	ion.	NT	
				2	/ /	-		AX SUMM pal + E	ARY ducation	
	TOTAL MUN MUNICIPAL STA	ICIPAL TAX TE PAYMENT	342.	95 3 4		TOTAL	TOTA STATE PA	L TAX YMENT		342.95
l	MUNICIPAL N	ET TAX DUE			, ,	TOTA	L NET TA	X DUE		
	DI GUI	ACH THE STILL BET		DISTOT	IN WITHIL YOUD	DAVMEN				

PAYMENT DUE	TAX YEAR
08/15/2023	2023
OWNER NAME	
MULLIGAN RANDALL P	
PARCEL ID	
500-065-	
AMOUNT	
DUE	
AMOUNT	
PAID	

VILLAGE OF JOHNSON PO BOX 603 PAYABLE TO: MAIL TO: JOHNSON VT 05656

TAX BILL

802-635-2611

PARCEL ID	BILL DATE	TAX	YEAR
500-125.	09/20/2023	2023	

Location: 157 RAILROAD ST Description: 0.22 AC & DWL/2 APTS

OWNER MULLIGAN RANDALL P 591A CRICKET HILL ROAD HYDE PARK VT 05655

SPAN # 336-104-10740 SCL CODE: 104 TOTAL PARCEL ACRES

0.22

FOR INCOME TAX PURPOSES

	ASSESSED VA	LUE						
REAL		179,200						
TOTAL T	AXABLE VALUE	179,200						
GRAND LI	IST VALUES	1,792.00						
	MUNICIPAL T	AXES				EDUCATION 1	TAXES	
TAX RATE N	AME TAX RATE	x GRAND LIST =	TAX	ES TAX	K RATE NAME	TAX RATE x	GRAND LIST =	TAXES
VILL TAX	0.1805	x1,792.00=	323	.46	tax rate ca Payments 08/15/2023	se side for education alculation information EDUCATION STATE	PAYMENT	
				2			SUMMARY 1 + Educatio	n
	TOTAL MUN MUNICIPAL STA	ICIPAL TAX TE PAYMENT	323	. 46 4		TOTAL TOTAL STATE PAYM		323.46
	MUNICIPAL N	ET TAX DUE			, ,	TOTAL NET TAX	DUE	
		ACH THE STILL BE		Distance				

PAYMENT DUE	TAX YEAR
08/15/2023	2023
OWNER NAME	•
MULLIGAN RANDALL P	
PARCEL ID	
500-125-	
AMOUNT	
DUE	
AMOUNT	
PAID	

PAYABLE TO: MAIL TO: TAX B		JO JO	PO B	OF C 0X 603 VT 05		NSON	
			802-6	35-261	1		
PARCEL ID	BILL DATE	TAX YEAR					
520-005.	09/20/2023	2023					
Location: 21 R Description: 0		PT				# 336-104-10653 PARCEL ACRES	SCL CODE:104 0.66
591	LIGAN RANDA A CRICKET H DE PARK VT	ILL ROAD				FOR INCOME TAX	PURPOSES
AS	SESSED VALU	ε					
REAL		144,100					
TOTAL TAXABLE		144,100					
GRAND LIST VAL		1,441.00					
TAX RATE NAME	MUNICIPAL TAXE TAX RATE x	S GRAND LIST =	TAXE	S TAX RATE	NAME	EDUCATION TAX TAX RATE x GF	
VILL TAX	0.1805	x1,441.00=	260.	s ta Payme	ux rate ca	Municipal	SUMMARY + Education
	TOTAL MUNICI		260.			TOTAL TA TOTAL STATE PAYMEN	
	UNICIPAL STATE			4	/ /	TOTAL STATE PAYMEN TOTAL NET TAX DU	
M		TAX DUE	OW AND	RETURN WIT	H YOUR		·⊔

PAYMENT DUE	TAX YEAR									
08/15/2023	2023									
OWNER NAME	WNER NAME									
MULLIGAN RANDALL P	MULLIGAN RANDALL P									
PARCEL ID										
520-005-										
AMOUNT	AMOUNT									
DUE										
AMOUNT										
PAID										

PAYABLE T(MAIL T(0:		JC VILL	AGE PO E DHNSON	SOX	603		NSON	
TAX	BILL			802-6	35-	2611	L		
PARCEL II	D BILL	DATE	TAX YEAR	1					
600-066.	09/20	/2023	2023						
Location: 6 Description OWNER		MILY,						# 336-104-10737 SC PARCEL ACRES	L CODE:104 0.19
0,11211	PO BOX 411								
	JOHNSON VI	r 056!	56						
								FOR INCOME TAX PURE	POSES
	ASSESSED	VALUE							
REAL			133,500						
TOTAL TAXAI	BLE VALUE		133,500						
GRAND LIST	VALUES		1,335.00						
	MUNICIPA							EDUCATION TAXES	
TAX RATE NAME VILL TAX		TE XG . 805	RAND LIST = x1,335.00=	TAXE 240.		RATE	NAME	TAX RATE x GRAND L:	IST = TAXES
								se side for education alculation information.	
					1	Payme 08/1	nts 15/2023	EDUCATION STATE PAYMENT	
					2		/ /	TAX SUMMAI Municipal + Edu	
	TOTAL I MUNICIPAL S	MUNICIP STATE P		240.	97 4			TOTAL TAX TOTAL STATE PAYMENT	240.97
l	MUNICIPAL	L NET T	AX DUE				, ,	TOTAL NET TAX DUE	
		DETACH	THE STUB BE	LOW AND	RETUR	N WITI	H YOUR	PAYMENT	

PAYMENT DUE	TAX YEAR									
08/15/2023	08/15/2023 2023									
OWNER NAME	WNER NAME									
MURRAY RENTAL LLC	MURRAY RENTAL LLC									
PARCEL ID										
600-066-										
AMOUNT	T									
DUE										
AMOUNT										
PAID										

MAIL TO:

VILLAGE OF JOHNSON PO BOX 603

JOHNSON VT 05656

TAX BILL

002-035-20II	-635-2611
--------------	-----------

PARCEL ID	BILL DATE	TAX Y	EAR
200-075.	09/20/2023	2023	

Location: 125 VT RTE 100C Description: 0.77 AC & DWL

OWNER MYERS MICAELA MARIE REVOCABLE TRUST MYERS MICAELA MARIE - TRUSTEE 125 VT RTE 100 C JOHNSON VT 05656

HOUSESITE TAX INFORMATION	
SPAN # 336-104-11161 SCL CODE: 104	
TOTAL PARCEL ACRES 0.77	
HOUSESITE VALUE 229,800	
HOUSESITE EDUCATION TAX	
HOUSESITE MUNICIPAL TAX 414.79	
HOUSESITE TOTAL TAX 414.79	
FOR INCOME TAX PURPOSES	

	ASSESSED VAL	JUE								
REAL		229,800								
TOTAL TAXAB		229,800								
GRAND LIST V		2,298.00								
TAX RATE NAME	MUNICIPAL TA TAX RATE	AXES x GRAND LIST =	TA	XES	TAX RATE NAME		DUCATIO K RATE	N TAXES x GRAND	LIST =	TAXES
VILL TAX	0.1805	x2,298.00=	41	L4.79	See revers tax rate ca Payments 1 08/15/2023	alculation	informat	tion. TE PAYMEN	-	
	TOTAL MUNI	CIPAL TAX	41	4.79	2 / /	_	funici TOTA	AL TAX	ARY ducation	414.79
	MUNICIPAL STAT	E PAYMENT			4 / /	TOTAL ST	TATE P	AYMENT		
	MUNICIPAL NE	T TAX DUE				TOTAL	NET TZ	AX DUE		

DETACH THE STUB BELOW AND RETURN WITH YOUR PAYMENT

	PAYMENT DUE	TAX YEAR							
08	/15/2023	2023							
OWNER NAM	NER NAME								
MYERS MI	MYERS MICAELA MARIE REVOCABLE TRUST								
PARCEL II	D								
200-075-	200-075-								
AMOUNT	TUNT								
DUE									
AMOUNT									
PAID									

PAYABLE TO MAIL TO TAX):		JC VILL	PO BO DHNSON	OX 6 VT	03 05656	INSON	1		
				802-6	35-2	2611				
PARCEL II	D	BILL DATE	TAX YEAR)						
600-212.	(09/20/2023	2023							
Location: 2 Description			I			SPAN	1 # 336-1	04-11874	SCL CODE:	104
OWNER	РО ВО	TRACY L X 672 ON VT 056	56							
							FOR	INCOME TA	X PURPOSES	
	ASSE	SSED VALUE								
REAL	BI.E VA		8,200							
GRAND LIST		-	82.00							
		NICIPAL TAXES						L DUCATION T2	YES	$ \longrightarrow$
TAX RATE NAME		TAX RATE \mathbf{x} G		TAXES	TAX	RATE NAME			RAND LIST =	TAXES
VILL TAX		0.1805	x82.00=	14.8				information. ON STATE F TAX		
		MAL MARTAT		14.8	3	/ /		TOTAL T		14.80
		OTAL MUNICIE IPAL STATE E		14.8	4	/ /	TOTAL S	TATE PAYME	NT	
		ICIPAL NET 1			1	/ /	TOTAL	NET TAX D	UE	
		DETACH	THE STUB BE	LOW AND F	RETURN	WITH YOU	R PAYMENT			

PAYMENT DUE	TAX YEAR									
08/15/2023	8/15/2023 2023									
OWNER NAME	R NAME									
MYERS TRACY L	IYERS TRACY L									
PARCEL ID										
600-212-										
AMOUNT	DUNT									
DUE										
AMOUNT										
PAID										

PAYABLE TO: MAIL TO: TAX BI	LL		PO BO HNSON	OX (VT	603 0565		NSON	ſ		
			802-6	35-2	2611					
PARCEL ID	BILL DATE	TAX YEAR								
500-027.	09/20/2023	2023								
Location: RAILRC Description: 2.0							# 336-10 PARCEL	4-10872 ACRES	SCL CODI	E:104 2.01
PO B	AU ALEX A & OX 189 SON VT 056									
					L		FOR I	NCOME TAX	PURPOSES	
ASS	ESSED VALUE									
TOTAL TAXABLE VA	LUE —	25,000 25,000								
GRAND LIST VALUE	S	250.00								
M	UNICIPAL TAXES		I				EI	DUCATION TA	XES	$ \longrightarrow $
TAX RATE NAME	TAX RATE x G	RAND LIST =	TAXES	TAX	RATE NA	ME	TAX	RATE x G	RAND LIST =	TAXES
VILL TAX	0.1805	x250.00=	45.:		tax r Payment: 08/15/	ate ca	EDUCATIC	information. ON STATE PA TAX S	SUMMARY	
MUNIC	OTAL MUNICIP CIPAL STATE F IICIPAL NET T DETTACH	AYMENT	45.1 Low and P	4		/ / / / YOUR	TOTAL SI TOTAL	TOTAL TA TOTAL TA TE PAYMEN	NT	45.13

PAYMENT DUE	TAX YEAR									
08/15/2023	2023									
OWNER NAME	VNER NAME									
NADEAU ALEX A & LISA M	NADEAU ALEX A & LISA M									
PARCEL ID										
500-027-										
AMOUNT	AMOUNT									
DUE										
AMOUNT										
PAID										

511

MAIL TO:

VILLAGE OF JOHNSON PO BOX 603

JOHNSON VT 05656

802-635-2611

TAX BILL


PARCEL ID	BILL DATE	TAX	YEAR
L-015.	09/20/2023	2023	J

Location: 167 BARROWS DR Description: 3.7 AC & DWL

OWNER NADEAU ALEX A & LISA M PO BOX 189 JOHNSON VT 05656

HOUSESITE TAX INFORMATION	
SPAN # 336-104-10053 SCL CODE:104	
TOTAL PARCEL ACRES 3.70	
HOUSESITE VALUE 294,800	
HOUSESITE EDUCATION TAX	
HOUSESITE MUNICIPAL TAX 532.11	
HOUSESITE TOTAL TAX 532.11	
FOR INCOME TAX PURPOSES	

\square		ASSESSED \	ALUE								
REAL			299,1	00							
TOTAL	TAXAE	BLE VALUE	299,1	00							
GRAND	LIST	VALUES	2,991.	00							
=		MUNICIPAL	TAXES				E	DUCATIO	N TAXES		
TAX RATE	E NAME	TAX RATE	E x GRAND LIST	= TA2	KES TAX	RATE NAME	TAX	K RATE	x GRAND	LIST =	TAXES
VILL TAX		0.180	5 x2,991.00	= 53	9.88						
						-					
							verse side for e calculation				
						can rac	e ourouración				
						Payments					



PAYMENT DUE	TAX YEAR
08/15/2023	2023
OWNER NAME	
NADEAU ALEX A & LISA M	
PARCEL ID	
511-015-	
AMOUNT	
DUE	
AMOUNT	
PAID	

MAIL TO:

VILLAGE OF JOHNSON PO BOX 603

JOHNSON VT 05656

TAX BILL

802-635-2611

PARCEL ID	BILL DATE	TAX YEAR
207-098.	09/20/2023	2023

Location: 98 NIELSEN LN Description: 3.6 AC & MH (VIL AC .27)

OWNER NIELSEN MARK A & LAURIE ANN B 98 NIELSEN LN JOHNSON VT 05656

TOTAL MUNICIPAL TAX

MUNICIPAL STATE PAYMENT

HOUSESITE TAX	INFORMATION
SPAN # 336-104-10841	SCL CODE:104
TOTAL PARCEL ACRES	3.60
HOUSESITE EDUCATION	TAX
HOUSESITE MUNICIPAL	TAX
HOUSESITE TOTAL TAX	
FOR INCOME T	'AX PURPOSES

TOTAL STATE PAYMENT

TOTAL NET TAX DUE

\bigcap		ASSESSED V	/ALUE							
REAL			4,0	50						
TOTAL	TAXAE	BLE VALUE	4,0	50						
GRAND	LIST	VALUES	40.	50						
		MUNICIPAL	TAXES						EDUCATION TAXES	
TAX RAT	E NAME	TAX RATE	E x GRAND LIST	= TA	XES	TAX	RATE NAME		TAX RATE x GRAND LIST =	TAXES
VILL TAX		0.180	5 x40.50		7.31					
									ide for education lation information.	
							tax rate	Calcul	Tation information.	
							Payments			
						1	08/15/202		JCATION STATE PAYMENT	
						2	/ .	/	TAX SUMMARY	
									Municipal + Education	
					7 21	3	/ .	/	TOTAL TAX	7.31

 MUNICIPAL NET TAX DUE
 TOTAL

 DETACH THE STUB BELOW AND RETURN WITH YOUR PAYMENT

7.31

PAYMENT DUE	TAX YEAR							
08/15/2023	2023							
OWNER NAME	WNER NAME							
NIELSEN MARK A & LAURIE ANN B								
PARCEL ID								
207-098-	207-098-							
AMOUNT								
DUE								
AMOUNT								
PAID								

MAIL TO:

VILLAGE OF JOHNSON PO BOX 603

JOHNSON VT 05656

802-635-2611

TAX BILL

PARCEL ID	BILL DATE	TAX	YEAR
515-104.	09/20/2023	2023	

Location: 160 &162 CLARK AVE Description: 1.3 AC & 2 DWLS

OWNER NUSE JANE F 162 CLARK AVE JOHNSON VT 05656

HOUSESITE TAX INFORMATION	N
SPAN # 336-104-10421 SCL COL	DE:104
TOTAL PARCEL ACRES	1.30
HOUSESITE VALUE 1	22,000
HOUSESITE EDUCATION TAX	
HOUSESITE MUNICIPAL TAX	220.21
HOUSESITE TOTAL TAX	220.21
FOR INCOME TAX PURPOSES	

	ASSESSED VAL	UE								
REAL		224,000								
TOTAL TAXABL	E VALUE	224,000								
GRAND LIST V	ALUES	2,240.00								
TAX RATE NAME	MUNICIPAL TAX TAX RATE	XES x GRAND LIST =		XES	TAX RATE NAME		DUCATIO K RATE	N TAXES x GRAND		TAXES
VILL TAX	0.1805	x2,240.00=		04.32	See revers tax rate ca Payments 1 08/15/2023	e side for lculation	educati informat ON STA:	ion tion. TE PAYME	ENT	
2	TOTAL MUNIC MUNICIPAL STATI MUNICIPAL NET	E PAYMENT	40	4.32		TOTAL SI	Munici TOTA FATE PA	AL TAX	MARY Education	404.32

DETACH THE STUB BELOW AND RETURN WITH YOUR PAYMENT

PAYMENT DUE	TAX YEAR	
08/15/2023	2023	
OWNER NAME		
NUSE JANE F		
PARCEL ID		
515-104-		
AMOUNT		
DUE		
AMOUNT		
PAID		

PAYABLE TO: MAIL TO:		VILL2	AGE PO BO DHNSON)X 6	03	NSON	
TAX B	ILL		802-63	85-2	611		
PARCEL ID	BILL DATE	TAX YEAR					
515-040.	09/20/2023	2023					
Location: 78 C	LARK AVE					HOUSESITE TAX INFORM	MATION
Description: 0	.28 AC & DWL				SPAN	# 336-104-11142 SC	L CODE:104
					TOTAL	L PARCEL ACRES	0.28
OWNER NUS	SE KYLE E					SITE VALUE	187,200
	INKE MICHAEL					SITE EDUCATION TAX	
-	CLARK AVE					SITE MUNICIPAL TAX	337.90
101	INSON VT 056	50			HOUSE	ESITE TOTAL TAX FOR INCOME TAX PURI	337.90
	SSESSED VALU					FOR INCOME TAX PORT	20252
REAL	SSESSED VALU	187,200				1	
TOTAL TAXABLE	VALUE _	187,200					
GRAND LIST VAL	UES	1,872.00					
	MUNICIPAL TAXE	S	1			EDUCATION TAXES	
TAX RATE NAME	TAX RATE x		TAXES	_	ATE NAME	TAX RATE x GRAND L	IST = TAXES
VILL TAX	0.1805	x1,872.00=	337.9	0		se side for education alculation information.	
				Р а 1	ayments 08/15/2023	EDUCATION STATE PAYMENT	ſ
				2	/ /	TAX SUMMA Municipal + Ed	ucation
	TOTAL MUNICI		337.9	-	, ,	TOTAL TAX	337.90
	NICIPAL STATE			4	/ /	TOTAL STATE PAYMENT TOTAL NET TAX DUE	

PAYMENT DUE	TAX YEAR						
08/15/2023	2023						
OWNER NAME							
NUSE KYLE E							
PARCEL ID							
515-040-							
AMOUNT							
DUE							
AMOUNT							
PAID							

PAYABLE TO: MAIL TO:	. .	VILLA JO	AGE (PO BO HNSON	X 603	6	NSON			
TAX BI	ىلىد.		802-63	5-261	.1				
PARCEL ID	BILL DAT								
207-078.	09/20/202								
PO	7 AC & DW- JAMES C BOX 4261	(VIL AC 1) 05406				# 336-104-		SCL COD	DE:104 1.70
						FOR INC	OME TAX	PURPOSES	$ \longrightarrow $
AS	SESSED VALU	JE							
TOTAL TAXABLE V	-	107,350							
GRAND LIST VALU		1,073.50				FDUG		ЪC	
TAX RATE NAME	MUNICIPAL TAX TAX RATE x	ES GRAND LIST =	TAXES	TAX RATE	NAME		ATION TAX ATE x GR	AND LIST =	TAXES
VILL TAX	0.1805	x1,073.50=	193.77	t Paym 1 08 2 3	ax rate ca		STATE PA	UMMARY + Educati	on 193.77
347757	TOTAL MUNIC		193.77			TOTAL STAT			
	ICIPAL STATE JNICIPAL NET			4	/ /	TOTAL NE			
	DETAC	H THE STUB BEI			TH YOUR)

PAYMENT DUE	TAX YEAR						
08/15/2023	2023						
OWNER NAME							
NYE JAMES C							
PARCEL ID							
207-078-							
AMOUNT							
DUE							
AMOUNT							
PAID							

MAIL TO:

VILLAGE OF JOHNSON PO BOX 603

JOHNSON VT 05656

TAX BILL

802-635-2611

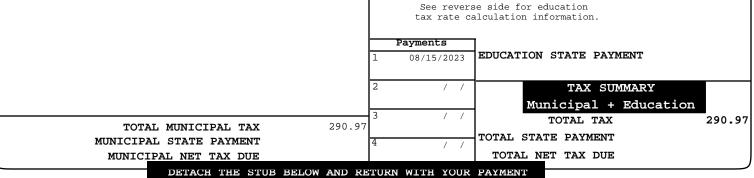
PARCEL ID	BILL DATE	TAX	YEAR
520-024.	09/20/2023	2023	

Location: 178 RIVER RD W Description: 0.3 AC & DWL

OWNER O'HEAR ELLIS R & TERRI L 178 RIVER RD W JOHNSON VT 05656

HOUSESITE TAX INFORMATION	N
SPAN # 336-104-10850 SCL COD	E:104
TOTAL PARCEL ACRES	0.30
HOUSESITE VALUE 1	61,200
HOUSESITE EDUCATION TAX	
HOUSESITE MUNICIPAL TAX	290.97
HOUSESITE TOTAL TAX	290.97
FOR INCOME TAX PURPOSES	

\bigcap		ASSESSED VA	ALUE							
REAL			161,200							
TOTAL	TAXA	BLE VALUE	161,200							
GRAND	LIST	VALUES	1,612.00							
		MUNICIPAL	TAXES			Е	DUCATIC	N TAXES		
TAX RATE	E NAME	TAX RATE	x GRAND LIST =	TAXES	TAX RATE NAM	E TA	X RATE	x GRAND	LIST =	TAXES
VILL TAX		0.1805	x1,612.00=	290.9	7					
						everse side for				
1					See re	everse side ioi	euucat.	1011		



PAYMENT DUE	TAX YEAR								
08/15/2023	2023								
OWNER NAME	OWNER NAME								
O'HEAR ELLIS R & TERRI L	O'HEAR ELLIS R & TERRI L								
PARCEL ID									
520-024-									
AMOUNT									
DUE									
AMOUNT									
PAID									

PAYABLE TO: MAIL TO:		VILLZ JC		OX 6	03	NSON
TAX B			802-6	35-2	611	
PARCEL ID	BILL DATE	TAX YEAR				
604-135.	09/20/2023	2023				
Location: 555 Description: 1		.22 AC VILL	AGE			HOUSESITE TAX INFORMATION # 336-104-10853 SCL CODE:104 PARCEL ACRES 10.00
55	OST JAY H KA: 5 GOULD HILL HNSON VT 050				HOUSE	ESITE EDUCATION TAX ESITE MUNICIPAL TAX ESITE TOTAL TAX FOR INCOME TAX PURPOSES
A	SSESSED VALU	E				
REAL TOTAL TAXABLE GRAND LIST VAN	-	223,740 223,740 2,237.40				
GRAND HIST VAL	MUNICIPAL TAXE	-				EDUCATION TAXES
TAX RATE NAME		GRAND LIST = x2,237.40=	TAXE 403.		ATE NAME	TAX RATE x GRAND LIST = TAXES
						se side for education alculation information.
				P	ayments 08/15/2023	EDUCATION STATE PAYMENT
	TOTAL MUNICI	PAL TAX	403.	2 3 85	/ /	TAX SUMMARYMunicipal + EducationTOTAL TAX403.85
	NICIPAL STATE MUNICIPAL NET		LOW AND	4	/ /	TOTAL STATE PAYMENT TOTAL NET TAX DUE

PAYMENT DUE	TAX YEAR
08/15/2023	2023
OWNER NAME	
OROST JAY H KATIE L	
PARCEL ID	
604-135-	
AMOUNT	
DUE	
AMOUNT	
PAID	

OWNER OSGOOD ERIC T OSGOOD GENDA 51 CLAY HILL JOHNSON VT 05656 1.3 ASSESSED VALUE FOR INCOME TAX PURPOSES REAL 231,200 GRAND LIST VALUES 2,312.00 NUNICIPAL TAXES TAX RATE X GRAND LIST = TAX RATE NAME TAX RATE X GRAND LIST = TAX RATE X GRAND LIST = TAX RATE X GRAND LIST = VILL TAX 0.1805 X2,312.00 417.32 See reverse side for education tax rate calculation information. Faymentes 1 08/15/2023 EDUCATION STATE PAYMENT 2 / 3 /	PAYABLE TO MAIL TO TAX	0:	L	VILL JC	AGE PO BO DHNSON 802-63	X (VT	603 056	556	NSON	
Location: 51 CLAY HILL Description: 1.37AC & DWL OWNER OSGOOD ERIC T OSGOOD GLENDA 51 CLAY HILL JOHNSON VT 05656 ASSESSED VALUE REAL 231,200 GRAND LIST VALUE TOTAL TAXABLE VALUE 231,200 GRAND LIST VALUE TAX RATE NAME TAX RATE X GRAND LIST = TAX SUMMARY MUNICIPAL TAX TOTAL TAX GRANT X GRANT	PARCEL I	D	BILL DATE	TAX YEAR						
Description: 1.37AC & DWL Description: 1.37AC & DWL SPAN # 356-104-11164 SCL CODE: 10 TOTAL PARCEL ACRES 1.3 HOUSESITE VALUE 231,200 ASSESSED VALUE REAL 231,200 CRAND LIST VALUES 2,312.00 TOTAL TAXABLE VALUE 231,200 CRAND LIST VALUES 2,312.00 MUNICIPAL TAXES TAX RATE NAME TAX RATE X GRAND LIST = TAXES TAX RATE NAME TAX RATE X GRAND LIST = TAX SUMMARY MUNICIPAL TAX 4 See reverse side for education tax rate calculation information. See reverse side for education tax rate calculation information.	405-035.	(09/20/2023	2023						
Description: 1.37AC & DWL SPAN # 336-104-11164 SCL CODE: 10 TOTAL PARCEL ACRES 1.3 HOUSESITE VALUE 231,20 HOUSESITE VALUE 231,20 ASSESSED VALUE REAL 231,200 CRAND LIST VALUES 2,312.00 CRAND LIST VALUES 2,312.00 MUNICIPAL TAXES TAX RATE NAME TAX RATE X GRAND LIST = TAXES TAX RATE NAME TAX RATE X GRAND LIST = TAX SUMMARY MUNICIPAL TAX 4 See reverse side for education tax rate calculation information. See reverse side for education tax rate calculation information.	Location: 5	51 CLAY	/ HILL		·				HOUSESITE TAX INFORMATION	
OWNER OSGOOD ERIC T TOTAL PARCEL ACRES 1.3 OGGOOD GLENDA 51 CLAY HILL JULY HILL JULY HILL JULY HILL HOUSESITE EDUCATION TAX JOHNSON VT 05656 ASSESSED VALUE FOR INCOME TAX PURPOSES TOTAL TAXABLE VALUE 231,200 TOTAL TAXABLE VALUE 231,200 TOTAL TAXABLE VALUE 231,200 MUNICIPAL TAXES TAX RATE NAME TAX RATE X GRAND LIST = TAX RATE NAME TAX RATE X GRAND LIST = TAX RATE NAME TAX RATE X GRAND LIST = TAX RATE NAME TAX RATE X GRAND LIST = TAX RATE NAME TAX RATE X GRAND LIST = TAX RATE NAME TAX RATE X GRAND LIST = TAX RATE NAME TAX RATE X GRAND LIST = TAX RATE X GRAND LIST = <td c<="" td=""><td></td><td></td><td></td><td></td><td></td><td></td><td></td><td>SPAN</td><td></td></td>	<td></td> <td></td> <td></td> <td></td> <td></td> <td></td> <td></td> <td>SPAN</td> <td></td>								SPAN	
OSGOOD GLENDA 51 CLAY HILL JOHNSON VT 05656 ASSESSED VALUE REAL 231,200 GRAND LIST VALUES 2,312.00 MUNICIPAL TAXES TAX RATE NAME TAX RATE X GRAND LIST = TAXES TAX RATE NAME TAX RATE X GRAND LIST = YALK RATE CALCULATION TAXES TAX RATE NAME TAX RATE X GRAND LIST = TAXES TAX RATE NAME TAX RATE X GRAND LIST = YALK RATE CALCULATION TAXES YALK 0.1805 X2,312.00 417.32 See reverse side for education tax rate calculation information. Payments 1 08/15/2023 2 / / TAX SUMMARY MUNICIPAL TAX 4										
JOHNSON VT 05656 HOUSESITE TOTAL TAX 417. FOR INCOME TAX PURPOSES ASSESSED VALUE REAL 231,200 TOTAL TAXABLE VALUE 231,200 GRAND LIST VALUES 2,312.00 MUNICIPAL TAXES TAX RATE NAME TAX RATE x GRAND LIST = TAXES TAX RATE NAME TAX RATE x GRAND LIST = VILL TAX 0.1805 x2,312.00= 417.32 VILL TAX 0.1805 x2,312.00= 417.32 See reverse side for education tax rate calculation information. Payments 1 08/15/2023 EDUCATION STATE PAYMENT 2 / / TAX SUMMARY MUNICIPAL TAXE 4	OWNER		-							
FOR INCOME TAX PURPOSES FOR INCOME TAX PURPOSES ASSESSED VALUE REAL 231,200 TOTAL TAXABLE VALUE 231,200 MUNICIPAL TAXES TAX RATE NAME TAX RATE X GRAND LIST = TAX RATE NAME TAX RATE X GRAND LIST = TAX RATE NAME TAX RATE X GRAND LIST = VILL TAX 0.1805 x2,312.00= 417.32 See reverse side for education tax rate calculation information. Payments 1 08/15/2023 EDUCATION STATE PAYMENT 2 / / TAX SUMMARY Municipal + Education 3 / /		51 CL	AY HILL					HOUSE	ESITE MUNICIPAL TAX 417.32	
ASSESSED VALUE REAL 231,200 TOTAL TAXABLE VALUE 231,200 GRAND LIST VALUES 2,312.00 MUNICIPAL TAXES EDUCATION TAXES TAX RATE NAME TAX RATE x GRAND LIST = TAX RATE NAME TAX RATE x GRAND LIST = VILL TAX 0.1805 x2,312.00= 417.32 See reverse side for education tax rate calculation information. Payments 1 08/15/2023 EDUCATION STATE PAYMENT 2 / 3 /		JOHNS	ON VT 056	56				HOUSE		
REAL 231,200 TOTAL TAXABLE VALUE 231,200 GRAND LIST VALUES 2,312.00 MUNICIPAL TAXES EDUCATION TAXES TAX RATE NAME TAX RATE x GRAND LIST = TAX RATE NAME TAX RATE x GRAND LIST = VILL TAX 0.1805 x2,312.00= 417.32 See reverse side for education tax rate calculation information. Payments 1 08/15/2023 EDUCATION STATE PAYMENT 2 / 3 / 3 /									FOR INCOME TAX PURPOSES	
TOTAL TAXABLE VALUE 231,200 GRAND LIST VALUES 2,312.00 MUNICIPAL TAXES EDUCATION TAXES TAX RATE NAME TAX RATE x GRAND LIST = TAXES TAX RATE NAME TAX RATE x GRAND LIST = VILL TAX 0.1805 x2,312.00= 417.32 See reverse side for education tax rate calculation information. Fayments EDUCATION STATE PAYMENT 2 / /// TAX SUMMARY Municipal + Education 3 /// TOTAL TAX		ASSE	SSED VALUE	2						
GRAND LIST VALUES 2,312.00 MUNICIPAL TAXES EDUCATION TAXES TAX RATE X GRAND LIST = TAXES TAX RATE X GRAND LIST = VILL TAX 0.1805 x2,312.00= 417.32 See reverse side for education tax rate calculation information. Payments 1 08/15/2023 EDUCATION STATE PAYMENT 2 / / TAX SUMMARY Municipal + Education 3 / Yunicipal + Education			_							
MUNICIPAL TAXES EDUCATION TAXES TAX RATE NAME TAX RATE x GRAND LIST = TAXES TAX RATE NAME TAX RATE x GRAND LIST = VILL TAX 0.1805 x2,312.00= 417.32 See reverse side for education tax rate calculation information. See reverse side for education tax rate calculation information. Payments 1 08/15/2023 EDUCATION STATE PAYMENT 2 / / TAX SUMMARY Municipal + Education 3 / Your tax	TOTAL TAXA	BLE VAI	LUE	231,200						
TAX RATE NAME TAX RATE x GRAND LIST = TAXES TAX RATE NAME TAX RATE x GRAND LIST = VILL TAX 0.1805 x2,312.00= 417.32 See reverse side for education tax rate calculation information. See reverse side for education information. Payments 1 08/15/2023 EDUCATION STATE PAYMENT 2 / / TAX SUMMARY Municipal + Education 3 / TOTAL TAX 4	GRAND LIST	VALUES	3	2,312.00						
VILL TAX 0.1805 x2,312.00= 417.32 See reverse side for education tax rate calculation information. Payments 1 08/15/2023 EDUCATION STATE PAYMENT 2 / / TAX SUMMARY Municipal + Education 3 / / TOTAL TAX 4	TAX RATE NAME				TAXES	TAX	RATE I	NAME		
tax rate calculation information. Payments 1 08/15/2023 2 / 2 / 3 / 3 /						—				
I 08/15/2023 EDUCATION STATE PAYMENT 2 / / / TAX SUMMARY 3 / / TOTAL TAX										
3 / // Municipal + Education									EDUCATION STATE PAYMENT	
						2		/ /		
								/ /		
TOTAL STATE PAYMENT					417.32					
MUNICIPAL STATE PAYMENT 4 / / TOTAL NET TAX DUE						4		/ /	TOTAL NET TAX DUE	

PAYMENT DUE	TAX YEAR
08/15/2023	2023
OWNER NAME	
OSGOOD ERIC T	
PARCEL ID	
405-035-	
AMOUNT	
DUE	
AMOUNT	
PAID	

MAIL TO:

VILLAGE OF JOHNSON PO BOX 603

JOHNSON VT 05656

TAX BILL

		802-635-2611
BILL DATE TAX	YEAR	

PARCEL	ID	BILL 1	DATE	TAX	YEAR
600-002.		09/20/	2023	2023	
Location:	2 LOWE	R MAIN	W		

Description: 0.35 AC & OFFICE BLDG

OWNER PARKER ETTA MAY TRUST PARKER ETTA MAY - TRUSTEE PO BOX 149 JOHNSON VT 05656

HOUSESITE TAX INFORMATION	
SPAN # 336-104-10883 SCL CODE	:104
TOTAL PARCEL ACRES	0.35
HOUSESITE VALUE 94	,800
HOUSESITE EDUCATION TAX	
HOUSESITE MUNICIPAL TAX 1	71.11
HOUSESITE TOTAL TAX 1	71.11
FOR INCOME TAX PURPOSES	

TOTAL TAX

475.44

\bigcap	ASSESSED VA	LUE				
REAL		263,400				
	TAXABLE VALUE	263,400				
GRAND	LIST VALUES	2,634.00				
TAX RATE	MUNICIPAL T NAME TAX RATE	AXES x GRAND LIST =	TAX	7 FC TAY	RATE NAME	EDUCATION TAXES TAX RATE x GRAND LIST = TAXES
VILL TAX	0.1805	x2,634.00=		5.44	See revers tax rate ca Payments	se side for education alculation information.
				1 2	08/15/2023	EDUCATION STATE PAYMENT TAX SUMMARY Municipal + Education

3

475.44

 MUNICIPAL STATE PAYMENT
 TOTAL STATE PAYMENT

 MUNICIPAL NET TAX DUE
 TOTAL NET TAX DUE

 DETACH THE STUB BELOW AND RETURN WITH YOUR PAYMENT

VILLAGE OF JOHNSON

TOTAL MUNICIPAL TAX

PAYMENT DUE	TAX YEAR
08/15/2023	2023
OWNER NAME	•
PARKER ETTA MAY TRUST	
PARCEL ID	
600-002-	
AMOUNT	
DUE	
AMOUNT	
PAID	

MAIL TO:

VILLAGE OF JOHNSON PO BOX 603

JOHNSON VT 05656

802-635-2611

TAX BILL

PARCEL ID	BILL DATE	TAX YEAR
400-028.	09/20/2023	2023

Location: 88 PEARL ST Description: 0.5 AC & DWL

OWNER PEARLMAN GEORGE & ANDREA PO BOX 486 JOHNSON VT 05656

HOUSESITE TAX INFORMATION	N
SPAN # 336-104-11465 SCL COL	DE:104
TOTAL PARCEL ACRES	0.50
HOUSESITE VALUE 2	61,200
HOUSESITE EDUCATION TAX	
HOUSESITE MUNICIPAL TAX	471.47
HOUSESITE TOTAL TAX	471.47
FOR INCOME TAX PURPOSES	

TAX SUMMARY

Municipal + Education

TOTAL TAX

TOTAL STATE PAYMENT

TOTAL NET TAX DUE

. 471.47

(·	ASSESSED VAI	LUE					
REAL		261,200					
TOTAL TAXABLE	E VALUE	261,200					
GRAND LIST VA	LUES	2,612.00					
\geq	MUNICIPAL TA	XES	•		EDUCAT	ION TAXES	
TAX RATE NAME		AXES x GRAND LIST =	TAXE	S TAX RATE NAME	EDUCAT TAX RATE		TAXES
TAX RATE NAME			TAXE 471				TAXES
	TAX RATE	x GRAND LIST =					TAXES
	TAX RATE	x GRAND LIST =		.47 See revers	TAX RATE	x GRAND LIST =	TAXES
	TAX RATE	x GRAND LIST =		.47 See revers	TAX RATE	x GRAND LIST =	TAXES
	TAX RATE	x GRAND LIST =		.47 See revers	TAX RATE	tion	TAXES

2

3

4

471.47

DETACH THE STUB BELOW AND RETURN WITH YOUR PAYMENT

1 1

VILLAGE OF JOHNSON

TOTAL MUNICIPAL TAX

MUNICIPAL STATE PAYMENT

MUNICIPAL NET TAX DUE

PAYMENT DUE	TAX YEAR					
08/15/2023	2023					
OWNER NAME						
PEARLMAN GEORGE & ANDREA						
PARCEL ID						
400-028-						
AMOUNT						
DUE						
AMOUNT						
PAID						

PAYABLE TO: MAIL TO: TAX BII		PO JOHNS	COFJO BOX 603 ON VT 0565			
PARCEL ID	BILL DATE T	AX YEAR				
500-195.	09/20/2023 20	23				
Location: 369 RA Description: 0.8 OWNER PEATM		MICHAEL		PAN # 336-104 DTAL PARCEL A		SCL CODE:104 0.80
PO BC	STER INVESTM X 427 ON VT 05656	ENTS INC		FOR IN	COME TAX	PURPOSES
ASSE	SSED VALUE					
REAL		144,800				
TOTAL TAXABLE VA	LUE	144,800				
GRAND LIST VALUE	s 1	L,448.00				
	NICIPAL TAXES TAX RATE 🗙 GRAN	ID LIST = I	AXES TAX RATE NAM	-	CATION TAXI RATE x GRA	ES AND LIST = TAXES

See reverse side for education tax rate calculation information.

EDUCATION STATE PAYMENT

TOTAL STATE PAYMENT

TOTAL NET TAX DUE

TOTAL TAX

TAX SUMMARY

Municipal + Education

261.36

Payments

08/15/2023

1 1

1 1

1

2

3

4

261.36

DETACH THE STUB BELOW AND RETURN WITH YOUR PAYMENT

TOTAL MUNICIPAL TAX

MUNICIPAL STATE PAYMENT

MUNICIPAL NET TAX DUE

PAYMENT DUE	TAX YEAR				
08/15/2023	2023				
OWNER NAME					
PEATMAN NORMAN & MICHAEL					
PARCEL ID					
500-195-					
AMOUNT					
DUE					
AMOUNT					
PAID					

PAYABLE 1 MAIL 1	"O:		JC JC		OX 603	}	NSON		
TAX	BILL			802-63	85-261	.1			
PARCEL :	ID BILL	DATE	TAX YEAR						
131-130.	09/20)/2023	2023						
	234 KATY WI on: 1966 CAP		H			SPAN	# 336-104-11	255 SCL	CODE:104
OWNER	PERCY SHAN 234 KATY N JOHNSON V	WIN RD	56				EOD INCOM		100
	ASSESSED	VALUE				\square	FOR INCOM	E TAX PURPOS	NE 5
REAL			9,900						
TOTAL TAX			9,900						
GRAND LIST			99.00						
TAX RATE NAME	MUNICIPA TAX RA		RAND LIST =	TAXES	TAX RATE	NAME		ION TAXES X GRAND LIST	= TAXES
VILL TAX		805	x99.00=	17.8	t Payn		se side for educa alculation inform EDUCATION ST.	tion ation.	
	MUNICIPAL MUNICIPA	L NET TA	AYMENT	17.8 LOW AND R	4	/ / / / TH YOUR	Munic TOT TOTAL STATE	ipal + Educa TAL TAX PAYMENT	ation 17.87

PAYMENT DUE	TAX YEAR				
08/15/2023	2023				
OWNER NAME					
PERCY SHAWN					
PARCEL ID					
131-130-					
AMOUNT					
DUE					
AMOUNT	AMOUNT				
PAID					

MAIL TO:

VILLAGE OF JOHNSON PO BOX 603

JOHNSON VT 05656

TAX BILL

802-635-2611

PARCEL ID	BILL DATE	TAX YEAR
200-050.	09/20/2023	2023

Location: 98 VT RTE 100C Description: AC & DWL

OWNER PERKINS DAVID R 1345 MONTLIEU DRIVE RURAL HALL NC 27045-9735

HOUSESITE TAX INFORMATION		1
SPAN # 336-104-10921 SCL CODE:	:104	
TOTAL PARCEL ACRES	0.28	
HOUSESITE VALUE 147	,500	
HOUSESITE EDUCATION TAX		
HOUSESITE MUNICIPAL TAX 2	66.24	
HOUSESITE TOTAL TAX 2	66.24	
FOR INCOME TAX PURPOSES		

	ASSESSED VA	LOF						
REAL		147,500						
TOTAL	TAXABLE VALUE	147,500						
GRAND	LIST VALUES	1,475.00						
	MUNICIPAL I	AXES				EDUCAT	ON TAXES	
TAX RATI	E NAME TAX RATE	x GRAND LIST =	TAX	ES TAX	RATE NAME	TAX RATE	x GRAND LIST =	TAXES
TAX RATI		x GRAND LIST = x1,475.00=		ES TAX 6.24	RATE NAME	TAX RATE	x GRAND LIST =	TAXES
					RATE NAME	TAX RATE	x GRAND LIST =	TAXES
								TAXES
					See revers	TAX RATE	tion	TAXES
					See revers	se side for educa	tion	TAXES
					See revers tax rate ca	se side for educa	tion ation.	TAXES

			í.
	2 / /	TAX SUMMARY	ĺ
	-	Municipal + Education	ĺ
TOTAL MUNICIPAL TAX 266.24	3 / /	TOTAL TAX 266.24	l
MUNICIPAL STATE PAYMENT	4 / /	TOTAL STATE PAYMENT	ĺ
MUNICIPAL NET TAX DUE	, ,	TOTAL NET TAX DUE	

DETACH THE STUB BELOW AND RETURN WITH YOUR PAYMENT

PAYMENT DUE	TAX YEAR					
08/15/2023	2023					
OWNER NAME						
PERKINS DAVID R	PERKINS DAVID R					
PARCEL ID						
200-050-						
AMOUNT						
DUE						
AMOUNT	AMOUNT					
PAID						

VILLAGE OF JOHNSON PAYABLE TO: PO BOX 603 MAIL TO: JOHNSON VT 05656 TAX BILL 802-635-2611 BILL DATE | TAX YEAR PARCEL ID 09/20/2023 2023 405-015. Location: 21 CLAY HILL HOUSESITE TAX INFORMATION Description: 1.6 AC & DWL SPAN # 336-104-11458 SCL CODE: 104 1.60 TOTAL PARCEL ACRES PERKINS WILLIAM B HOUSESITE VALUE 177,900 OWNER HOUSESITE EDUCATION TAX 21 CLAY HILL RD JOHNSON VT 05656 HOUSESITE MUNICIPAL TAX 321.11 HOUSESITE TOTAL TAX 321.11 FOR INCOME TAX PURPOSES ASSESSED VALUE 222,300 REAL 222,300 TOTAL TAXABLE VALUE GRAND LIST VALUES 2,223.00

(MUNICIPAL TAXES	EDUCATION TAXES						
TAX RATE NA	ME TAX RATE x GRAND LIST	= TAXES	TAX	RATE NAME	TAX RATE	x GRANI	D LIST =	TAXES
VILL TAX	0.1805 x2,223.00=	401.25						
					se side for educa alculation inform			
				Payments]			
			1	08/15/2023	EDUCATION ST	ATE PAYM	EN.I.	
			2	/ /		TAX SUM		
					Munic	ipal +	Educatio	n
	TOTAL MUNICIPAL TAX	401.25	3	/ /	TO	'AL TAX		401.25
	MUNICIPAL STATE PAYMENT		4		TOTAL STATE	PAYMENT		
	MUNICIPAL NET TAX DUE			/ /	TOTAL NET	TAX DUE		
	DETACH THE STUB	BELOW AND RE	TUR	N WITH YOUR	PAYMENT			

PAYM	IENT DUE	TAX YEAR						
08/15/20	023	2023						
OWNER NAME	OWNER NAME							
PERKINS WILLI	PERKINS WILLIAM B							
PARCEL ID								
405-015-	405-015-							
AMOUNT								
DUE	DUE							
AMOUNT								
PAID								

MAIL TO:

VILLAGE OF JOHNSON PO BOX 603

JOHNSON VT 05656

TAX BILL

	802-635-2611			
PARCEL ID	BILL DATE	TAX	YEAR)
200-150.	09/20/2023	2023		

Location: 580 VT RTE 100C Description: 0.36 AC & DWL

OWNER PERRY JASON R 580 VT RTE 100C JOHNSON VT 05656

HOUSESITE TAX INFORMATION	N
SPAN # 336-104-10738 SCL COD	E:104
TOTAL PARCEL ACRES	0.36
HOUSESITE VALUE 1	25,600
HOUSESITE EDUCATION TAX	
HOUSESITE MUNICIPAL TAX	226.71
HOUSESITE TOTAL TAX	226.71
FOR INCOME TAX PURPOSES	

\bigcap	ASSESSED VA	LUE						
REAL		125,600						
TOTAL	TAXABLE VALUE	125,600						
GRAND	LIST VALUES	1,256.00						
	MUNICIPAL I	AXES			EDU	CATION TAXES		\equiv
TAX RATE		TAXES x GRAND LIST =	TAXI	ES TAX RATE NAME	EDU TAX I		IST = TAX	XES
TAX RATE		x GRAND LIST =	TAXI 226	.71 See rever		RATE x GRAND L1	IST = TAX	XES

2 / / TAX SUMMARY 2 / / / Municipal + Education TOTAL MUNICIPAL TAX 226.71 3 / / TOTAL TAX 226.71 MUNICIPAL STATE PAYMENT 4 / / TOTAL STATE PAYMENT 226.71 MUNICIPAL NET TAX DUE 1 / / TOTAL NET TAX DUE 226.71

DETACH THE STUB BELOW AND RETURN WITH YOUR PAYMENT

PAYMENT DUE	TAX YEAR						
08/15/2023	2023						
OWNER NAME							
PERRY JASON R							
PARCEL ID							
200-150-							
AMOUNT							
DUE	DUE						
AMOUNT							
PAID							

PAYABLE T MAIL T TAX		.	UILL.	AGE PO BO OHNSON 802-6	OX 6 VT	603 056		NSON			
PARCEL	ID	BILL DATE	TAX YEAR)							
405-075.		09/20/2023	2023]							
Location: Descriptio								# 336-104		SCL COD	E:104 2.74
OWNER	PERSI 357 C	CO LAUREL CO CHRISTO LAY HILL CON VT 056		ĸ				έορ τη		PURPOSES	
	ASSE	SSED VALU	<u></u>					FOR IN	COME TAX	FURFUSES	\longrightarrow
REAL			227,000								
TOTAL TAX	ABLE VA	LUE –	227,000	-							
GRAND LIST	C VALUE:	S	2,270.00								
TAX RATE NAME	-	NICIPAL TAXE TAX RATE x	S GRAND LIST =	TAXES	TAX	RATE N	AME		JCATION TAX RATE x GF	ES AND LIST =	TAXES
VILL TAX		0.1805	x2,270.00=	409.		tax Paymen	rate ca		nformation. N STATE PA TAX S	UMMARY	
	MUNIC	OTAL MUNICI IPAL STATE ICIPAL NET	PAYMENT	409.7 ELOW AND B	4	N WITH	/ / / / YOUR	TOTAL STA TOTAL N	INICIPAL TOTAL TA ATE PAYMEN IET TAX DU	T	5n 409.74

PAYMENT DUE	TAX YEAR						
08/15/2023	2023						
OWNER NAME	·						
PERSICO LAUREL E & PATRICK	PERSICO LAUREL E & PATRICK						
PARCEL ID							
405-075-							
AMOUNT							
DUE							
AMOUNT	AMOUNT						
PAID							

MAIL TO:

VILLAGE OF JOHNSON PO BOX 603

JOHNSON VT 05656

TAX BILL

802-635-2611

PARCEL ID	BILL DATE	TAX YEAR
405-155.	09/20/2023	2023

Location: 525 CLAY HILL Description: 10.83 AC & DWL

OWNER PHELPS KENNETH & DIANE TRUSTEE OF K & D PHELPS REV TRUST 175 A H 19 LOT 89 PALM HARBOR FL 34683

MUNICIPAL NET TAX DUE

HOUSESITE TAX INFORMATION	
SPAN # 336-104-11452 SCL CODE: 104	
TOTAL PARCEL ACRES 10.83	
HOUSESITE VALUE 156,800	
HOUSESITE EDUCATION TAX	
HOUSESITE MUNICIPAL TAX 283.02	
HOUSESITE TOTAL TAX 283.02	
FOR INCOME TAX PURPOSES	

	ASSESSED VA	LUE							
REAL		172,500							
	TAXABLE VALUE	172,500							
GRAND	LIST VALUES	1,725.00	<u> </u>						
TAX RATE	MUNICIPAL T E NAME TAX RATE	TAXES x GRAND LIST =	ТАХ		AX RATE NAME		EDUCATION TAXES	S ND LIST =	TAXES
VILL TAX	0.1805	x1,725.00=	31:	1.36			or education n information.		
				1	08/15/2023		ION STATE PAY TAX SU Municipal +	MMARY	
	TOTAL MUN MUNICIPAL STA	IICIPAL TAX ATE PAYMENT	311	3 36 4		-	TOTAL TAX STATE PAYMENT		311.36

DETACH THE STUB BELOW AND RETURN WITH YOUR PAYMENT

TOTAL NET TAX DUE

PAYMENT :	DUE	TAX YEAR					
08/15/2023	08/15/2023 2023						
OWNER NAME							
PHELPS KENNETH & I	PHELPS KENNETH & DIANE TRUSTEE						
PARCEL ID							
405-155-							
AMOUNT							
DUE	DUE						
AMOUNT	1						
PAID							

PAYABLE MAIL		4,14	JC	PO E DHNSON	BOX 6 I VT	03 05656	NSON		
				802-6	35-2	611			
PARCEL	ID	BILL DATE	TAX YEAR)					
600-055.		09/20/2023	2023						
-	on: 0.3	1 AC/17 API		E REC'D	W/1.1		# 336-104-1067 . PARCEL ACRES	0 SCL CO	DE:104 0.31
OWNER		HILL PROPE PINE HILL	_						
		DRT VT 058							
							FOR INCOME	TAX PURPOSES	
	ASSI	ESSED VALUE					1		
REAL			1,697,300						
TOTAL TAX	ABLE VA	LUE	1,697,300						
GRAND LIS	T VALUE	S	16,973.00						
	M	JNICIPAL TAXES	3				EDUCATION	TAXES	
TAX RATE NAM	E	TAX RATE x G		TAXE		RATE NAME	TAX RATE	x GRAND LIST =	TAXES
VILL TAX		0.1805	x16,973.00=	3,063.				lon.	01
		OTAL MUNICI	DAT. TAX	3,063.	<u>3</u>	/ /		L TAX	3,063.63
		IPAL STATE		5,005.	4	/ /	TOTAL STATE PAT	YMENT	
	MUN	ICIPAL NET 1	AX DUE			/ /	TOTAL NET TAX	X DUE	
		DETACH	THE STUB BE	LOW AND	RETURN	WITH YOUR	PAYMENT		

PAYMENT DUE	TAX YEAR							
08/15/2023	2023							
OWNER NAME								
PINE HILL PROPERTIES LLC								
PARCEL ID								
600-055-								
AMOUNT	AMOUNT							
DUE								
AMOUNT								
PAID								

PAYABLE TO: MAIL TO: TAX B	LI.I.	VILLZ JC	AGE PO E PHNSON 802-6	SOX VT	603 056		NSON	
PARCEL ID	BILL DATE	TAX YEAR						
131-065.	09/20/2023	2023						
Location: 167 : Description: 2		DW			s	SPAN	HOUSESITE TAX INFORM # 336-104-11718 SC	MATION L CODE:104
OWNER PLANTE JUDITH HAYWARD ISAAC A PO BOX 1177 STOWE VT 05672					F	HOUSE	SITE VALUE SITE EDUCATION TAX SITE MUNICIPAL TAX SITE TOTAL TAX FOR INCOME TAX PUR:	47,600 85.92 85.92 POSES
A	SSESSED VALUE	:						
REAL TOTAL TAXABLE	VALUE –	47,600 47,600						
GRAND LIST VAL	UES	476.00						
TAX RATE NAME	MUNICIPAL TAXES TAX RATE x C 0.1805		TAXE 85		K RATE NA	AME	EDUCATION TAXES TAX RATE x GRAND L	IST = TAXES
				1		rate ca	se side for education alculation information. EDUCATION STATE PAYMENT TAX SUMMA	RY
	TOTAL MUNICI NICIPAL STATE : UNICIPAL NET : DETACH	PAYMENT	85. LOW AND	4	N WITH	/ / / / YOUR	Municipal + Ed TOTAL TAX TOTAL STATE PAYMENT TOTAL NET TAX DUE PAYMENT	ucation 85.92

PAYMENT DUE	TAX YEAR						
08/15/2023	2023						
OWNER NAME							
PLANTE JUDITH							
PARCEL ID							
131-065-							
AMOUNT							
DUE							
AMOUNT	r						
PAID							

MAIL TO:

VILLAGE OF JOHNSON PO BOX 603

JOHNSON VT 05656

TAX BILL

802-635-2611

PARCEL	ID	BILL	DATE	TAX	YEAR
500-075.		09/20,	/2023	2023	
Location:	111 RA	ILROAD) ST		

Description: 0.2 AC & DWL

OWNER PLUMLEY DEVON F PO BOX 593 JOHNSON VT 05656

HOUSESITE TAX INFORMATION	
SPAN # 336-104-11199 SCL CODE:104	
TOTAL PARCEL ACRES 0.20	
HOUSESITE VALUE 99,800	
HOUSESITE EDUCATION TAX	
HOUSESITE MUNICIPAL TAX 180.14	
HOUSESITE TOTAL TAX 180.14	
FOR INCOME TAX PURPOSES	

See reverse side for education tax rate calculation information.

EDUCATION STATE PAYMENT

TOTAL STATE PAYMENT

TOTAL NET TAX DUE

TAX SUMMARY

Municipal + Education

180.14

TOTAL TAX

ASSESSED VAL	LUE			
REAL	99,800			
TOTAL TAXABLE VALUE	99,800			
GRAND LIST VALUES	998.00			
MUNICIPAL T	AXES		EDUCATION TAXES	
TAX RATE NAME TAX RATE	x GRAND LIST =	TAXES TAX RATE NAME	TAX RATE x GRAND LIST =	TAXES
VILL TAX 0.1805	x998.00=	180.14		

1

2

3

4

Payments

08/15/2023

1 1

1 1



180.14

VILLAGE OF JOHNSON

TOTAL MUNICIPAL TAX

MUNICIPAL STATE PAYMENT

MUNICIPAL NET TAX DUE

PAYMENT DUE	TAX YEAR							
08/15/2023	2023							
OWNER NAME								
PLUMLEY DEVON F								
PARCEL ID								
500-075-								
AMOUNT								
DUE								
AMOUNT	DUNT							
PAID								

PAYABLE TO:	VILLAGE OF JOHNSON					
MAIL TO:	PO BOX 603					

JOHNSON VT 05656

TAX BILL

802-635-2611

PARCEL ID	BILL DATE	TAX	YEAR
600-095.	09/20/2023	2023	

Location: 115,117,131,133 LOWER MAIN W Description: 2.58 AC & SHOPPING CENTER

OWNER POMERLEAU FAMILY LLC PO BOX 6 BURLINGTON VT 05401 SPAN # 336-104-10940 SCL CODE: 104 TOTAL PARCEL ACRES

2.58

FOR INCOME TAX PURPOSES

		ASSESSE	D VA	LUE													
REAL				1,22	2,300												
TOTAL	TAXAI	3LE VALUE			2,300												
GRAND	LIST	VALUES		12,2	23.00												
		MUNICI	PAL T	AXES								EDUC	ATIO	N TAXES			
TAX RATE	NAME	TAX	RATE	x GRAND I	LIST =	TA	XES	TAX	RATE	NAME		TAX RA	ATE	x GRANI) LIST =		TAXES
VILL TAX			.1805	x12,22	3.00-	2,20	06.25				se side f alculatio						
									Payme	nts]						
								1	08/1	5/2023	EDUCAT	LION	STAT	E PAYM	ENT		
								2		/ /		Mun		AX SUM pal +		ion	
								3		/ /				L TAX			206.25
TOTAL MUNICIPAL TAX 2,206.25							TOTAL		-			-,					
					4		/ /	-									
		MUNICIE	AL NE	T TAX DU	E						TOTZ	L NE	т та	X DUE			
			DET	ACH THE S	STUB BE	LOW ANI	D RE	TUR	N WIT	H YOUR	PAYMEN	IL.					

PAYMENT DUE	TAX YEAR							
08/15/2023	2023							
OWNER NAME								
POMERLEAU FAMILY LLC								
PARCEL ID								
600-095-								
AMOUNT								
DUE	3							
AMOUNT	UNT							
PAID								

MAIL TO:

VILLAGE OF JOHNSON

JOHNSON VT 05656

802-635-2611

TAX BILL

PARCEL ID	BILL DATE	TAX YEAR
100-030.	09/20/2023	2023

Location: 36 LOWER MAIN E Description: 0.11 AC OFFICE/2 APT BLDG

OWNER POMROY WALTER J PO BOX 280 JOHNSON VT 05656

HOUSESITE TAX INFORMATION	
SPAN # 336-104-10747 SCL CODE: 104	
TOTAL PARCEL ACRES 0.11	
HOUSESITE VALUE 104,700	
HOUSESITE EDUCATION TAX	
HOUSESITE MUNICIPAL TAX 188.98	
HOUSESITE TOTAL TAX 188.98	
FOR INCOME TAX PURPOSES	

314.61

	ASSESSED VA	ALUE				
REAL		174,300				
TOTAL TA	XABLE VALUE	174,300				
GRAND LI	ST VALUES	1,743.00				
	MUNICIPAL	TAXES			EDUCATION TAXES	
TAX RATE NA	ME TAX RATE	x GRAND LIST =	TAXES	TAX RATE NAME	TAX RATE x GRAND	LIST = TAXES
VILL TAX	0.1805	x1,743.00=	314.6		e side for education	
					lculation information.	
				1 08/15/2023	EDUCATION STATE PAYMEN	
				2 / /	TAX SUMM	ARY

	2		/ /	TAX SUMMARY
	_			Municipal + Education
TOTAL MUNICIPAL TAX 31	14.61		/ /	TOTAL TAX
MUNICIPAL STATE PAYMENT	4		/ /	TOTAL STATE PAYMENT
MUNICIPAL NET TAX DUE			, ,	TOTAL NET TAX DUE
DETACH THE STUB BELOW AN	D RET	URN WITH	YOUR	PAYMENT

PAYMENT DUE	TAX YEAR							
08/15/2023	2023 2023							
OWNER NAME								
POMROY WALTER J								
PARCEL ID								
100-030-								
AMOUNT								
DUE								
AMOUNT								
PAID								

PAYABLE TO: MAIL TO:			PO E	OF J 30X 603 1 VT 050	OHNSON	1	
TAX BI	H.L.	8	802-6	35-261	L		
PARCEL ID	BILL DATE	TAX YEAR					
500-170.	09/20/2023	2023					
Location: 274 F	RAILROAD ST				HOUSES	SITE TAX INFO	RMATION
Description: 0.	.67 AC & DWL				SPAN # 336-10	04-10054 \$	SCL CODE:104
					TOTAL PARCEL	ACRES	0.67
OWNER PUT	VAIN JR BERT	' A			HOUSESITE VA	LUE	158,400
PUT	VAIN LYDIA B	EACH			HOUSESITE ED	UCATION TAX	
	RAILROAD ST				HOUSESITE MU		285.91
JOH	NSON VT 056	56			HOUSESITE TO	TAL TAX INCOME TAX PU	285.91 RPOSES
AS	SESSED VALUE						
REAL		158,400					
TOTAL TAXABLE	VALUE	158,400					
GRAND LIST VALU	JES	1,584.00					
TAX RATE NAME	MUNICIPAL TAXES	S GRAND LIST =	TAXE	S TAX RATE		DUCATION TAXES X RATE x GRAND	LIST = TAXES
VILL TAX	0.1805	x1,584.00=	285		NAME TA	A RAIL & GRAND	TAXES
	0.1005	, 501.00-	205				

See reverse side for education tax rate calculation information.

EDUCATION STATE PAYMENT

TOTAL STATE PAYMENT

TOTAL NET TAX DUE

TOTAL TAX

TAX SUMMARY

Municipal + Education

285.91

Payments

08/15/2023

1 1

1 1

1

2

3

4

DETACH THE STUB BELOW AND RETURN WITH YOUR PAYMENT

285.91

VILLAGE OF JOHNSON

TOTAL MUNICIPAL TAX

MUNICIPAL STATE PAYMENT

MUNICIPAL NET TAX DUE

PAYMENT DUE	TAX YEAR
08/15/2023	2023
OWNER NAME	•
PUTVAIN JR BERT A	
PARCEL ID	
500-170-	
AMOUNT	
DUE	
AMOUNT	
PAID	

MAIL TO:

VILLAGE OF JOHNSON PO BOX 603

JOHNSON VT 05656

TAX BILL

802-635-2611

PARCEL	ID	B	ILI	DA	TE	TAX	YE	AR
500-180.		09	/20	0/20	23	2023		
Taratiant	201 2		<u> </u>	200			Ð	

Location: 294, 288 & 286 RAILROAD ST Description: 1 AC & APT BLDGS

OWNER PVD PROPERTIES LLC 11494 DOMINGO RD WOODLAND HILLS CA 91364

SPAN # 336-104-10113 SCL CODE: 104 TOTAL PARCEL ACRES

1.00

FOR INCOME TAX PURPOSES

ASSE	SSED VALUE									
REAL		545,500								
TOTAL TAXABLE VAL	UE	545,500								
GRAND LIST VALUES		5,455.00								
MIN	ICIPAL TAXES	1					EDUCATT	ON TAXES		=
		RAND LIST =	TAXES	TAX H	RATE NAME		AX RATE		LIST =	TAXES
VILL TAX	0.1805	x5,455.00=	984.63		See rever tax rate c Payments	se side fo alculation				
				1	08/15/2023	EDUCAT		TE PAYME		
								ipal + E		n
MUNICI	TAL MUNICIE	PAYMENT	984.63	3 4	/ /	TOTAL	STATE P			984.63
MUNI	CIPAL NET I	AX DUE THE STUB BELO	OW AND RI	TURN	WITH YOUR	-		AX DUE		

PAYMENT DUE	TAX YEAR							
08/15/2023	2023							
OWNER NAME								
PVD PROPERTIES LLC	PVD PROPERTIES LLC							
PARCEL ID								
500-180-								
AMOUNT								
DUE								
AMOUNT								
PAID	D							

PAYABLE TO: MAIL TO:		VILLA JO	AGE PO BO PHNSON	DX 6	503		NSON	I			
TAX B	┶╸┵┛┸┛		802-63	85-2	2611						
PARCEL ID	BILL DATE										
600-013.	09/20/2023	2023									
PO								94-11680 ACRES		CODE: 2 0	104 .12
							FOR I	NCOME T	AX PURPO	SES	
A	SSESSED VALU	2									
REAL		181,900									
TOTAL TAXABLE		181,900									
GRAND LIST VAL	MUNICIPAL TAXE							DUCATION :			$ \longrightarrow $
TAX RATE NAME	TAX RATE X		TAXES	TAX	RATE NA	ME			GRAND LIS	т =	TAXES
VILL TAX	0.1805	x1,819.00=	328.3		tax r Payment 08/15/	rate ca	EDUCATIO	information DN STATE TAX	PAYMENT SUMMARY 1 + Educ		328.33
	TOTAL MUNICI		328.33				TOTAL ST	TOTAL TATE PAYN			320.33
	NICIPAL STATE MUNICIPAL NET			4		/ /		NET TAX			
		THE STUB BE	LOW AND R	ETURN	WITH	YOUR)

PAYMENT DUE	TAX YEAR
08/15/2023	2023
OWNER NAME	1
QIAOHONG GAO	
PARCEL ID	
600-013-	
AMOUNT	
DUE	
AMOUNT	
PAID	

PAYABLE T MAIL TO TAX	0:		VILL.	AGE PO BO DHNSON	ХC	603		NSON
IAA	ЪΤТ	┛┹┛		802-6	35-	261	1	
PARCEL I	D	BILL DAT	E TAX YEAR)				
515-095.	(09/20/202	3 2023)				
Location: 1 Description	n: 0.81	AC & 1 2						# 336-104-10963 SCL CODE:104 L PARCEL ACRES 0.81
OWNER		AN MARTIN LARK AVEN						
		ON VT 05						
								FOR INCOME TAX PURPOSES
	ASSE	SSED VALU	JE					
REAL			164,600					
TOTAL TAXA	BLE VA	LUE	164,600	-				
GRAND LIST	VALUES	5	1,646.00					
	-	NICIPAL TAX						EDUCATION TAXES
TAX RATE NAME			GRAND LIST =	TAXES	_	RATE	NAME	TAX RATE x GRAND LIST = TAXES
VILL TAX		0.1805	x1,646.00=	297.1	.0			rse side for education calculation information.
						Payme	nts	
					1	08/2	15/2023	EDUCATION STATE PAYMENT
					2		/ /	TAX SUMMARY Municipal + Education
	т	OTAL MUNIC	IPAL TAX	297.1	3 0		/ /	TOTAL TAX 297.10
		IPAL STATE			4		/ /	TOTAL STATE PAYMENT
l	MUN	CIPAL NET						TOTAL NET TAX DUE
		DETAC	H THE STUB BI	LOW AND R	ETUR	N WIT	H YOUR	R PAYMENT

PAYMENT DUE	TAX YEAR
08/15/2023	2023
OWNER NAME	-
QUINLAN MARTIN C.	
PARCEL ID	
515-095-	
AMOUNT	
DUE	
AMOUNT	
PAID	

PAYABLE TO MAIL TO	0:	JO JO		X 603		NSON
TAX	BILL		802-63	5-2611	L	
PARCEL I	D BILL DAT	TE TAX YEAR				
100-085.	09/20/202	23 2023				
Descriptior			A 100-095	.21AC		# 336-104-11068 SCL CODE:104 D PARCEL ACRES 2.41
OWNER	R L VALLEE 280 SOUTH MAI	N CT				
	ST ALBANS VT					
						FOR INCOME TAX PURPOSES
	ASSESSED VAL	UE				
REAL		1,458,600				
TOTAL TAXA	BLE VALUE	1,458,600				
GRAND LIST	VALUES	14,586.00				
TAX RATE NAME	MUNICIPAL TA	XES x GRAND LIST =	TAXES	TAX RATE	NAME	EDUCATION TAXES TAX RATE x GRAND LIST = TAXES
VILL TAX	0.1805	x14,586.00=	2,632.77	1		
						se side for education alculation information.
				Paymer		
				1 08/1	5/2023	EDUCATION STATE PAYMENT
				2	/ /	TAX SUMMARY Municipal + Education
	TOTAL MUNI	CIPAL TAX	2,632.77	3	/ /	TOTAL TAX 2,632.77
	MUNICIPAL STAT	E PAYMENT		4	/ /	TOTAL STATE PAYMENT
l	MUNICIPAL NET					TOTAL NET TAX DUE
	DETA	CH THE STUB BE	LOW AND RE	TURN WITH	H YOUR	PAYMENT

PAYMENT DUE	TAX YEAR
08/15/2023	2023
OWNER NAME	
R L VALLEE	
PARCEL ID	
100-085-	
AMOUNT	
DUE	
AMOUNT	
PAID	

PAYABLE TO MAIL TO TAX):	L	VILL.	AGE PO BC DHNSON 802-63	X (VT	503 056	556	NSON
				002-03	55-4	201.	L	
PARCEL II 625-035.		BILL DATE						
Location: 3 Description							SPAN	# 336-104-11575 SCL CODE: 104
OWNER	39 EA	OUX JOHN : ST HIGHLAN ON VT 05	ND DR					
								FOR INCOME TAX PURPOSES
	ASSE	SSED VALU	E					
REAL			20,700					
TOTAL TAXAE	BLE VAI	LUE	20,700	-				
GRAND LIST	VALUES	3	207.00					
		NICIPAL TAXE						EDUCATION TAXES
TAX RATE NAME		0.1805	<u>GRAND LIST =</u> x207.00=	TAXES 37.3	—		e reve	TAX RATE x GRAND LIST = TAXES rse side for education calculation information.
					1	Payme 08/1	nts 15/2023	EDUCATION STATE PAYMENT
	TOTAL MUNICIE MUNICIPAL STATE E			37.36	2 3 5 4		/ /	Municipal + Education
	MUNI	ICIPAL NET	TAX DUE H THE STUB BE	ELOW AND R	ETURN	I WIT	н уолг	TOTAL NET TAX DUE R PAYMENT

PAYMENT DUE	TAX YEAR
08/15/2023	2023
OWNER NAME	-
RABIDOUX JOHN E	
PARCEL ID	
625-035-	
AMOUNT	
DUE	
AMOUNT	
PAID	

MAIL TO:

VILLAGE OF JOHNSON PO BOX 603

JOHNSON VT 05656

TAX BILL

80	02-	63	5-	26	511	•
----	-----	----	----	----	-----	---

PARCEL ID	BILL DATE	TAX YEAR
405-125.	09/20/2023	2023
l		I)

Location: 441 CLAY HILL Description: 0.49 AC & DWL

OWNER RATHBURN DOUGLAS N & THERESA G 441 CLAY HILL JOHNSON VT 05656

MUNICIPAL NET TAX DUE

HOUSESITE TAX INFORMATION	N
SPAN # 336-104-11461 SCL COL	DE:104
TOTAL PARCEL ACRES	0.49
HOUSESITE VALUE 1	02,900
HOUSESITE EDUCATION TAX	
HOUSESITE MUNICIPAL TAX	185.73
HOUSESITE TOTAL TAX	185.73
FOR INCOME TAX PURPOSES	

TOTAL NET TAX DUE

\square	ASSESSED VA	LUE							
REAL		102,900							
	TAXABLE VALUE	102,900							
GRAND	LIST VALUES	1,029.00							
	MUNICIPAL 1	AXES				1	DUCATIO	N TAXES	
TAX RATE	NAME TAX RATE	x GRAND LIST =	TAXES	5 TAX	RATE NAME	TA	X RATE	x GRAND LIST =	TAXES
VILL TAX	0.1805	x1,029.00=	185.	73	See revers tax rate ca				
				1	Payments 08/15/2023	EDUCATI	ON STAT	TE PAYMENT	
				2	/ /			AX SUMMARY pal + Education	1
		ICIPAL TAX	185.7		/ /	TOTAL S	-	L TAX	185.73
1	MUNICIPAL STA	TE PAIMENT		4	/ /				

DETACH THE STUB BELOW AND RETURN WITH YOUR PAYMENT

PAYMENT DUE	TAX YEAR						
08/15/2023	2023						
OWNER NAME							
RATHBURN DOUGLAS N & THERESA G	RATHBURN DOUGLAS N & THERESA G						
PARCEL ID							
405-125-							
AMOUNT							
DUE							
AMOUNT							
PAID							

PAYABLE TO MAIL TO):	VILLAGE OF JOHNSON PO BOX 603 JOHNSON VT 05656								
TAX	BILL		802-63	35-3	261:	1				
PARCEL II	D BILL D	ATE TAX YEAR)							
615-049.	09/20/2	023 2023								
Location: 7	5 PARK ST					\bigcap				
Description	: MH					SPAN	# 336-10	4-119	66 SCL CO	DE:104
OWNER	RAYMOND JOD: 75 PARK ST									
	JOHNSON VT	05656								
							FOR I	NCOME	TAX PURPOSES	5
(ASSESSED V	ALUE								
REAL		16,600								
TOTAL TAXA	BLE VALUE	16,600								
GRAND LIST	VALUES	166.00								
	MUNICIPAL		•						N TAXES	
TAX RATE NAME		x GRAND LIST =	TAXES	_	RATE	NAME	TAΣ	K RATE	x GRAND LIST =	TAXES
VILL TAX	0.1805	5 x166.00=	29.9		ta: Payme	x rate ca		informat DN STAI T [unici]	ion. E PAYMENT AX SUMMARY pal + Educat.	
	TOTAL MU	NICIPAL TAX	29.9			/ /		-	L TAX	29.96
	MUNICIPAL ST	ATE PAYMENT		4		/ /	TOTAL SI			
l	MUNICIPAL N							NET TA	X DUE	j
	DE	TACH THE STUB BE	LOW AND R	ETUR	TIW N	H YOUR	PAYMENT			

PAYMENT DUE	TAX YEAR						
08/15/2023	2023						
OWNER NAME	•						
RAYMOND JODI M	RAYMOND JODI M						
PARCEL ID							
615-049-							
AMOUNT	AMOUNT						
DUE							
AMOUNT							
PAID							

PAYABLE MAIL				PO E PO E OHNSON	BOX I VT	603 050	656	NSON	Γ		
				802-6	535-	261:	1				
PARCEL	ID	BILL DAT	TE TAX YEAF	2							
410-080.		09/20/20:	23 2023)							
Location: Description	on: 0.6		J					# 336-10 . PARCEL			DE:104 0.65
	99 C	HARLES A	LLEN ROAD								
	WOLCO	OTT VT 0	5680								
								FOR I	NCOME	TAX PURPOSES	3
	ASSI	ESSED VAL	UE								
REAL			44,50	C							
TOTAL TAX	ABLE VA	LUE	44,500	<u> </u>							
GRAND LIS	T VALUE	s	445.0	0							
		JNICIPAL TA							DUCATIO		
TAX RATE NAM	E		x GRAND LIST =			RATE	NAME	TAX	RATE	x GRAND LIST =	TAXES
VILL TAX		0.1805	x445.00=	80	. 32	ta: Payme	x rate ca		informat DN STAT T Tunici	ion. E PAYMENT AX SUMMARY pal + Educat	
	Т	OTAL MUNI	CIPAL TAX	80.			/ /		-	L TAX	80.32
		IPAL STAT			4		/ /	TOTAL SI			
	MUN	ICIPAL NE							NET TA	X DUE)
		DETA	CH THE STUB	BELOW AND	RETUR	N WIT	H YOUR	PAYMENT			

PAYMENT DUE	TAX YEAR
08/15/2023	2023
OWNER NAME	•
REEVE ROBERT J	
PARCEL ID	
410-080-	
AMOUNT	
DUE	
AMOUNT	
PAID	

PAYABLE 1 MAIL 1			JC VILL	AGE PO BO DHNSON	XC	603		NSON	ſ		
	DT.			802-6	35-	2611	-				
PARCEL	ID	BILL DATE	TAX YEAR)							
515-010.		09/20/2023	2023								
Location: Descriptio		RK AVE 8 AC & 2 AF	T BLDG					# 336-10	4-10726 ACRES	SCL COD	DE:104 0.38
OWNER	SCHII 18 CI	JD CLAUDE W EVELLA SUSA LARK AVE SON VT 056	NE					FOR I	NCOME TA	X PURPOSES	
	ASS	ESSED VALUE									
REAL			246,200								
TOTAL TAX	ABLE VA	LUE —	246,200	-							
GRAND LIST	r value	S	2,462.00								
TAX RATE NAME		UNICIPAL TAXES TAX RATE x G		TAXES	TAX	RATE	NAME		UCATION TA	AXES GRAND LIST =	TAXES
VILL TAX		0.1805	x2,462.00=	444	39	tax	rate ca	se side for alculation	education information.		
					1	Paymer 08/1	5/2023	EDUCATIC	N STATE I	PAYMENT	
	MUNIC	OTAL MUNICIE	PAYMENT	444.3	2 9 4		/ /	TOTAL SI		INT	on 444.39
	MUN	DETACH	THE STUB BE	LOW AND I	RETUR	N WITH	YOUR				

PAYMENT DUE	TAX YEAR					
08/15/2023	2023					
OWNER NAME						
RENAUD CLAUDE W						
PARCEL ID						
515-010-						
AMOUNT	AMOUNT					
DUE						
AMOUNT						
PAID						

PAYABLE TO: MAIL TO: TAX B	ILL	JC VILL		X 603 VT 056	556	NSON	
PARCEL ID	BILL DATE	TAX YEAR					
604-140.	09/20/2023	3 2023					
Location: 582	GOULD HILL					HOUSESITE TAX INFORM	ATION
Description:	1.03 AC & DWL				SPAN	# 336-104-10135 SCI	CODE:104
					TOTAL	PARCEL ACRES	1.03
OWNER R	ICHTER DREW				HOUSE	SITE VALUE	217,000
58	32 GOULD HILL					SITE EDUCATION TAX	
JC	OHNSON VT 05	656				SITE MUNICIPAL TAX	391.69
					HOUSE	SITE TOTAL TAX	391.69
					\square	FOR INCOME TAX PURP	USES
REAL	ASSESSED VALU	217,000					
TOTAL TAXABLE	VALUE	217,000					
GRAND LIST VA	LUES	2,170.00					
	MUNICIPAL TAXE		•			EDUCATION TAXES	
TAX RATE NAME		GRAND LIST =	TAXES	TAX RATE	NAME	TAX RATE x GRAND LI	ST = TAXES
VILL TAX	0.1805	x2,170.00=	391.69	Se tax Paymer	rate ca	se side for education alculation information. EDUCATION STATE PAYMENT TAX SUMMAR	
M	TOTAL MUNICI UNICIPAL STATE	PAYMENT	391.69	· 3 4	/ /	Municipal + Edu TOTAL TAX TOTAL STATE PAYMENT	acation 391.69
	MUNICIPAL NET	TAX DUE H THE STUB BE				TOTAL NET TAX DUE	

PAYMENT DUE	TAX YEAR					
08/15/2023	2023					
OWNER NAME	·					
RICHTER DREW						
PARCEL ID						
604-140-						
AMOUNT						
DUE	DUE					
AMOUNT						
PAID						

PAYABLE TO: MAIL TO: TAX BI	LL	VI		AGE OF C PO BOX 603 DHNSON VT 05 802-635-261	656		
PARCEL ID	BILL DATE	TAX	YEAR				
405-025.	09/20/2023	2023					
37 C			STATE		TOTAL PARCEL AC	CRES SCL CODE: 104	
ASS	ESSED VALUE						_
REAL		15	5,100				

TOTAL TAXABLE VALUE	155,100	
GRAND LIST VALUES	1,551.00	

	MUNICIPAL TAXES				EDUCATION TAXES
TAX RATE NAME	TAX RATE x GRAND LIST =	TAXES	TAX	RATE NAME	TAX RATE x GRAND LIST = TAX
VILL TAX	0.1805 x1,551.00=	279.96			
					rse side for education valculation information.
			1	Payments 08/15/2023	EDUCATION STATE PAYMENT
			2	/ /	TAX SUMMARY Municipal + Education
	TOTAL MUNICIPAL TAX	279.96	3	/ /	TOTAL TAX 279
	MUNICIPAL STATE PAYMENT		4		TOTAL STATE PAYMENT
	MUNICIPAL NET TAX DUE			, ,	TOTAL NET TAX DUE
	DETACH THE STUB BELOW	AND RE	TURN	WITH YOUR	PAYMENT

PAYMENT DUE	TAX YEAR						
08/15/2023	2023						
OWNER NAME	·						
ROCHE DONNA - LIFE ESTATE	ROCHE DONNA - LIFE ESTATE						
PARCEL ID							
405-025-							
AMOUNT							
DUE	JE						
AMOUNT							
PAID							

MAIL TO:

VILLAGE OF JOHNSON PO BOX 603

JOHNSON VT 05656

TAX BILL

				802-635-2611
ID	BILL D	DATE TAX	YEAR	

PARCEL ID	BILL DATE	TAX YEAR
507-055.	09/20/2023	2023

Location: 257 LAMOILLE VIEW DR Description: 11.86 AC & DWL

OWNER ROWE MARGARET TRUSTEES OF ROWE, SJ & ME, REV. TRUST 257 LAMOILLLE VIEW DR JOHNSON VT 05656

MUNICIPAL STATE PAYMENT

MUNICIPAL NET TAX DUE

HOUSESITE TAX INFORM	ATION
SPAN # 336-104-10999 SC	L CODE:104
TOTAL PARCEL ACRES	11.86
HOUSESITE VALUE	183,000
HOUSESITE EDUCATION TAX	
HOUSESITE MUNICIPAL TAX	330.32
HOUSESITE TOTAL TAX	330.32
FOR INCOME TAX PURE	POSES

TOTAL STATE PAYMENT

TOTAL NET TAX DUE

\bigcap		ASSESSED V	ALUE						
REAL			205,200						
		LE VALUE	205,200						
GRAND	LIST V	ALUES	2,052.00						
<u> </u>		MUNICIPAL							EDUCATION TAXES
TAX RATE	I NAME	TAX RATE	x GRAND LIST =	TAX	ES 1	TAX	RATE NAME		TAX RATE x GRAND LIST = TAXES
VILL TAX		0.1805	5 x2,052.00=	37(0.39		tax rate		e side for education lculation information.
					-	1	Payments 08/15/202	3	EDUCATION STATE PAYMENT
						2	/	/	TAX SUMMARY Municipal + Education
		TOTAL MUN	NICIPAL TAX	370	. 39	3	/	/	TOTAL TAX 370.39

DETACH THE STUB BELOW AND RETURN WITH YOUR PAYMENT

4

PAYMENT DUE	TAX YEAR						
08/15/2023	2023						
OWNER NAME							
ROWE MARGARET TRUSTEES	ROWE MARGARET TRUSTEES						
PARCEL ID							
507-055-							
AMOUNT							
DUE							
AMOUNT							
PAID							

MAIL TO:

VILLAGE OF JOHNSON PO BOX 603

JOHNSON VT 05656

TAX BILL

802-635-2611

PARCEL ID	BILL DATE	TAX	YEAR
100-190.	09/20/2023	2023	

Location: 304 LOWER MAIN E Description: 0..66 AC & DWL

OWNER ROWELL LISA A PO BOX 294 JOHNSON VT 05656

HOUSESITE TAX INFORMATION	1	
SPAN # 336-104-10575 SCL COD	E:104	
TOTAL PARCEL ACRES	0.66	
HOUSESITE VALUE 1:	24,600	
HOUSESITE EDUCATION TAX		
HOUSESITE MUNICIPAL TAX	224.90	
HOUSESITE TOTAL TAX	224.90	
FOR INCOME TAX PURPOSES		

(ASSESSED VA	LUE								
REAL			124,60	0							
	TAXABLI	E VALUE	124,60								
GRAND	TTPI AV	ATOF2	1,240.0	•							
		MUNICIPAL 1					E	DUCATIC	N TAXES		
TAX RATE	E NAME	TAX RATE	x GRAND LIST :	= TA2	XES TA	X RATE NAME	TA	X RATE	x GRAND	LIST =	TAXES
VILL TAX		0.1805	x1,246.00=	22	24.90		rse side for calculation				
1											

	1 0	8/15/2023	EDUCATION STATE PAYMENT	
	2	/ /	TAX SUMMARY	
	3	/ /	Municipal + Education TOTAL TAX 224.	90
TOTAL MUNICIPAL TAX 224.90 MUNICIPAL STATE PAYMENT	4		TOTAL STATE PAYMENT	
MUNICIPAL NET TAX DUE		, ,	TOTAL NET TAX DUE	

DETACH THE STUB BELOW AND RETURN WITH YOUR PAYMENT

PAYMENT DUE	TAX YEAR
08/15/2023	2023
OWNER NAME	
ROWELL LISA A	
PARCEL ID	
100-190-	
AMOUNT	
DUE	
AMOUNT	
PAID	

PAYABLE TO MAIL TO	0:	JC	AGE PO BO PHNSON	DX 60	3	NSON	
TAX	BILL		802-63	35-26	11		
PARCEL I	D BILL DATE	TAX YEAR					
200-020.	09/20/2023	2023					
	54 VT RTE 100C n: 0.2 AC & DWL RUFFLE SAGE					#336-104-10805 SCL COD PARCEL ACRES	E:104 0.20
	77 FENMORE ST	05661					
	MORRISVILLE VT	05661					
						FOR INCOME TAX PURPOSES	
	ASSESSED VALUE	5					
REAL		183,400					
TOTAL TAXA	_	183,400					
GRAND LIST		1,834.00					
TAX RATE NAME	MUNICIPAL TAXE TAX RATE x (TAXES	TAX RA	TE NAME	EDUCATION TAXES TAX RATE x GRAND LIST =	TAXES
VILL TAX	0.1805	x1,834.00=	331.0	4		se side for education alculation information.	
				Pa	yments	I	
				1	08/15/2023	EDUCATION STATE PAYMENT	
				2	/ /	TAX SUMMARY Municipal + Educatio	
	TOTAL MUNICI	PAL TAX	331.04	-	/ /	TOTAL TAX	331.04
	MUNICIPAL STATE			4	/ /	TOTAL STATE PAYMENT	
	MUNICIPAL NET	TAX DUE THE STUB BE	LOW AND P	FTTIPN -		TOTAL NET TAX DUE	
		THE STUD DE			100k		

PAYMENT DUE	TAX YEAR								
08/15/2023	2023								
OWNER NAME									
RUFFLE SAGE	RUFFLE SAGE								
PARCEL ID									
200-020-	200-020-								
AMOUNT									
DUE									
AMOUNT									
PAID									

PAYABLE TO: MAIL TO: TAX B	ILL	VILL JC	PO BC DHNSON	X 603 VT 056		ISON	
			802-63	5-2611			
PARCEL ID	BILL DATE	TAX YEAR					
405-030.	09/20/2023	3 2023					
Location: 50 (Description: (-					HOUSESITE TAX INFORMAT # 336-104-11456 SCL PARCEL ACRES	CION CODE: 104 0.31
BL PC	LERNO S JOSE ACK M KATHLE BOX 259 HNSON VT 05	EN		H H H	HOUSE: HOUSE: HOUSE:	SITE VALUE SITE EDUCATION TAX SITE MUNICIPAL TAX SITE TOTAL TAX FOR INCOME TAX PURPOS	153,200 276.53 276.53
A	SSESSED VALU	E					
REAL TOTAL TAXABLE	VALUE	153,200 153,200					
GRAND LIST VA	LUES	1,532.00					
TAX RATE NAME	MUNICIPAL TAXY TAX RATE X 0.1805	GRAND LIST = x1,532.00=	TAXES 276.53	TAX RATE NA	AME	EDUCATION TAXES TAX RATE x GRAND LIST	= TAXES
				tax : Payment	rate ca	e side for education lculation information. TOTAL EDUCATION TAX EDUCATION STATE PAYMENT	
	TOTAL MUNICI		276.53	1 08/15 2 3	/2023	EDUCATION STATE PAIMENT EDUCATION NET TAX DUE TAX SUMMARY Municipal + Educa TOTAL TAX	ation 276.53
	NICIPAL STATE MUNICIPAL NET	PAYMENT		4	/ /	TOTAL STATE PAYMENT TOTAL NET TAX DUE PAYMENT	

PAYMENT DUE	TAX YEAR
08/15/2023	2023
OWNER NAME	•
SALERNO S JOSEPH	
PARCEL ID	
405-030-	
AMOUNT	
DUE	
AMOUNT	
PAID	

MAIL TO:

VILLAGE OF JOHNSON PO BOX 603

JOHNSON VT 05656

TAX BILL

802-635-2611

PARCEL ID	BILL DATE	TAX	YEAR
515-025.	09/20/2023	2023	

Location: 59 CLARK AVE Description: 0.6 AC & DWL/1 APT

OWNER SCHULTZ JONATHAN A 59 CLARK AVE JOHNSON VT 05656

HOUSESITE TAX INFORMATION	
SPAN # 336-104-11057 SCL CODE: 104	
TOTAL PARCEL ACRES 0.60	
HOUSESITE VALUE 198,100	
HOUSESITE EDUCATION TAX	
HOUSESITE MUNICIPAL TAX 357.57	
HOUSESITE TOTAL TAX 357.57	
FOR INCOME TAX PURPOSES	

TOTAL TAX

TOTAL STATE PAYMENT

TOTAL NET TAX DUE

357.57

		ASSESSED VA	LUE							
REAL			198,100							
TOTAL	TAXABLI	E VALUE	198,100							
GRAND	LIST VA	LUES	1,981.00							
=		MUNICIPAL T	AXES				EDU	JCATION	I TAXES	
TAX RATE	NAME	TAX RATE	x GRAND LIST =	TAX	XES :	TAX RATE NAME			x GRAND LIST =	TAXES
VILL TAX		0.1805	x1,981.00=	35	57.57		se side for e alculation in EDUCATION	nformati		
						2 / /	Mu		AX SUMMARY pal + Education	

3

357.57

DETACH THE STUB BELOW AND RETURN WITH YOUR PAYMENT

VILLAGE OF JOHNSON

TOTAL MUNICIPAL TAX

MUNICIPAL STATE PAYMENT MUNICIPAL NET TAX DUE

PAYMENT DUE	TAX YEAR									
08/15/2023	2023									
OWNER NAME										
SCHULTZ JONATHAN A	SCHULTZ JONATHAN A									
PARCEL ID										
515-025-										
AMOUNT										
DUE										
AMOUNT										
PAID										

PAYABLE T MAIL T TAX	0:		VILI J	PO E PO E OHNSON	BOX	603		NSON	Γ		
				802-6	535-	261	1				
PARCEL I	D	BILL DA	TE TAX YEAR								
131-060.	(09/20/20	23 2023]							
Location: 1	162 KAT	Y WIN R	D				\bigcap				
Description	n: 1982	2 ARTCRA	FT MH				SPAN	# 336-10	4-1102	21 SCL CO	DDE:104
OWNER	PO BO										
	JOHNS	ON VT (15656								
								FOR I	NCOME	TAX PURPOSE	S
(ASSE	SSED VA	LUE								
REAL			7,70								
TOTAL TAXA	BLE VAI	LUE	7,700)							
GRAND LIST	VALUES	3	77.0								
		NICIPAL TA							DUCATIO		maying
TAX RATE NAME	<u> </u>	0.1805	x GRAND LIST = x77.00=	TAXI 13	.90	RATE	NAME	TAX	RATE	x GRAND LIST =	= TAXES
					1	ta: Payme	x rate ca	se side for alculation EDUCATIC	informat		
	MUNIC	IPAL STAT	CIPAL TAX E PAYMENT T TAX DUE	13.	90 3 4		/ /	TOTAL ST	Iunici TOTA	pal + Educat L TAX LYMENT	ion 13.90
		DETA	CH THE STUB I	BELOW AND	RETUR	N WIT	H YOUR	PAYMENT			

PAYMENT DUE	TAX YEAR
08/15/2023	2023
OWNER NAME	•
SCOTT FAY & BONITA	
PARCEL ID	
131-060-	
AMOUNT	
DUE	
AMOUNT	
PAID	

MAIL TO:

VILLAGE OF JOHNSON PO BOX 603

JOHNSON VT 05656

802-635-2611

TAX BILL

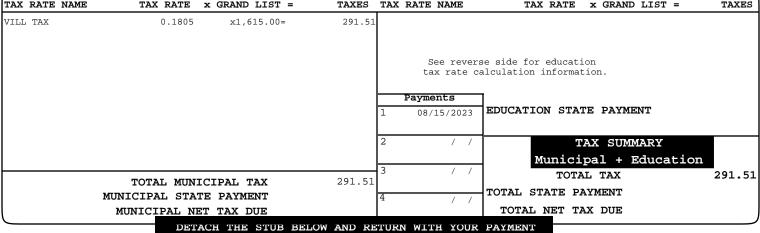
PARCEL ID	BILL DATE	TAX	YEAR
600-155.	09/20/2023	2023	

Location: 347 LOWER MAIN W Description: 5 AC & DWL

OWNER SHELTRA BERNARD & JANET PO BOX 72 JOHNSON VT 05656

HOUSESITE TAX INFORMATION	1
SPAN # 336-104-11027 SCL COD	E:104
TOTAL PARCEL ACRES	5.00
HOUSESITE VALUE 1!	55,200
HOUSESITE EDUCATION TAX	
HOUSESITE MUNICIPAL TAX	280.14
HOUSESITE TOTAL TAX	280.14
FOR INCOME TAX PURPOSES	

ASSESSED V	ALUE						
REAL	161,500						
	161 500						
TOTAL TAXABLE VALUE	161,500						
GRAND LIST VALUES	1,615.00						
MUNICIPAL	TAXES			E	DUCATION TAXES		
TAX RATE NAME TAX RATE	x GRAND LIST =	TAXES	TAX RATE NAME	TA	X RATE x GRAN	D LIST =	TAXES



PAYMENT DUE	TAX YEAR									
08/15/2023	2023									
OWNER NAME	•									
SHELTRA BERNARD & JANET	SHELTRA BERNARD & JANET									
PARCEL ID										
600-155-										
AMOUNT										
DUE										
AMOUNT										
PAID										

PAYABLE TO MAIL TO TAX):	T	V		PO PO OHNSO	BOX	60	3	NSON	1			
	DTT				802-	635	-26	11					
PARCEL II	>	BILL DA	TE TAX	YEAR)								
520-022.	C	9/20/20	023 2023	3									
Location: R Description OWNER	: 0.34		ARTHUR	J					# 336-10 L PARCEL			SCL CODE	:104 0.34
		VT 05	672										
									FOR I	NCOME	TAX PU	JRPOSES	
	ASSE	SSED VA	LUE										
REAL				70,400									
TOTAL TAXAB	BLE VAI	JUE		70,400	_								
GRAND LIST	VALUES	}	•	704.00									
		NICIPAL T									N TAXES		
TAX RATE NAME	1	CAX RATE		D4.00=	12'	7.07	AX RAT	E NAME			x GRAND	LIST =	TAXES
						1	Pay		se side for alculation	informat ON STAT	tion. TE PAYME AX SUMM		1
	MUNICI	DTAL MUNI IPAL STAT CIPAL NE	TE PAYME ET TAX D	NT UE	127 ELOW AND	4	JRN WI	/ / / / ITH YOUR	TOTAL ST	TOTA	L TAX AYMENT		127.07

PAYMENT DUE	TAX YEAR
08/15/2023	2023
OWNER NAME	
SHINNERS IV ARTHUR J	
PARCEL ID	
520-022-	
AMOUNT	
DUE	
AMOUNT	
PAID	

PAYABLE TO: MAIL TO: PO BOX 603 JOHNSON VT 05656 TAX BILL 802-635-2611 PARCEL ID BILL DATE | TAX YEAR 09/20/2023 2023 131-001. Location: 1 KATY WIN RD HOUSESITE TAX INFORMATION Description: 48.71 AC/MH PARK & STOR BLDGS SPAN #336-104-11878 SCL CODE: 104 48.71 TOTAL PARCEL ACRES OWNER SHIP SEVIN II LLC HOUSESITE EDUCATION TAX 1700 WILLISTON RD SO BURLINGTON VT 05403 HOUSESITE MUNICIPAL TAX HOUSESITE TOTAL TAX FOR INCOME TAX PURPOSES ASSESSED VALUE REAL 1,245,000 1,245,000 TOTAL TAXABLE VALUE

12,450.00 MUNICIPAL TAXES EDUCATION TAXES TAXES TAX RATE NAME TAX RATE NAME TAX RATE x GRAND LIST = TAX RATE x GRAND LIST = TAXES VILL TAX 2,247.23 0.1805 x12,450,00= See reverse side for education tax rate calculation information. Payments EDUCATION STATE PAYMENT 08/15/2023 1 2 TAX SUMMARY 1 1 Municipal + Education 3 / 1 TOTAL TAX 2,247.23 TOTAL MUNICIPAL TAX 2,247.23 TOTAL STATE PAYMENT MUNICIPAL STATE PAYMENT MUNICIPAL NET TAX DUE TOTAL NET TAX DUE DETACH THE STUB BELOW AND RETURN WITH YOUR PAYMENT

VILLAGE OF JOHNSON

GRAND LIST VALUES

PAYMENT DUE TAX YEAR 08/15/2023 2023 OWNER NAME SHIP SEVIN II LLC PARCEL ID 131-001-AMOUNT DUE AMOUNT PAID

PAYABLE TO:	VILLAGE OF JOHNSON
MAIL TO:	PO BOX 603
	JOHNSON VT 05656
TAX BILL	

802-635-2611

PARCEL ID	BILL DATE	TAX YEAR
131-005.	09/20/2023	2023
Terretion: F2 c C		

Location: 53 & 69 KATY WIN RD Description: .69 AC & DWL

OWNER SHIP SEVIN II LLC 1700 WILLISTON RD SO BURLINGTON VT 05403 SPAN # 336-104-10291 SCL CODE: 104 TOTAL PARCEL ACRES

0.69

FOR INCOME TAX PURPOSES

	ASSE	SSED VA	LUE										
REAL			292,800										
TOTAL	TAXABLE VA	LUE	292,800										
GRAND	LIST VALUES	5	2,928.00										
	MU	NICIPAL T	AXES						EDUCA	TION TAX	ES		
TAX RATE	NAME	FAX RATE	x GRAND LIST =	TAX	ES :	TAX RA	ATE NAME		TAX RAT	FE x GR	AND LIST	=	TAXES
VILL TAX		0.1805	x2,928.00=	528	3.50		See rever tax rate c						
					F	Pa	yments	T I					
						1	08/15/2023	EDUCA	rion s	TATE PA	YMENT		
						2	/ /		Muni		UMMARY + Educa	tion	
			ICIPAL TAX	528		3	/ /		т	OTAL TAX	ĸ		528.50
	MUNIC	IPAL STA	TE PAYMENT		4	4	/ /	1 TOTAL	STATE	PAYMEN	T		
	MUN	CIPAL N	ET TAX DUE					TOT	AL NET	TAX DU	E		
		DIF	ACH THE STUB BE		DES	DITTIONT 1	AT THE YOUT						

PAYMENT DUE	TAX YEAR					
08/15/2023	2023					
OWNER NAME	÷					
SHIP SEVIN II LLC						
PARCEL ID						
131-005-						
AMOUNT						
DUE	JE					
AMOUNT						
PAID						

PAYABLE TO: MAIL TO:	VILLA JOI	PO BO	OF JC 0X 603 VT 0565		NSON	
TAX BILL		802-63	5-2611			
PARCEL ID BILL DA		002 00	0 2022			
	023 2023					
Location: 240 KATY WIN F Description: 1979 NASHUA			s	PAN	# 336-104-11314 SCL CODE:104	
OWNER SHIP SEVIN I 1700 WILLIST SO BURLINGTO	ON RD					
			l		FOR INCOME TAX PURPOSES	
ASSESSED VA	LUE					\square
REAL	8,400					
TOTAL TAXABLE VALUE	8,400					
GRAND LIST VALUES	84.00					
MUNICIPAL T TAX RATE NAME TAX RATE	AXES x GRAND LIST =	TAXES	TAX RATE NA	ME	EDUCATION TAXES TAX RATE x GRAND LIST = TAX	XES
VILL TAX 0.1805	x84.00=	15.16	See		se side for education alculation information.	
			Payment	s	1	
			1 08/15/		EDUCATION STATE PAYMENT	
			2	/ /	TAX SUMMARY Municipal + Education	
TOTAL MUN MUNICIPAL STA	ICIPAL TAX TE PAYMENT	15.16	3			.16
MUNICIPAL N	ET TAX DUE ACH THE STUB BEL	OW AND RE		YOUR	TOTAL NET TAX DUE	ل

PAYMENT DUE	TAX YEAR					
08/15/2023	2023					
OWNER NAME	WNER NAME					
SHIP SEVIN II LLC	SHIP SEVIN II LLC					
PARCEL ID						
131-140-						
AMOUNT						
DUE						
AMOUNT						
PAID						

PAYABLE TO: MAIL TO:	-	JC JC	AGE PO BC DHNSON	X 603	3	NSON			
TAX BII	ىلە		802-63	5-261	L 1				
PARCEL ID	BILL DATE	TAX YEAR							
131-165. 0	9/20/2023	2023							
Location: 263 KAT Description: 1987					SPAN	# 336-104	-11686	SCL CODE:	104
1700 1	SEVIN II LI WILLISTON F RLINGTON VI	D							
						FOR IN	COME TAX	PURPOSES	
ASSE	SSED VALUE								
REAL		13,900							
TOTAL TAXABLE VAI	'UE	13,900							
GRAND LIST VALUES		139.00							
	NICIPAL TAXES		•				JCATION TAX		$ \longrightarrow $
TAX RATE NAME I	0.1805	x139.00=	25.09	TAX RAT	E NAME	TAX	RATE x GI	RAND LIST =	TAXES
				t Payr		se side for e alculation ir EDUCATION	nformation.	AYMENT	
				2	/ /	Mu		SUMMARY + Education	
MUNICI	TAL MUNICIP PAL STATE P CIPAL NET T	AYMENT AX DUE	25.09	4	/ /	TOTAL STA TOTAL N	TOTAL TA	AL X	25.09
	DETACH	THE STUB BE	LOW AND RI	STURN WI	TH YOUR	PAYMENT			

PAYMENT DUE	TAX YEAR					
08/15/2023	2023					
OWNER NAME	•					
SHIP SEVIN II LLC	SHIP SEVIN II LLC					
PARCEL ID						
131-165-						
AMOUNT						
DUE	DUE					
AMOUNT	MOUNT					
PAID						

PAYABLE TO MAIL TO	D:		GE (PO BO NSON	X 60)3	NSON		
TAX	${f BILL}$	8	02-63	5-26	:11			
PARCEL II	D BILL DATE		02 05	5 20				
133-025.	09/20/2023	-						
Location: 5	59 KATY WIN W							$ \frown $
Description	n: 1980 SKYLINE	MH			SPAN	# 336-104-11301	SCL CODE:104	
OWNER	SHIP SEVIN II 1700 WILLISTON SO BURLINGTON	RD						
						FOR INCOME TA	X PURPOSES	
	ASSESSED VALU	Έ						$\overline{}$
REAL		7,900						
TOTAL TAXA	BLE VALUE	7,900						
GRAND LIST	VALUES	79.00						
	MUNICIPAL TAX					EDUCATION T		\equiv
TAX RATE NAME	0.1805	GRAND LIST = x79.00=	TAXES 14.26		TE NAME	TAX RATE x (RAND LIST = TA	AXES
						se side for education alculation information.		
					yments] EDUCATION STATE F	A VMENT	
				1	08/15/2023	EDUCATION STATE P	AIMENI	
				2	/ /		SUMMARY + Education	
	TOTAL MUNIC	IPAL TAX	14.26	3	/ /	TOTAL T		4.26
	MUNICIPAL STATE			4	/ /	TOTAL STATE PAYME		
	MUNICIPAL NET					TOTAL NET TAX D	UE	
	DETAC	H THE STUB BELO	W AND RE	TURN	VITH YOUR	PAYMENT		

PAYMENT DUE	TAX YEAR					
08/15/2023	2023					
OWNER NAME	•					
SHIP SEVIN II LLC	SHIP SEVIN II LLC					
PARCEL ID						
133-025-						
AMOUNT						
DUE	IE IIIIIIIIIIIIIIIIIIIIIIIIIIIIIIIIIII					
AMOUNT	UNT					
PAID						

PAYABLE T MAIL T	0:	VILLA JOH	GE (PO BO INSON	X 603		NSON
TAX	BILL	8	802-63	5-261	1	
PARCEL I	D BILL DAT				_	
133-050.	09/20/202					
	80 KATY WIN W n: 2001 FLEETWOO	DD MH			SPAN	# 336-104-11352 SCL CODE: 104
OWNER	SHIP SEVIN II 1700 WILLISTON SO BURLINGTON	RD				
						FOR INCOME TAX PURPOSES
	ASSESSED VALU	JE				
REAL		33,800				
TOTAL TAXA	BLE VALUE	33,800				
GRAND LIST	VALUES	338.00				
TAX RATE NAME	MUNICIPAL TAX TAX RATE X	ES GRAND LIST =	TAXES	TAX RATE	NAME	EDUCATION TAXES TAX RATE x GRAND LIST = TAXES
VILL TAX	0.1805	x338.00=	61.01	S	See rever	se side for education valculation information.
				Payme	ents	I
				1 08/	15/2023	EDUCATION STATE PAYMENT
				2	/ /	TAX SUMMARY Municipal + Education
	TOTAL MUNIC	IPAL TAX	61.01	3	/ /	TOTAL TAX 61.01
	MUNICIPAL STATE			4	/ /	TOTAL STATE PAYMENT
	MUNICIPAL NET	TAX DUE H THE STUB BELC	W AND RE	TURN WIT	TH YOUR	TOTAL NET TAX DUE

PAYMENT DUE	TAX YEAR					
08/15/2023 2023						
OWNER NAME	WNER NAME					
SHIP SEVIN II LLC	SHIP SEVIN II LLC					
PARCEL ID						
133-050-						
AMOUNT						
DUE						
AMOUNT						
PAID						

MAIL TO:

VILLAGE OF JOHNSON PO BOX 603

JOHNSON VT 05656

802-635-2611

TAX BILL

PARCEL ID	BILL DATE	TAX YEAR
600-168.	09/20/2023	2023

Location: 31 DRAG LOT RD Description: 78.7 AC-64.2 AC VILLAGE

OWNER SHOVER JAMIE SHOVER CLAUDIA & JAMES 31 DRAG LOT RD JOHNSON VT 05656

MUNICIPAL NET TAX DUE

1	HOUSESITE TAX INFORMATION	
	SPAN # 336-104-10820 SCL CODE: 104	
	TOTAL PARCEL ACRES 78.70	
	HOUSESITE VALUE 242,100	
	HOUSESITE EDUCATION TAX	
	HOUSESITE MUNICIPAL TAX 436.99	
	HOUSESITE TOTAL TAX 436.99	
	FOR INCOME TAX PURPOSES	

TOTAL NET TAX DUE

	ASSESSED VA	LUE							
REAL		311,500							
	AXABLE VALUE	311,500							
GRAND L	IST VALUES	3,115.00							
	MUNICIPAL T	AXES					EDUCATION TAXE	S	
TAX RATE N	NAME TAX RATE	x GRAND LIST =	TAXE	S TAX R	ATE NAME	Т	AX RATE x GRA	ND LIST =	TAXES
VILL TAX	0.1805	x3,115.00=	562.	. 26			or education n information.		
				1 1	ayments 08/15/2023	EDUCAT	ION STATE PAY	MENT	
				2	/ /		TAX SU Municipal +		
	TOTAL MUNI MUNICIPAL STAT	-	562.	-		TOTAL	TOTAL TAX STATE PAYMENT		562.26

DETACH THE STUB BELOW AND RETURN WITH YOUR PAYMENT

PAYMENT DUE	TAX YEAR				
08/15/2023	2023				
OWNER NAME	•				
SHOVER JAMIE					
PARCEL ID					
600-168-					
AMOUNT					
DUE					
AMOUNT					
PAID					

MAIL TO:

VILLAGE OF JOHNSON PO BOX 603

JOHNSON VT 05656

TAX BILL

802-635-2611

PARCEL ID	BILL DATE	TAX	YEAR
500-130.	09/20/2023	2023	

Location: 180 RAILROAD ST Description: 0.32 AC & DWL

OWNER SIEGEL MELVIN REVOCABLE TRUST SIEGEL MELVIN - TRUSTEE 180 RAILROAD ST JOHNSON VT 05656

(HOUSESITE TAX INFORMATION	
SPAN # 336-104-11040 SCL CODE: 1	.04
TOTAL PARCEL ACRES 0	.32
HOUSESITE VALUE 152,	800
HOUSESITE EDUCATION TAX	
HOUSESITE MUNICIPAL TAX 27	5.80
HOUSESITE TOTAL TAX 27	5.80
FOR INCOME TAX PURPOSES	

A	SSESSED VAI	LUE							
REAL		152,800							
TOTAL TAXABLE	VALUE	152,800							
GRAND LIST VAL	UES	1,528.00							
	MUNICIPAL TZ	AXES			El	DUCATIO	N TAXES		
TAX RATE NAME	TAX RATE	x GRAND LIST =	TAXES	TAX RATE NAME	TAX	K RATE	x GRAND	LIST =	TAXES
VILL TAX	0.1805	x1,528.00=	275.8	0					
					erse side for				

See reverse side for education tax rate calculation information

	Payments		
	1 08/15/2023 EDUCATION STATE PAYMENT		
	2 / / TAX SUMMARY		
	Municipal + Education		
TOTAL MUNICIPAL TAX 275.80	³ / / TOTAL TAX 275.80		
MUNICIPAL STATE PAYMENT	4 TOTAL STATE PAYMENT		
MUNICIPAL NET TAX DUE	TOTAL NET TAX DUE		
DETACH THE STUB BELOW AND RE	TURN WITH YOUR PAYMENT		

	PAYMENT DUE	TAX YEAR				
08/3	15/2023	2023				
OWNER NAME	5					
SIEGEL MEI	LVIN REVOCABLE TRUST					
PARCEL ID						
500-130-						
AMOUNT						
DUE						
AMOUNT	AMOUNT					
PAID	AID					

PAYABLE TO: MAIL TO:		VILLZ	PO BC	OF J 0x 603 VT 056		NSON	
TAX BI	LL		802-63	5-2611			
PARCEL ID	BILL DATE	TAX YEAR	002-03	J-2011			
134-025.	09/20/2023	2023					
Location: 33 KAT Description: 198		ш н			SPAN	HOUSESITE TAX INFORMAT # 336-104-10766 SCL (CODE: 104
SIMP	SON ALLISON SON ELIJAH : ATY WIN E				HOUSE	SITE VALUE SITE EDUCATION TAX SITE MUNICIPAL TAX	11,200 20.22
JOHN	SON VT 056	56			HOUSE	SITE TOTAL TAX FOR INCOME TAX PURPOS	20.22 Ses
ASS	ESSED VALUE						
REAL		11,200					
TOTAL TAXABLE V	ALUE —	11,200					
GRAND LIST VALUE	S	112.00					
TAX RATE NAME	UNICIPAL TAXES TAX RATE x G		TAXES	TAX RATE N	IAME	EDUCATION TAXES TAX RATE x GRAND LIST	= TAXES
VILL TAX	0.1805	x112.00=	20.22	See		se side for education	
						alculation information.	
				Paymen 1 08/15	ts 5/2023	EDUCATION STATE PAYMENT	
				2	/ /	TAX SUMMARY Municipal + Educa	
MUNI	FOTAL MUNICIE CIPAL STATE E NICIPAL NET T	PAYMENT	20.22	-	/ /	TOTAL TAX TOTAL STATE PAYMENT TOTAL NET TAX DUE	20.22
		THE STUB BE	LOW AND RI	TURN WITH	YOUR		

PAYMENT DUE	TAX YEAR					
08/15/2023	2023					
OWNER NAME						
SIMPSON ALLISON M						
PARCEL ID						
134-025-						
AMOUNT						
DUE						
AMOUNT						
PAID						

MAIL TO:

VILLAGE OF JOHNSON PO BOX 603

JOHNSON VT 05656

802-635-2611

TAX BILL

PARCEL ID	BILL DATE	TAX YEAR
500-145.	09/20/2023	2023

Location: 213 RAILROAD ST Description: 0.9 AC & DWL

OWNER SLADYK MARY - LIFE ESTATE 213 RAILROAD STREET JOHNSON VT 05656

HOUSESITE TAX INFORMATION	T	
SPAN # 336-104-11042 SCL COD	E:104	
TOTAL PARCEL ACRES	0.90	
HOUSESITE VALUE 19	95,300	
HOUSESITE EDUCATION TAX		
HOUSESITE MUNICIPAL TAX	352.52	
HOUSESITE TOTAL TAX	352.52	
FOR INCOME TAX PURPOSES		

TOTAL TAX

TOTAL STATE PAYMENT

TOTAL NET TAX DUE

352.52

\bigcap	ASSESSED VA	LUE				
REAL		195,300				
	TAXABLE VALUE	195,300				
GRAND	LIST VALUES	1,953.00				
TAX RATE	MUNICIPAL T	XXES X GRAND LIST =	TAX		RATE NAME	EDUCATION TAXES TAX RATE x GRAND LIST = TAXES
VILL TAX	0.1805	x1,953.00=		2.52	See rever	se side for education alculation information. EDUCATION STATE PAYMENT
				2	/ /	TAX SUMMARY Municipal + Education

3

352.52

DETACH THE STUB BELOW AND RETURN WITH YOUR PAYMENT

VILLAGE OF JOHNSON

TOTAL MUNICIPAL TAX

MUNICIPAL STATE PAYMENT MUNICIPAL NET TAX DUE

PAYMENT DUE	TAX YEAR						
08/15/2023	2023						
OWNER NAME							
SLADYK MARY - LIFE ESTATE							
PARCEL ID							
500-145-							
AMOUNT							
DUE							
AMOUNT							
PAID							

PAYABLE T MAIL T	0:	JO JO	AGE (PO BO PHNSON	X 603	3	NSON			
TAX	BILL		802-63	5-261	.1				
PARCEL I	D BILL DAT								
615-100.	09/20/202								
	146 PARK ST n: 1989 DEROSE	MH			SPAN	# 336-104	-10067	SCL CODE:	:104
OWNER	SLAYTON DALTO 146 PARK ST JOHNSON VT 0								
						FOR IN	COME TAX	V PURPOSES	
	ASSESSED VAL	UE							
REAL		13,800							
TOTAL TAXA	BLE VALUE	13,800							
GRAND LIST	VALUES	138.00							
	MUNICIPAL TA	XES				EDU	CATION TA	XES	\equiv
TAX RATE NAME	TAX RATE :	x GRAND LIST =	TAXES	TAX RATI	E NAME	TAX	RATE x G	RAND LIST =	TAXES
VILL TAX	0.1805	x138.00=	24.91			se side for e alculation in			
					15/2023	EDUCATION		AYMENT SUMMARY	
	TOTAL MUNIC MUNICIPAL STAT MUNICIPAL NET	E PAYMENT	24.91	3	/ /	TOTAL STA	nicipal TOTAL TA	+ Education AX NT	24.91
		CH THE STUB BE	LOW AND RE	TURN WI	TH YOUR				

PAYMENT DUE	TAX YEAR							
08/15/2023	2023							
OWNER NAME	OWNER NAME							
SLAYTON DALTON S								
PARCEL ID								
615-100-								
AMOUNT								
DUE	DUE							
AMOUNT								
PAID								

MAIL TO:

VILLAGE OF JOHNSON PO BOX 603

JOHNSON VT 05656

802-635-2611

TAX BILL

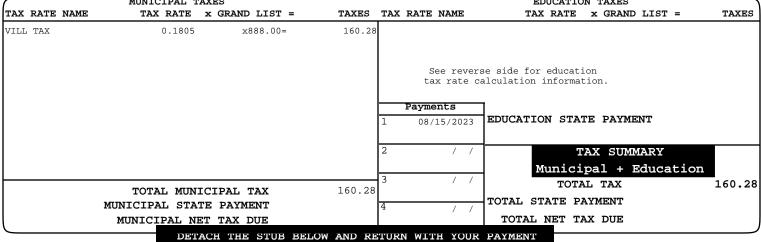
PARCEL ID	BILL DATE	TAX YEAR
604-220.	09/20/2023	2023

Location: 766 GOULD HILL Description: 1.5 AC & MH-.77 AC VILLAGE

OWNER SMITH DAVID M LIFE ESTATE PO BOX 85 JOHNSON VT 05656

HOUSESITE TAX	INFORMATION
SPAN # 336-104-11208	SCL CODE:104
TOTAL PARCEL ACRES	1.50
HOUSESITE EDUCATION	TAX
HOUSESITE MUNICIPAL	TAX
HOUSESITE TOTAL TAX	
FOR INCOME TA	AX PURPOSES

ASSESSED VA	LUE		
REAL	88,800		
TOTAL TAXABLE VALUE	88,800		
GRAND LIST VALUES	888.00		
MUNICIPAL T	AXES	E	DUCATION TAXES



PAYMENT DUE	TAX YEAR						
08/15/2023	2023						
OWNER NAME							
SMITH DAVID M LIFE ESTATE							
PARCEL ID							
604-220-							
AMOUNT							
DUE							
AMOUNT							
PAID							

MAIL TO:

VILLAGE OF JOHNSON PO BOX 603

JOHNSON VT 05656

TAX BILL

802-635-2611

PARCEL ID	BILL DATE	TAX	YEAR
405-065.	09/20/2023	2023	

Location: 289 CLAY HILL Description: 10.09 AC & DWL

OWNER SMITH FAMILY REV TRUST GORDON C & CAROLYN A. SMITH TRUSTEES PO BOX 25 JOHNSON VT 05656

HOUSESITE TAX INFORMATI	ION
SPAN # 336-104-11468 SCL C	ODE:104
TOTAL PARCEL ACRES	10.09
HOUSESITE VALUE	200,100
HOUSESITE EDUCATION TAX	
HOUSESITE MUNICIPAL TAX	361.18
HOUSESITE TOTAL TAX	361.18
FOR INCOME TAX PURPOSE	ES

	ASSESSED VA	LUE									
REAL		220,200									
TOTAL TAXABL	E VALUE	220,200									
GRAND LIST V	ALUES	2,202.00									
	MUNICIPAL T							N TAXES			
TAX RATE NAME	TAX RATE	x GRAND LIST =	TAXI	S TAX	RATE NAME	TAX	RATE	x GRANI	D LIST	=	TAXES
					tax rate c	se side for alculation					
				1	Payments 08/15/2023	EDUCATIC	N STA	TE PAYM	ENT		
				2	/ /	м	unici	AX SUM			
	TOTAL MUN	ICIPAL TAX	397.		/ /			AL TAX		3	97.46
1	MUNICIPAL STA	TE PAYMENT		4	/ /	TOTAL SI					
l	MUNICIPAL N	ET TAX DUE				TOTAL	NET T	AX DUE			

DETACH THE STUB BELOW AND RETURN WITH YOUR PAYMENT

PAYMENT DUE	TAX YEAR						
08/15/2023	2023						
OWNER NAME							
SMITH FAMILY REV TRUST	SMITH FAMILY REV TRUST						
PARCEL ID							
405-065-							
AMOUNT							
DUE							
AMOUNT							
PAID							

PAYABLE TO: MAIL TO:		VILLZ JC		X 603		NSON			
TAX I			802-63	5-261	1				
PARCEL ID	BILL DATE	TAX YEAR							
429-010.	09/20/2023	2023							
Description: OWNER \$	AY HILL/CRABTR 7.21 ACRES MITH GORDON 87 CLAY HILL H OHNSON VT 056	RD				#336-104	CRES		:104 7.21
	ASSESSED VALU				\square	FOR INC	COME TAX	PURPOSES	$ \longrightarrow $
REAL	ASSESSED VALU	- 39,800							
TOTAL TAXABLI	- P	39,800							
GRAND LIST VA	LUES	398.00							
TAX RATE NAME	MUNICIPAL TAXE TAX RATE x		TAXES	TAX RATE	NAME		CATION TAX	ES AND LIST =	TAXES
VILL TAX	0.1805	x398.00=	71.84	S: ta Payme 1 08/ 2 3	ee revers x rate c	se side for eq alculation in EDUCATION	ducation formation. STATE PA TAX S	YMENT UMMARY + Education	
	TOTAL MUNICI		71.84			TOTAL STAT			/1.04
M	UNICIPAL STATE MUNICIPAL NET			4	/ /		ET TAX DU		
		I THE STUB BE	LOW AND RE	TURN WIT	H YOUR	PAYMENT			

PAYMENT DUE	TAX YEAR
08/15/2023	2023
OWNER NAME	-
SMITH GORDON	
PARCEL ID	
429-010-	
AMOUNT	
DUE	
AMOUNT	
PAID	

PAYABLE T MAIL T	0:		VILI ت		BOX	603		NSON	1		
TAX	BIL			802-	635-	-261	1				
PARCEL I	D I	BILL DAT	TE TAX YEAR	<u>.</u>							
615-043.	09	9/20/20:	23 2023]							
Location:	69 PARK	ST LOT	11				\bigcap				
Description	n: MH 19	94 FAIF	RMONT				SPAN	# 336-10	4-119	35 SCL CO	DE:104
OWNER	SMITH 69 PAR										
	JOHNSO	N VT O	5656								
								FOR I	NCOME	TAX PURPOSES	5
	ASSES	SED VAL	UE								
REAL			23,200)							
TOTAL TAXA	BLE VALU	JE	23,200)							
GRAND LIST	VALUES		232.0	0							
		ICIPAL TA							DUCATIO		
TAX RATE NAME	TA		x GRAND LIST =	TAX		X RATE	NAME	TAX	K RATE	x GRAND LIST =	TAXES
VILL TAX		0.1805	x232.00=	4.	1.88	ta Payme	ents 15/2023		informat DN STAT T funici	ion. E PAYMENT AX SUMMARY pal + Educat.	ion
	TOT	TAL MUNI	CIPAL TAX	41	.88		/ /		-	L TAX	41.88
	MUNICIE	PAL STAT	E PAYMENT		4		/ /	TOTAL ST			
l	MUNIC		I TAX DUE						NET TA	X DUE	J
		DETA	CH THE STUB I	BELOW AND	RETU	RN WIT	H YOUR	PAYMENT			

PAYMENT DUE	TAX YEAR
08/15/2023	2023
OWNER NAME	•
SMITH KYLE	
PARCEL ID	
615-043-	
AMOUNT	
DUE	
AMOUNT	
PAID	

MAIL 10:		JOI		X 003 VT 05656	;	
TAX BI	$\mathbf{L}\mathbf{L}$			F 0(11		
		·	802-63	5-2611		
PARCEL ID	BILL DATE					
604-089.	09/20/2023	2023				
Location: 390 G	OULD HILL				HOUSESITE TAX INFO	ORMATION
Description: 12	.12 AC & DW	L		SPA	AN #336-104-11053	SCL CODE: 104
				-	TAL PARCEL ACRES	12.12
	TH P STEPHEN TH MARY JEAN	I – LIFE ESTA I	ATE		JSESITE VALUE JSESITE EDUCATION TAX	183,400
	GOULD HILL	4			JSESITE MUNICIPAL TAX	331.04
	NSON VT 056	56		HOU	JSESITE TOTAL TAX	331.04
					FOR INCOME TAX P	JRPOSES
AS	SESSED VALUE	5				
REAL		203,100				
TOTAL TAXABLE \	/ALUE	203,100				
GRAND LIST VALU	JES	2,031.00				
	MUNICIPAL TAXE		•		EDUCATION TAXES	
TAX RATE NAME	TAX RATE x (TAXES	TAX RATE NAME	TAX RATE x GRANI	D LIST = TAXES
VILL TAX	0.1805	x2,031.00=	366.60			
					verse side for education e calculation information.	
				Payments		
				1 08/15/202	23 EDUCATION STATE PAYM	ENT
				2 /		
				2 /	/ TAX SUM Municipal +	
			255 55	3 /		366.60
MIN	TOTAL MUNICI ICIPAL STATE		366.60	4 /	TOTAL STATE PAYMENT	
	JNICIPAL NET			· /	TOTAL NET TAX DUE	
	DETACH	THE STUB BEL	OW AND RE	TURN WITH YO	DUR PAYMENT)

VILLAGE OF JOHNSON PO BOX 603

PAYABLE TO: MAIL TO:

PAYMENT D	UE	TAX YEAR						
08/15/2023		2023						
OWNER NAME	WNER NAME							
SMITH P STEPHEN - 1	SMITH P STEPHEN - LIFE ESTATE							
PARCEL ID								
604-089-	604-089-							
AMOUNT								
DUE	DUE							
AMOUNT								
PAID								

PAYABLE TO: MAIL TO:		VILLA JO	PO BO)X (DN	
TAX B			802-63	35-2	2611			
PARCEL ID	BILL DA							
604-240.	09/20/20							
Location: 854	GOULD HILL				\bigcap	HOUS	SESITE TAX INFORMATION	1
Description: 2	.9 AC & DW	L-1.76 AC VILL	AGE		SPA	N # 336	-104-10680 SCL COD	E:104
					тот	TAL PARC	EL ACRES	2.90
OWNER SPI	EER JEFFREY	<u>.</u>						
MC2	AVOY CAITLI	N			лон	JSESITE	EDUCATION TAX	
854	4 GOULD HII	L RD			лон	JSESITE	MUNICIPAL TAX	
JOI	HNSON VT 0	5656			лон	JSESITE	TOTAL TAX	
						FOI	R INCOME TAX PURPOSES	
A	SSESSED VAI	JUE					<u>_</u>	
REAL		132,000						
TOTAL TAXABLE	VALUE	132,000						
GRAND LIST VAL	UES	1,320.00						
	MUNICIPAL TA						EDUCATION TAXES	
TAX RATE NAME		x GRAND LIST =	238.2	_	RATE NAME		TAX RATE x GRAND LIST =	TAXES
VIDDIAA	0.1805	x1,320.00=	230.2		tax rat Payments	e calculat:	for education ion information. NTION STATE PAYMENT	
					08/15/20		TION DIALE FAIMENT	
				2	1	/	TAX SUMMARY Municipal + Education	on
	TOTAL MUNI	CIPAL TAX	238.20	3 5	/	1	TOTAL TAX	238.26
MUI	NICIPAL STAT	E PAYMENT		4	/	/	STATE PAYMENT	
M	MUNICIPAL NE						AL NET TAX DUE	J
	DETA	CH THE STUB BEI	OW AND R	ETURI	N WITH YC	UR PAYME		

PAYMENT DUE	TAX YEAR							
08/15/2023	2023							
OWNER NAME	OWNER NAME							
SPEER JEFFREY								
PARCEL ID								
604-240-								
AMOUNT								
DUE								
AMOUNT								
PAID								

PAYABLE TO: MAIL TO:		ю вох	F JOH 603 T 05656	NSON	
TAX BILL	80	2-635	-2611		
PARCEL ID BILL D	ATE TAX YEAR				
615-039. 09/20/2	023 2023				
Location: 59 PARK ST Description: 1995 CHAMP	ION MH		SPAN	# 336-104-11847 SCL CODE:	104
GEORGE SHAWI 59 Park St	DAN (LIFE ESTATE) 1, MELISSA & NICO 05656	LE		FOR INCOME TAX PURPOSES	
ASSESSED VA	ALUE				
REAL TOTAL TAXABLE VALUE	26,600 26,600				
GRAND LIST VALUES	266.00				
MUNICIPAL		TAXES T		EDUCATION TAXES	TAXES
TAX RATE NAME TAX RATE VILL TAX 0.1805	x GRAND LIST = x266.00=	48.01		TAX RATE x GRAND LIST =	IAAES
		1 2	Payments 08/15/2023	EDUCATION STATE PAYMENT TAX SUMMARY	
MUNICIPAL STA MUNICIPAL N		48.01 4	/ / / /	Municipal + Education TOTAL TAX TOTAL STATE PAYMENT TOTAL NET TAX DUE	48.01

PAYMENT DUE	TAX YEAR							
08/15/2023	2023							
OWNER NAME	IR NAME							
ST PIERRE JOAN (LIFE ESTATE)								
PARCEL ID								
615-039-								
AMOUNT								
DUE								
AMOUNT								
PAID								

MAIL TO:

VILLAGE OF JOHNSON PO BOX 603

JOHNSON VT 05656

TAX BILL

802-635-2611

PARCEL ID	BILL DATE	TAX	YEAR
212-005.	09/20/2023	2023	

Location: 13 LOG CABIN LN Description: 0.48 AC & DUPLEX

OWNER STEELE PATRICK D PO BOX 130 JOHNSON VT 05656

HOUSESITE TAX INFORMATION	
SPAN # 336-104-10948 SCL CODE: 104	
TOTAL PARCEL ACRES 0.48	
HOUSESITE VALUE 92,200	
HOUSESITE EDUCATION TAX	
HOUSESITE MUNICIPAL TAX 166.42	
HOUSESITE TOTAL TAX 166.42	
FOR INCOME TAX PURPOSES	

	ASSESSED VA	LUE					
REAL		144,500					
TOTAL	TAXABLE VALUE	144,500					
GRAND	LIST VALUES	1,445.00					
	1001101511						
1	MUNICIPAL 1	TAXES			EDUCATIO	ON TAXES	
TAX RATE		x GRAND LIST =	TAX	ES TAX RATE NAME	EDUCATIC TAX RATE	x GRAND LIST =	TAXES
TAX RATE		x GRAND LIST =		ES TAX RATE NAME			TAXES
	E NAME TAX RATE	x GRAND LIST =					TAXES
	E NAME TAX RATE	x GRAND LIST =		.82 See rever		x GRAND LIST =	TAXES

	2 / /	TAX SUMMARY	
		Municipal + Education	
TOTAL MUNICIPAL TAX 260.82	3 / /	TOTAL TAX	260.82
MUNICIPAL STATE PAYMENT	4 / /	TOTAL STATE PAYMENT	
MUNICIPAL NET TAX DUE	, ,	TOTAL NET TAX DUE	

DETACH THE STUB BELOW AND RETURN WITH YOUR PAYMENT

PAYMENT DUE	TAX YEAR						
08/15/2023	2023						
OWNER NAME	•						
STEELE PATRICK D							
PARCEL ID							
212-005-							
AMOUNT							
DUE							
AMOUNT	AMOUNT						
PAID							

PAYABLE	TO:	

MAIL TO:

VILLAGE OF JOHNSON PO BOX 603

JOHNSON VT 05656

TAX BILL

802-635-2611

PARCEL ID	BILL DATE	TAX	YEAR
600-134.	09/20/2023	2023	J

Location: 290 LOWER MAIN W Description: 1 AC & DWL & 1 APT

OWNER STEFANSKI GREGORY & JENNIFER 290 LOWER MAIN W JOHNSON VT 05656

HOUSESITE TAX INFORMATION	
SPAN # 336-104-10703 SCL CODE: 104	
TOTAL PARCEL ACRES 1.00	
HOUSESITE VALUE 234,700	
HOUSESITE EDUCATION TAX	
HOUSESITE MUNICIPAL TAX 423.63	
HOUSESITE TOTAL TAX 423.63	
FOR INCOME TAX PURPOSES	

\bigcap	ASSESSED VA	LUE								
REAL		234,700								
	TAXABLE VALUE	234,700								
GRAND .	LIST VALUES	2,347.00								
TAX RATE	MUNICIPAL T. NAME TAX RATE	AXES x GRAND LIST =	TAXE	ES TAX	RATE NAME		DUCATIO K RATE	N TAXES x GRAND	LIST =	TAXES
VILL TAX	0.1805	x2,347.00=	423	1	See revers tax rate ca Payments 08/15/2023]	informat	re payme		
	TOTAL MINI	CITDAT MAY	423.	2	/ /	. 1	lunici	AX SUMM pal + E L TAX	ARY ducation	423.63
	TOTAL MUNI MUNICIPAL STAT		423.	4		TOTAL ST	ATE PA	AYMENT		
	MUNICIPAL NE				/ /	TOTAL	NET TA	AX DUE		

DETACH THE STUB BELOW AND RETURN WITH YOUR PAYMENT

	PAYMENT DUE	TAX YEAR						
0	08/15/2023	2023						
OWNER NZ	AME							
STEFANS	STEFANSKI GREGORY & JENNIFER							
PARCEL 1	ID							
600-134	-							
AMOUNT								
DUE	DUE							
AMOUNT	AMOUNT							
PAID								

PAYABLE MAIL			JC VILL	AGE PO E DHNSON	BOX 6	03	NSON		
				802-6	35-2	611			
PARCEL	ID	BILL DATE	TAX YEAR)					
600-140.		09/20/2023	3 2023						
Location:	320 LO	WER MAIN W							
Descripti	on: 0.2	6 AC & 3 A	PT BLDG			SPAN	# 336-104-112	71 SCL COL	DE:104
						TOTAI	DARCEL ACRES	S	0.26
OWNER	STEFA	NSKI GREG	ORY S						
		NSKI JENN							
		LOWER MAIN							
	JOHNS	SON VT 05	656						
	2.00						FOR INCOME	TAX PURPOSES	
	ASSI	ESSED VALU					I		
REAL			144,700						
TOTAL TAX	ART	-	144,700	.					
GRAND LIS			1,447.00						
$ \ge $		JNICIPAL TAXE	-	I			EDUCATIO	ON TAXES	$ \longrightarrow $
TAX RATE NAM	E	TAX RATE x	GRAND LIST =	TAXE	S TAX F	RATE NAME	TAX RATE	x GRAND LIST =	TAXES
VILL TAX		0.1805	x1,447.00=	261	.18				
						See rever	se side for educat	ion	
						tax rate c	alculation informa	tion.	
					P	ayments	Т		
					1	08/15/2023	EDUCATION STA	TE PAYMENT	
					2	/ /		AX SUMMARY	
					3	/ /		pal + Educati	
	Т	OTAL MUNICI	PAL TAX	261.		, ,	-	AL TAX	261.18
		IPAL STATE			4	/ /	TOTAL STATE P		
	MUN	ICIPAL NET					TOTAL NET T.	AX DUE]
		DETACI	H THE STUB BE	LOW AND	RETURN	WITH YOUR	PAYMENT		

PAYMENT DUE	TAX YEAR					
08/15/2023	2023					
OWNER NAME	÷					
STEFANSKI GREGORY S						
PARCEL ID						
600-140-						
AMOUNT						
DUE						
AMOUNT						
PAID						

PAYABLE T MAIL T	0:		JC VILL	AGE PO BO DHNSON	X	603		NSON
TAX	BILL			802-63	35-	2611	1	
PARCEL I	D BIL	L DATE	TAX YEAR	١				
581-005.	09/2	0/2023	2023)				
Location: 2 Description OWNER		& DWL						# 336-104-11321 SCL CODE: 104 L PARCEL ACRES 0.63
OWNER	27 STILL							
	JOHNSON V	VT 0565	56					
								FOR INCOME TAX PURPOSES
	ASSESSE	D VALUE						
REAL			175,000					
TOTAL TAXA	BLE VALUE		175,000	-				
GRAND LIST	VALUES		1,750.00					
TAX RATE NAME		PAL TAXES RATE x GI	RAND LIST =	TAXES	TAX	RATE	NAME	EDUCATION TAXES TAX RATE x GRAND LIST = TAXES
VILL TAX	0	.1805	x1,750.00=	315.8	8			rse side for education calculation information.
						Payme	nts	7
					1	08/1	L5/2023	EDUCATION STATE PAYMENT
					2		/ /	TAX SUMMARY Municipal + Education
	TOTAL	MUNICIP	PAL TAX	315.8	3 3		/ /	TOTAL TAX 315.88
	MUNICIPAL				4		/ /	TOTAL STATE PAYMENT
	MUNICIP	AL NET T.				NT 147-1-149-		TOTAL NET TAX DUE
		DETACH	THE STUB BE	HOW AND R	LIUR	N WLT	H YOUR	FAIMENI

PAYMENT DUE	TAX YEAR
08/15/2023	2023
OWNER NAME	-
STOWE BRIAN W	
PARCEL ID	
581-005-	
AMOUNT	
DUE	
AMOUNT	
PAID	

MAIL	<i>TO:</i>			тс	PO			503 0565	6					
TAX	BI	LL			802-				0					
PARCEL	ID	BILL DA	TE TAX	YEAR										
200-175.		09/20/20	23 2023											
Location: Descripti			-							# 336-10 PARCEL	04-10974 ACRES	sc:	l Code	:104 0.35
OWNER	EQUIT 140 H	IVAN TIMO IY TRUST HOAG RD SON VT (COMPANY	CUSTO	DDIAN :	FBO				FOR I	NCOME I	'AX PURI	POSES	
	ASSI	ESSED VA	LUE											
REAL			99	900										
TOTAL TAX	ABLE VA	LUE	99	,900										
GRAND LIS	ST VALUE	S	99	9.00										
TAX RATE NAM		UNICIPAL TA TAX RATE	AXES X GRAND LI	IST =	TA	XES	TAX	RATE NAI	ME		DUCATION X RATE x		IST =	TAXES
VILL TAX		0.1805	x999	.00=	18	80.32	1		ate ca	alculation	education informatio ON STATE	n.		

PAYABLE TO:

2 TAX SUMMARY / / Municipal + Education 3 / / TOTAL TAX 180.32 180.32 TOTAL MUNICIPAL TAX TOTAL STATE PAYMENT MUNICIPAL STATE PAYMENT 4 TOTAL NET TAX DUE MUNICIPAL NET TAX DUE

DETACH THE STUB BELOW AND RETURN WITH YOUR PAYMENT

PAYMENT DUE	TAX YEAR
08/15/2023	2023
OWNER NAME	•
SULLIVAN TIMOTHY IRA	
PARCEL ID	
200-175-	
AMOUNT	
DUE	
AMOUNT	
PAID	

MALL IU:		JO	PO BO HNSON				
TAX BI	\mathbf{LL}				-		
			802-63	5-261	1		
PARCEL ID	BILL DATE	TAX YEAR					
410-110.	09/20/2023	2023					
Location: 276 SC	CHOOL ST				\bigcap	HOUSESITE TAX INFO	ORMATION
Description: 0.9	95 AC & DWL				SPAN	# 336-104-10063	SCL CODE:104
					-	PARCEL ACRES	0.95
	-	- LIFE ESTA	ATE			SITE VALUE	152,400
	SCHOOL ST					SITE MUNICIPAL TAX	275.08
	ISON VT 056	56				SITE TOTAL TAX	275.08
						FOR INCOME TAX PU	
ASS	SESSED VALUE						
REAL		152,400					
TOTAL TAXABLE V		152,400					
GRAND LIST VALU		1,524.00					
	MUNICIPAL TAXES	5	I			EDUCATION TAXES	
TAX RATE NAME	TAX RATE x C		TAXES	TAX RATE	NAME	TAX RATE x GRANI	D LIST = TAXES
VILL TAX	0.1805	x1,524.00=	275.08				
						se side for education	
						alculation information.	
				ta	ux rate ca		
				ta Payme	ux rate ca		ENT
				ta Payme 1 08/	ents 15/2023	EDUCATION STATE PAYM	
				ta Payme	ax rate ca	alculation information. EDUCATION STATE PAYMI TAX SUM	MARY
				ta Payme 1 08/	ents 15/2023	alculation information. EDUCATION STATE PAYMI TAX SUM Municipal + 1	MARY Education
	TOTAL MUNICI		275.08	ta Payme 1 08/ 2 3	ents 15/2023 / / / /	alculation information. EDUCATION STATE PAYMI TAX SUM Municipal + 1 TOTAL TAX	MARY
MUNI	TOTAL MUNICI CIPAL STATE I NICIPAL NET I	PAYMENT	275.08	ta Payme 1 08/ 2	ents 15/2023 / /	alculation information. EDUCATION STATE PAYMI TAX SUM Municipal + 1	MARY Education

VILLAGE OF JOHNSON PO BOX 603

PAYABLE TO: MAIL TO:

PAYMENT DUE	TAX YEAR					
08/15/2023	2023					
OWNER NAME						
SWEETSER ROBERT - LIFE ESTATE						
PARCEL ID						
410-110-						
AMOUNT						
DUE						
AMOUNT						
PAID						

PAYABLE TO MAIL TO TAX			PO BO JOHNSON 802-63	OX 60 VT ()3)5656	NSON	
PARCEL II	D BILL	DATE TAX YEA	R				
520-015.	09/20,	2023 2023					
Location: 1 Description OWNER		: DWL NNETTE M ROAD WEST				#336-104-10609 PARCEL ACRES	SCL CODE:104 0.47
	JOHNSON VI	05656					
						FOR INCOME TAX	I PURPOSES
	ASSESSED	VALUE					
REAL		172,80	0				
TOTAL TAXAB	BLE VALUE	172,80	0				
GRAND LIST	VALUES	1,728.0	0				
	MUNICIPA		•			EDUCATION TA	
TAX RATE NAME	TAX RA1 0.18	YE x GRAND LIST 05 x1,728.00=	= TAXES 311.9		ATE NAME	TAX RATE x G	RAND LIST = TAXES
						se side for education alculation information.	
				Ра 1	o8/15/2023	EDUCATION STATE P.	AYMENT
				2	/ /	Municipal	SUMMARY + Education
	-	UNICIPAL TAX	311.9		/ /	TOTAL TA	
		TATE PAYMENT		4	/ /	TOTAL STATE PAYME TOTAL NET TAX D	
		NET TAX DUE DETACH THE STUB	BELOW AND B				

PAYMENT DUE	TAX YEAR
08/15/2023	2023
OWNER NAME	
TAYLOR JEANNETTE M	
PARCEL ID	
520-015-	
AMOUNT	
DUE	
AMOUNT	
PAID	

		JC	HNSON	VT 0565	56			
TAX BI	للمل		802-63	5-2611				
PARCEL ID	BILL DATE	TAX YEAR						
500-090.	09/20/2023	2023						
Location: 136 R Description: 0.1						336-104-10847 PARCEL ACRES		104 .14
OF V 770	EPHONE OPERA VERMONT LLC ELM ST CHESTER NH (īΥ			FOR INCOME TAX	URPOSES	
ASS	SESSED VALUE							
REAL		155,000						
TOTAL TAXABLE V	ALUE —	155,000						
GRAND LIST VALU	ES	1,550.00						
	MUNICIPAL TAXES		· · · ·			EDUCATION TAX		
TAX RATE NAME	TAX RATE x G	RAND LIST = x1,550.00=	TAXES 279.78			TAX RATE x G	RAND LIST =	TAXES
				tax r	ate cal	e side for education culation information.		
				Payments 1 08/15/		EDUCATION STATE PA	AYMENT	
				3	/ /		SUMMARY + Education	279.78
MUNI	TOTAL MUNICIP CIPAL STATE P NICIPAL NET T	AYMENT	279.78		/ /	TOTAL STATE PAYMEN TOTAL NET TAX DU	лТ	_,,,,,,
		THE STUB BE	LOW AND RE	TURN WITH	YOUR			

VILLAGE OF JOHNSON PO BOX 603

PAYABLE TO: MAIL TO:

PAYMENT DUE	TAX YEAR					
08/15/2023	2023					
OWNER NAME						
TELEPHONE OPERATING COMPANY						
PARCEL ID						
500-090-						
AMOUNT						
DUE						
AMOUNT						
PAID						

PAYABLE TO: MAIL TO: TAX BI		VILLZ JC	AGE PO BO DHNSON	OX 60	3	NSON	
IAA DI.			802-63	35-26	11		
PARCEL ID	BILL DATE	TAX YEAR					
410-010.	09/20/2023	2023					
Location: 14 SCH Description: AC						# 336-104-10801 PARCEL ACRES	SCL CODE:104 0.69
PO BO	AGRAMMATON I DX 464		C				
WINO	OSKI VT 054	404				FOR INCOME TAX	PURPOSES
ASS	ESSED VALUE						
REAL		757,200					
TOTAL TAXABLE VA	LUE	757,200					
GRAND LIST VALUE	S	7,572.00					
TAX RATE NAME	UNICIPAL TAXES TAX RATE x G		TAXES	TAX RA	TE NAME	EDUCATION TAX TAX RATE \times GF	
VILL TAX	0.1805	x7,572.00=	1,366.7	5			
						se side for education alculation information.	
					ments 08/15/2023	EDUCATION STATE PA	YMENT
				2	/ /		UMMARY + Education
2	OTAL MUNICIP	AL TAX	1,366.7	3 5	/ /	TOTAL TA	-
	CIPAL STATE P ICIPAL NET T			4	/ /	TOTAL STATE PAYMEN TOTAL NET TAX DU	
Mon		THE STUB BE	LOW AND R	ETURN W	ITH YOUR		

PAYMENT DUE	TAX YEAR					
08/15/2023	2023					
OWNER NAME	·					
TETRAGRAMMATON HOLDINGS LLC						
PARCEL ID						
410-010-						
AMOUNT						
DUE						
AMOUNT						
PAID						

PAYABLE	TO:	

MAIL TO:

VILLAGE OF JOHNSON PO BOX 603

JOHNSON VT 05656

TAX BILL

802-635-2611

PARCEL ID	BILL DATE	TAX	YEAR
600-046.	09/20/2023	2023	

Location: 46 LOWER MAIN W Description: 0.28 AC & DWL

OWNER THE JENNA TATRO MEMORIAL FUND INC 1159 FOOTE BROOK RD JOHNSON VT 05656

SPAN # 336-104-10052 SCL CODE: 104 TOTAL PARCEL ACRES

0.28

FOR INCOME TAX PURPOSES

	ASSES	SED VA	LUE									
REAL			154,100									
TOTAL	TAXABLE VALU	JE	154,100									
GRAND :	LIST VALUES		1,541.00									
	MUN	ICIPAL I	AXES						EDUCATIO	ON TAXES		
TAX RATE	NAME TA	X RATE	x GRAND LIST =	TAX	XES	TAX	RATE NAME		TAX RATE	x GRANI) LIST =	TAXES
VILL TAX		0.1805	x1,541.00=	27	78.15]		alculati	for educat on informa	tion.		
						1	08/15/2023	EDUCA	TION STA	TE PAYM	ENT	
						2	/ /			TAX SUM	MARY Educatio	n
	-		ICIPAL TAX	278	8.15	3	/ /	TOTAL	TOTA STATE P	AL TAX AYMENT		278.15
			TE PAYMENT			4	/ /					
l	MUNIC	IPAL N	ET TAX DUE			_		TOT	AL NET T	AX DUE		
		DIR	ACH THE STUB BE			TTTT	WERE VOLU		NTTT .			

PAYMENT DUE	TAX YEAR
08/15/2023	2023
OWNER NAME	•
THE JENNA TATRO MEMORIAL FUND INC	
PARCEL ID	
600-046-	
AMOUNT	
DUE	
AMOUNT	
PAID	

MAIL TO:

VILLAGE OF JOHNSON PO BOX 603

JOHNSON VT 05656

802-635-2611

TAX BILL

PARCEL :	ID	BILL	DATE	TAX	YEAR
581-010.		09/20,	/2023	2023	
Location:	28 STT	I.I. RD			

Description: 0.73 AC & DWL

OWNER THOMAS NICOLE D PO BOX 665 JOHNSON VT 05656

HOUSESITE TAX INFORMATION	N
SPAN # 336-104-11341 SCL COD	E:104
TOTAL PARCEL ACRES	0.73
HOUSESITE VALUE 1	78,400
HOUSESITE EDUCATION TAX	
HOUSESITE MUNICIPAL TAX	322.01
HOUSESITE TOTAL TAX	322.01
FOR INCOME TAX PURPOSES	

TOTAL TAX

TOTAL STATE PAYMENT

TOTAL NET TAX DUE

323.10

\bigcap	1	ASSESSED VA	LUE							
REAL			179,000							
	TAXABLE		179,000							
GRAND	LISI VA									
TAX RATE	NAME	MUNICIPAL : TAX RATE	TAXES x GRAND LIST =	ТА	XES	тах	RATE NAME		DUCATION TAXES X RATE x GRAND LIST =	TAXES
VILL TAX		0.1805			23.10			rse side for		
					-				information.	
						1	08/15/2023	EDUCATI	ON STATE PAYMENT	
						2	/ /	1	TAX SUMMARY Municipal + Educati	on
<u> </u>						3	/ /	_	TOTAL TAY	323 10

DETACH THE STUB BELOW AND RETURN WITH YOUR PAYMENT

323.10

VILLAGE OF JOHNSON

TOTAL MUNICIPAL TAX

MUNICIPAL STATE PAYMENT MUNICIPAL NET TAX DUE

PAYMENT DUE	TAX YEAR
08/15/2023	2023
OWNER NAME	÷
THOMAS NICOLE D	
PARCEL ID	
581-010-	
AMOUNT	
DUE	
AMOUNT	
PAID	

PAYABLE TO: MAIL TO: TAX B	ILL		AGE PO BO PHNSON 802-63	OX 6 VT	03 05656	NSON	
PARCEL ID	BILL DATE		002 0.		•==		
131-100.	09/20/2023						
Location: 210 Description:		H			SPAN	HOUSESITE TAX INF # 336-104-11824	ORMATION SCL CODE:104
B] 21	IOMES KAYLA M ILLADO JOSHUA .0 KATY WIN RI DHNSON VT 056)			HOUSE HOUSE	ESITE VALUE ESITE EDUCATION TAX ESITE MUNICIPAL TAX ESITE TOTAL TAX FOR INCOME TAX P	7,800 14.08 14.08 URPOSES
	ASSESSED VALUE	5				1 011 11100112 1111 1	
REAL	_	7,800					
TOTAL TAXABLE	-	7,800					
GRAND LIST VA	-	78.00					
TAX RATE NAME	MUNICIPAL TAXE TAX RATE x 0 0.1805		TAXES		ATE NAME	EDUCATION TAXES TAX RATE x GRAN	D LIST = TAXES
						se side for education valculation information.	
				1	08/15/2023	EDUCATION STATE PAYM	
	TOTAL MUNICI INICIPAL STATE MUNICIPAL NET	PAYMENT	14.0	4		TAX SUM Municipal + TOTAL TAX TOTAL STATE PAYMENT TOTAL NET TAX DUE	

PAYMENT DUE	TAX YEAR							
08/15/2023	08/15/2023 2023							
OWNER NAME	•							
THOMES KAYLA M								
PARCEL ID								
131-100-								
AMOUNT								
DUE								
AMOUNT								
PAID								

VILLAGE OF JOHNSON PAYABLE TO: PO BOX 603 MAIL TO: JOHNSON VT 05656 TAX BILL 802-635-2611 PARCEL ID BILL DATE | TAX YEAR 09/20/2023 2023 135-049. Location: 49 CURRIER DR HOUSESITE TAX INFORMATION Description: 1 AC & DWL-.8 AC VILLAGE SPAN # 336-104-11116 SCL CODE: 104 1.00 TOTAL PARCEL ACRES TILLOTSON CHRISTOPHER OWNER HOUSESITE EDUCATION TAX 49 CURRIER DR JOHNSON VT 05656 HOUSESITE MUNICIPAL TAX HOUSESITE TOTAL TAX FOR INCOME TAX PURPOSES ASSESSED VALUE REAL 175,100 175,100 TOTAL TAXABLE VALUE

GRAND LIST VALUES 1,751.00 MUNICIPAL TAXES EDUCATION TAXES TAX RATE x GRAND LIST = TAX RATE NAME TAXES TAX RATE NAME TAX RATE x GRAND LIST = TAXES VILL TAX x1,751.00= 316.06 0.1805 See reverse side for education tax rate calculation information. Payments EDUCATION STATE PAYMENT 08/15/2023 1 2 TAX SUMMARY 1 1 Municipal + Education 3 1 / TOTAL TAX 316.06 TOTAL MUNICIPAL TAX 316.06 TOTAL STATE PAYMENT MUNICIPAL STATE PAYMENT MUNICIPAL NET TAX DUE TOTAL NET TAX DUE DETACH THE STUB BELOW AND RETURN WITH YOUR PAYMENT

PAYMENT DUE	TAX YEAR
08/15/2023	2023
OWNER NAME	•
TILLOTSON CHRISTOPHER	
PARCEL ID	
135-049-	
AMOUNT	
DUE	
AMOUNT	
PAID	

MALL I	0.		JC	HNSON			56				
TAX	BI:	ЦL		802-6	35-	2611					
PARCEL I	D	BILL DATE	TAX YEAR	002 (2011					
519-049.		09/20/2023									
Location: ! Description		I TER ST 5 BIRCHFIEI	D SKYLINE	МН			SPAN		SITE TAX INFORM 04-11799 SC	MATION L CODE:1	04
OWNER	53 CI	ON CHRISTOP ENTER ST SON VT 056					HOUSE HOUSE	SITE MU	LUE WCATION TAX NICIPAL TAX YTAL TAX		.50
									INCOME TAX PUR		. 50
	ASS	ESSED VALUE									
		_									
GRAND LIST			24,100								
TAX RATE NAME	М	JNICIPAL TAXES		TAXE	S TAX	RATE N	IAME		L DUCATION TAXES X RATE x GRAND L	IST =	TAXES
/ILL TAX		0.1805	x241.00=	43	.50						
									r education information.		
					1	Paymen 08/15	ts 5/2023	EDUCATI	ON STATE PAYMEN	г	
					2		/ /		TAX SUMMA Municipal + Ed TOTAL TAX		43.50
		OTAL MUNICI IPAL STATE 1		43.	3 50		/ /	-	Municipal + Ed		43.50
	MUNIC		PAYMENT	43.	3		/ /	TOTAL S	Municipal + Ed TOTAL TAX		43.50

VILLAGE OF JOHNSON PO BOX 603

PAYABLE TO: MAIL TO:

PAYMENT DUE	TAX YEAR							
08/15/2023	2023							
OWNER NAME								
TILTON CHRISTOPHER L								
PARCEL ID	PARCEL ID							
619-049-	619-049-							
AMOUNT								
DUE								
AMOUNT								
PAID								

PAYABLE TO: MAIL TO: TAX BI	1.1.		PO BO HNSON	OX 6 VT	03 05656	NSON		
			802-63	35-2	611			
PARCEL ID	BILL DATE	TAX YEAR						
585-028.	09/20/2023	2023						
Location: 58 UP Description: .3		ILL RD				# 336-104-11769 L PARCEL ACRES		104
TIN PO 1	KER ROYCE KER CHRISTIN BOX 9 NSON VT 056		TATE			FOR INCOME TA	X PURPOSES	
AS	SESSED VALUE							
REAL		20,150						
TOTAL TAXABLE V	ALUE	20,150						
GRAND LIST VALU	ES	201.50						
TAX RATE NAME	MUNICIPAL TAXES TAX RATE x G 0.1805		TAXES 36.3	-	ATE NAME	EDUCATION T. TAX RATE x		TAXES
							PAYMENT SUMMARY	
	TOTAL MUNICIP ICIPAL STATE P INICIPAL NET T	AYMENT	36.3	3 7 4	/ /	Municipa TOTAL 1 TOTAL STATE PAYM TOTAL NET TAX 1	ENT	36.37

PAYMENT DUE	TAX YEAR
08/15/2023	2023
OWNER NAME	•
TINKER ROYCE	
PARCEL ID	
585-028-	
AMOUNT	
DUE	
AMOUNT	
PAID	

MAIL TO:

VILLAGE OF JOHNSON PO BOX 603

JOHNSON VT 05656

802-635-2611

TAX BILL

PARCEL ID	BILL DATE	TAX YEAR
85-030.	09/20/2023	2023

Location: 58 UPPER FRENCH HILL RD Description: 1982 MH

OWNER TINKER ROYCE & CHRISTINE WRIGHT CRYSTAL PO BOX 9 JOHNSON VT 05656

> MUNICIPAL STATE PAYMENT MUNICIPAL NET TAX DUE

HOUSESITE TAX INFORMATION	4
SPAN # 336-104-11121 SCL COD	E:104
HOUSESITE VALUE	18,400
HOUSESITE EDUCATION TAX	
HOUSESITE MUNICIPAL TAX	33.21
HOUSESITE TOTAL TAX	33.21
FOR INCOME TAX PURPOSES	

TOTAL STATE PAYMENT

TOTAL NET TAX DUE

\bigcap		ASSESSED VA	LUE						
REAL			18,400						
TOTAL	TAXAI	BLE VALUE	18,400						
GRAND	LIST	VALUES	184.00						
\equiv		MUNICIPAL	TAXES					EDUCATION TAXES	
TAX RATE	E NAME	TAX RATE	x GRAND LIST =	TAXI	ES TAX	RATE	NAME	TAX RATE x GRAND LIST	' = TAXES
VILL TAX		0.1805	x184.00=	33	.21				
								se side for education alculation information.	
						Payme	nts	Т	
					1	08/3	L5/2023	EDUCATION STATE PAYMENT	
					2		/ /	TAX SUMMARY	
		TOTAL MUN	ICIPAL TAX	33.	. 21 3		/ /	Municipal + Educa TOTAL TAX	ation 33.21

DETACH THE STUB BELOW AND RETURN WITH YOUR PAYMENT

PAYMENT DUE	TAX YEAR
08/15/2023	2023
OWNER NAME	
TINKER ROYCE & CHRISTINE	
PARCEL ID	
585-030-	
AMOUNT	
DUE	
AMOUNT	
PAID	

MAIL TO:

VILLAGE OF JOHNSON PO BOX 603

JOHNSON VT 05656

TAX BILL

802-635-2611

PARCEL ID	BILL DATE	TAX YEAR
615-070.	09/20/2023	2023

Location: 116 PARK ST Description: 1977 FESTIVAL MH

OWNER TINKER ROYCE & CHRISTINE PO BOX 9 JOHNSON VT 05656

(HOUSESITE TAX INFORMATION	ſ
SPAN # 336-104-11233 SCL COD	E:104
HOUSESITE VALUE	9,900
HOUSESITE EDUCATION TAX	
HOUSESITE MUNICIPAL TAX	17.87
HOUSESITE TOTAL TAX	17.87
FOR INCOME TAX PURPOSES	

REAL 9,900
TOTAL TAXABLE VALUE 9,900
TOTAL TRABLE VALUE 9,900
GRAND LIST VALUES 99.00
MUNICIPAL TAXES EDUCATION TAXES
TAX RATE NAME TAX RATE x GRAND LIST = TAXES TAX RATE NAME TAX RATE x GRAND LIST = TAXES
VILL TAX 0.1805 x99.00= 17.87
See reverse side for education
tax rate calculation information.
Payments 1 08/15/2022 EDUCATION STATE PAYMENT

	1 08/15/		SIALE PAIMENI	
	2	/ /	TAX SUMMARY	
	3	Mu	nicipal + Education	
TOTAL MUNICIPAL TAX 17.87	5		TOTAL TAX	17.87
MUNICIPAL STATE PAYMENT	4	/ /	TE PAYMENT	
MUNICIPAL NET TAX DUE		TOTAL N	ET TAX DUE	J
DETACH THE STUB BELOW AND RE	TURN WITH	YOUR PAYMENT		

PAYMENT DUE	TAX YEAR
08/15/2023	2023
OWNER NAME	
TINKER ROYCE & CHRISTINE	
PARCEL ID	
615-070-	
AMOUNT	
DUE	
AMOUNT	
PAID	

MAIL TO:

VILLAGE OF JOHNSON PO BOX 603

JOHNSON VT 05656

TAX BILL

802-635-2611

PARCEL ID	BILL DATE	TAX YEAR
200-010.	09/20/2023	2023

Location: 52 VT RTE 100C Description: 0.3 AC & DWL

OWNER TOMLINSON JAMES & LAURA 52 VT RTE 100C JOHNSON VT 05656

(HOUSESITE TAX INFORMATION	1
SPAN # 336-104-11125 SCL COD	E:104
TOTAL PARCEL ACRES	0.30
HOUSESITE VALUE 12	20,000
HOUSESITE EDUCATION TAX	
HOUSESITE MUNICIPAL TAX	216.60
HOUSESITE TOTAL TAX	216.60
FOR INCOME TAX PURPOSES	

(ASSESSED VA	LUE								``````````````````````````````````````
REAL			169,400								
TOTAL	TAXABLE	E VALUE	169,400								
CIRAND	LIST VA	יד וופפ	1,694.00								
GRAND	TPI A		1,094.00								
		MUNICIPAL T	AXES				E	DUCATIO	N TAXES		
TAX RATE	E NAME	TAX RATE	x GRAND LIST =	TAXE	S TAX RATE	NAME	TA	X RATE	x GRAND	LIST =	TAXES
VILL TAX		0.1805	x1,694.00=	305	. 77						
						See revers ax rate ca					

		Payment	s	
	1	08/15/	/2023	EDUCATION STATE PAYMENT
	2		/ /	TAX SUMMARY
				Municipal + Education
	3		/ /	TOTAL TAX 305.77
TOTAL MUNICIPAL TAX 305.77				TOTAL STATE PAYMENT
MUNICIPAL STATE PAYMENT	4		/ /	IOTAL STATE PAIMENT
MUNICIPAL NET TAX DUE				TOTAL NET TAX DUE
DETACH THE STUB BELOW AND RE	TUR	N WITH	YOUR	PAYMENT

PAYMENT DUE	TAX YEAR					
08/15/2023	2023					
OWNER NAME						
TOMLINSON JAMES & LAURA						
PARCEL ID						
200-010-						
AMOUNT						
DUE						
AMOUNT						
PAID						

MAIL TO:

VILLAGE OF JOHNSON PO BOX 603

JOHNSON VT 05656

TAX BILL

802-635-2611

PARCEL ID	BILL DATE	TAX	YEAR
212-010.	09/20/2023	2023	

Location: 14 LOG CABIN LN Description: 0.23 AC & LOG CABIN #1

OWNER TOURANGEAU DANA & CADI 525 WILLIAMSON RD JEFFERSONVILLE VT 05464

SPAN # 336-104-10241 SCL CODE: 104 TOTAL PARCEL ACRES

0.23

FOR INCOME TAX PURPOSES

		ASSESSED VA	LUE								
REAL			73,900								
TOTAL	TAXAB	LE VALUE	73,900								
GRAND	LIST	VALUES	739.00								
		MUNICIPAL T	AXES				R	DUCATTO	N TAXES		
TAX RATE	E NAME	TAX RATE	x GRAND LIST =	TAX	KES	TAX RATE NAME		K RATE	x GRAND	LIST =	TAXES
VILL TAX		0.1805	x739.00=	13	3.39		se side for alculation				
						Payments 1 08/15/2023	EDUCATIO	ON STA	TE PAYME	NT	
						2 / /	ľ	ſunici		IARY Education	
		TOTAL MUNI MUNICIPAL STA MUNICIPAL N		133	3.39	- , ,	TOTAL ST	TATE P	AL TAX AYMENT AX DUE		133.39
l		MONICIPAL N	GI IAA DUE				I				

DETACH THE STUB BELOW AND RETURN WITH YOUR PAYMENT

PAYMENT DUE	TAX YEAR				
08/15/2023	2023				
OWNER NAME	•				
TOURANGEAU DANA & CADI					
PARCEL ID					
212-010-					
AMOUNT					
DUE					
AMOUNT					
PAID					

		JOH	NSON	VT 056	556				
TAX BI		8	02-63	5-2611	1				
PARCEL ID	BILL DATE	TAX YEAR							
206-040.	09/20/2023	2023							
Location: 100 LA					\bigcap	HOUSES	ITE TAX	INFORMATION	
Description: 4.6	58 AC & MH (2.25 AC VIL)				# 336-10		SCL CODE	:104 4.68
OWNER TOURANGEAU KENNETH GAGNER ERIN 100 LAMBERT LN JOHNSON VT 05656					HOUSE HOUSE	PARCEL	JCATION NICIPAL		4.00
JOHN	SON VT 056	56			HOUSE	SITE TO: For t		AX PURPOSES	
ASS	ESSED VALUE					101(1			
REAL		102,130							
TOTAL TAXABLE VA		102,130							
	UNICIPAL TAXES					<u> </u> ।त	DUCATION :	TAXES	
TAX RATE NAME	TAX RATE x G	RAND LIST =	TAXES	TAX RATE	NAME			GRAND LIST =	TAXES
VILL TAX	0.1805	x1,021.30=	184.3	Se tax Paymer	x rate ca	se side for alculation			
				2	/ /			SUMMARY 1 + Education	184.34
MUNI	FOTAL MUNICIP CIPAL STATE F NIC <u>IPAL NET T</u>	AYMENT	184.34	4	/ /		ATE PAYN	IENT	
M01		THE STUB BELC	W AND R	TURN WTT	H YOUR				

VILLAGE OF JOHNSON PO BOX 603

PAYABLE TO: MAIL TO:

PAYMENT DUE	TAX YEAR				
08/15/2023	2023				
OWNER NAME					
TOURANGEAU KENNETH					
PARCEL ID					
206-040-					
AMOUNT					
DUE					
AMOUNT					
PAID					

PAYABLE TO: MAIL TO:

VILLAGE OF JOHNSON PO BOX 603

JOHNSON VT 05656

TAX BILL

802-635-2611

PARCEL ID	BILL DATE	TAX YE	EAR
212-020.	09/20/2023	2023	

Location: 24 LOG CABIN LN Description: 0.22 AC & LOG CABIN #2

OWNER TOURANGEAU MARCEL J JR 24 LOG CABIN LN JOHNSON VT 05656

HOUSESITE TAX INFORMATION	
SPAN # 336-104-10242 SCL CODE: 104	
TOTAL PARCEL ACRES 0.22	
HOUSESITE VALUE 89,700	
HOUSESITE EDUCATION TAX	
HOUSESITE MUNICIPAL TAX 161.91	
HOUSESITE TOTAL TAX 161.91	
FOR INCOME TAX PURPOSES	

TOTAL TAX

TOTAL STATE PAYMENT

TOTAL NET TAX DUE

161.91

		ASSESSED V	ALUE							
REAL			89,700							
		LE VALUE	89,700							
GRAND	пр									
TAX RATE	NAME	MUNICIPAL TAX RATE		та	XES	тах	RATE NAME	2	EDUCATION TAXES TAX RATE x GRAND LIST =	TAXES
VILL TAX		0.180			51.91					
							tax rat		se side for education alculation information.	
						1	Payments 08/15/20	123	EDUCATION STATE PAYMENT	
						2	/	/	TAX SUMMARY Municipal + Education	
L						3	/	/		61 01

DETACH THE STUB BELOW AND RETURN WITH YOUR PAYMENT

161.91

VILLAGE OF JOHNSON

TOTAL MUNICIPAL TAX

MUNICIPAL STATE PAYMENT MUNICIPAL NET TAX DUE

PAYMENT DUE	TAX YEAR				
08/15/2023	2023				
OWNER NAME	•				
TOURANGEAU MARCEL J JR					
PARCEL ID					
212-020-					
AMOUNT					
DUE					
AMOUNT					
PAID					

MAIL TO:

VILLAGE OF JOHNSON PO BOX 603

JOHNSON VT 05656

TAX BILL

802-635-2611

PARCEL ID	BILL DATE	TAX YEAR
604-160.	09/20/2023	2023
l		/

Location: 664 GOULD HILL Description: 0.72 AC & MH-.05 AC VILLAGE

OWNER UNDERWOOD GARY & DEBORAH 664 GOULD HILL JOHNSON VT 05656

HOUSESITE TAX INFORMATION	
SPAN # 336-104-11137 SCL CODE	:104
TOTAL PARCEL ACRES	0.72
HOUSESITE EDUCATION TAX	
HOUSESITE MUNICIPAL TAX	
HOUSESITE TOTAL TAX	
FOR INCOME TAX PURPOSES	

ASSESSED VA	ALUE			
REAL	22,900			
TOTAL TAXABLE VALUE	22,900			
TOTAL TAXABLE VALUE	22,900			
GRAND LIST VALUES	229.00			
MUNICIPAL	TAXES		EDUCATION TAXES	
TAX RATE NAME TAX RATE	x GRAND LIST =	TAXES TAX RATE NAME	TAX RATE x GRAND LIST = T	AXES
VIII TAY 0 1905	x220 00-	/1 22		

VILL TAX	0.1805	x229.00=	41.33							
				See reverse side for education tax rate calculation information.						
				I	Payments					
				1	08/15/2023	EDUCATION STATE PAYMENT				
				2	/ /	TAX SUMMARY				
						Municipal + Education				
	TOTAL MUNICIPAL	TAX	41.33	3	/ /	TOTAL TAX 4	1.33			
	MUNICIPAL STATE PAY	MENT		4	/ /	TOTAL STATE PAYMENT				
	MUNICIPAL NET TAX	DUE				TOTAL NET TAX DUE				
	DETACH TH	E STUB BELO	W AND RE	TURN	WITH YOUR	PAYMENT				

PAYMENT DUE	TAX YEAR
08/15/2023	2023
OWNER NAME	•
UNDERWOOD GARY & DEBORAH	
PARCEL ID	
604-160-	
AMOUNT	
DUE	
AMOUNT	
PAID	

PAYABLE T MAIL T	0:		VILL.	AGE PO BO DHNSON	OX (603		NSON
TAX	BII	L		802-6	35-2	2611	L	
PARCEL I	D	BILL DATE	TAX YEAR)			_	
600-112.		09/20/2023	2023	j				
Location: 1 Description OWNER	n: 1.89 UNION		NK.					# 336-104-11139 SCL CODE:104 L PARCEL ACRES 1.89
			05661					
								FOR INCOME TAX PURPOSES
	ASSE	SSED VALUE	6					
REAL			368,200					
TOTAL TAXA	BLE VA	LUE –	368,200	•				
GRAND LIST	VALUE	5	3,682.00					
TAX RATE NAME		NICIPAL TAXE TAX RATE x (TAXES	ТАХ	RATE	NAME	EDUCATION TAXES TAX RATE x GRAND LIST = TAXES
VILL TAX		0.1805	x3,682.00=	664.6		Se	e rever	rse side for education calculation information.
						cui	i iuce e	
					1	08/1	nts .5/2023	EDUCATION STATE PAYMENT
					2	0072	/ /	TAX SUMMARY
							, ,	Municipal + Education
	T	OTAL MUNICI	PAL TAX	664.6	0 3		/ /	TOTAL TAX 664.60
		IPAL STATE			4		/ /	TOTAL STATE PAYMENT
	MUN	ICIPAL NET						TOTAL NET TAX DUE
		D):HV4(C):	THE STUB BE	HOW AND F	ETURI	N WI11	T YOUR	K FAIMENI

PAYMENT DUE	TAX YEAR
08/15/2023	2023
OWNER NAME	
UNION BANK	
PARCEL ID	
600-112-	
AMOUNT	
DUE	
AMOUNT	
PAID	

PAYABLE MAIL			VILLZ JC	AGE PO E DHNSON	BOX (603		NSON
				802-6	535-2	2611		
PARCEL	ID	BILL DAT	E TAX YEAR					
100-008.		09/20/202	3 2023					
Location:	2 LOWE	R MAIN E				(
Descripti	on: 0.28	8 AC & CO	MMERCIAL BLD	G		5	SPAN :	# 336-104-10427 SCL CODE:104
						1	TOTAL	PARCEL ACRES 0.28
OWNER		UINE PAU						
	-	DOMINGO						
	WOODL	AND HILLS	5 CA 91364					
						l	_	FOR INCOME TAX PURPOSES
	ASSE	ESSED VAL	JE					
REAL			203,400					
TOTAL TAX	ABLE VA	LUE	203,400					
GRAND LIS	T VALUE	S	2,034.00					
=		NICIPAL TAX		•				EDUCATION TAXES
TAX RATE NAM	E		GRAND LIST =	TAXE		RATE NA	AME	TAX RATE x GRAND LIST = TAXES
VILL TAX		0.1805	x2,034.00=	367	.14			
								se side for education alculation information.
						cur	Luce cu	
						Payment		EDUCATION STATE PAYMENT
						08/15	/2023	EDUCATION STATE FAIMENT
					2		/ /	TAX SUMMARY
								Municipal + Education
	т	OTAL MUNIC	IPAL TAX	367.	3 14		/ /	TOTAL TAX 367.14
		IPAL STATE		2071	4		/ /	TOTAL STATE PAYMENT
	MUN	ICIPAL NET	TAX DUE				, ,	TOTAL NET TAX DUE
		DETAC	CH THE STUB BE	LOW AND	RETUR	N WITH	YOUR	PAYMENT

PAYMENT DUE	TAX YEAR
08/15/2023	2023
OWNER NAME	•
VAN DUINE PAUL	
PARCEL ID	
100-008-	
AMOUNT	
DUE	
AMOUNT	
PAID	

PAYABLE MAIL			VILL.	AGE PO DHNSOI	BOX	603		NSON
	ЪТ			802-	635-	2611	L	
PARCEL	ID	BILL DAT	E TAX YEAR)				
100-025.		09/20/202	23 2023					
Location:	31 LOW	ER MAIN E	1				\bigcap	
Descripti	on: 0.1	AC & STC	RE				SPAN	# 336-104-10749 SCL CODE:104
OWNER	37 IN	ONT ACER IDUSTRIAL SVILLE V	PARK DR				TOTAL	L PARCEL ACRES 0.10
								FOR INCOME TAX PURPOSES
	ASSI	SSED VAL	UE					
REAL			213,100					
TOTAL TAX	ABLE VA	LUE	213,100	_				
GRAND LIS	T VALUE	S	2,131.00					
		NICIPAL TA						EDUCATION TAXES
TAX RATE NAM	E		x GRAND LIST =	TAX		RATE :	NAME	TAX RATE x GRAND LIST = TAXES
VILL TAX		0.1805	x2,131.00=	384	1.65	tax Paymer	rate ca nts 5/2023 / /	rse side for education calculation information. EDUCATION STATE PAYMENT TAX SUMMARY Municipal + Education
		OTAL MUNI	ЧТРАТ. ТАХ	384	. 65		/ /	TOTAL TAX 384.65
		IPAL STAT	-	501	4		/ /	TOTAL STATE PAYMENT
	MUN	ICIPAL NET	TAX DUE				, ,	TOTAL NET TAX DUE
		DETA	CH THE STUB BI	LOW AND	RETUR	RN WITH	H YOUR	R PAYMENT

PAYMENT DUE	TAX YEAR
08/15/2023	2023
OWNER NAME	•
VERMONT ACER LLC	
PARCEL ID	
100-025-	
AMOUNT	
DUE	
AMOUNT	
PAID	

MAIL TO:

VILLAGE OF JOHNSON PO BOX 603

JOHNSON VT 05656

TAX BILL

802-635-2611

PARCEL ID	BILL DATE	TAX YEAR
100-060.	09/20/2023	2023

Location: 58 LOWER MAIN E Description: 0.32 AC & LECTURE HALL

OWNER VERMONT STUDIO CENTER INC JOE & EMILY LOWE LECTURE HALL PO BOX 613 JOHNSON VT 05656

SPAN # 336-104-11293 SCL CODE: 104 TOTAL PARCEL ACRES

0.32

FOR INCOME TAX PURPOSES

		ASSESSE	ED VALU	JE											
REAL				241,800											
TOTAL	TAXAI	BLE VALUE		241,800	-										
GRAND	LIST	VALUES		2,418.00											
=		MUNTCI	IPAL TAX	RS						FDUCA		TAXES			
TAX RATE	NAME			GRAND LIST =	TAX	ES T	AX R	ATE NAME		TAX RA		x GRAND	LIST	=	TAXES
VILL TAX		C).1805	x2,418.00=	436	5.45	Ра	See rever: tax rate c ayments 08/15/2023	alculati]	on info	ormati		ENT		
						2		/ /			icip	AX SUMI Dal + 1 L TAX		tion	436.45
		TOTAI	L MUNIC	IPAL TAX	436	.45					-				130.13
		MUNICIPAI	L STATE	PAYMENT		4		/ /	TOTAL	STATE	E PA	YMENT			
		MUNICIE	PAL NET	TAX DUE				, ,	тота	AL NET	TAT	X DUE			
			DETAC	H THE STUB B	ELOW AND	RET	URN	WITH YOUR	PAYME	T					

PAYMENT DUE	TAX YEAR
08/15/2023	2023
OWNER NAME	
VERMONT STUDIO CENTER INC	
PARCEL ID	
100-060-	
AMOUNT	
DUE	
AMOUNT	
PAID	

		JC	HNSON	VT 056	556			
TAX BI			802-63	5-2611	L			
PARCEL ID	BILL DATE	TAX YEAR						
100-075.	09/20/2023	2023						
Location: 113 LO Description: 0.7 OWNER VERMO						# 336-104-11170 PARCEL ACRES		104 0.71
BARBA PO BO	ARA WHITE S DX 613 SON VT 056	TUDIO				FOR INCOME TAX	V PURPOSES	
ASS	ESSED VALUE							$ \longrightarrow $
REAL		233,800						
TOTAL TAXABLE VA		233,800						
	- JNICIPAL TAXES					EDUCATION TA	XES	$ \longrightarrow$
TAX RATE NAME	TAX RATE x G		TAXES 422.01	TAX RATE 1	NAME	TAX RATE x G		TAXES
				tax Paymer	rate ca	se side for education alculation information.	a vmenit	
	OTAL MUNICIP	ΔΙ. ΤΔΥ	422.01	1 08/1 2 3	5/2023	TAX :	SUMMARY + Education	422.01
MUNIC	TIPAL STATE P	AYMENT		4 	/ /	TOTAL STATE PAYME TOTAL NET TAX D		

VILLAGE OF JOHNSON PO BOX 603

PAYABLE TO: MAIL TO:

PAYMENT DUE	TAX YEAR						
08/15/2023	2023						
OWNER NAME							
VERMONT STUDIO CENTER INC							
PARCEL ID							
100-075-							
AMOUNT	IOUNT						
DUE							
AMOUNT	T						
PAID							

PAYABLE MAIL			JC VILL	AGE PO BO DHNSON	DX 6	503		NSON			
				802-63	35-2	2611					
PARCEL	ID	BILL DATE	TAX YEAR								
400-005.		09/20/2023	2023								
Location: Descripti								# 336-104 PARCEL 2		SCL CODE	:104 0.38
OWNER	FIRE PO BO	ONT STUDIO HOUSE STUD OX 613 SON VT 056	IO					FOR IN	COME TAX	PURPOSES	
	ASSI	ESSED VALUE									
REAL	ABLE VA		36,400								
GRAND LIS			364.00								
TAX RATE NAM		JNICIPAL TAXES		TAXES	TAX	RATE NA	ME		JCATION TAX RATE x GR		TAXES
VILL TAX		0.1805	x364.00=	65.7	0						
						tax 1	rate ca	se side for e alculation in			
					1	08/15/		EDUCATION	I STATE PA	YMENT	
					2		/ /	Mu		UMMARY + Education	65.70
		OTAL MUNICIE		65.7	0 4		/ /		TE PAYMEN	Т	05.70
	MUN	ICIPAL NET 1							IET TAX DU	E	
		DETACH	THE STUB BE	LOW AND R	ETURN	WITH	YOUR	PAYMENT			

PAYMENT DUE	TAX YEAR							
08/15/2023	2023							
OWNER NAME								
VERMONT STUDIO CENTER INC	VERMONT STUDIO CENTER INC							
PARCEL ID								
400-005-								
AMOUNT	DUNT							
DUE								
AMOUNT	NT							
PAID]							

PAYABLE TO: MAIL TO: TAX BI	LL		PO BO DHNSON	OF JO DX 603 VT 05650 35-2611		N	
PARCEL ID	BILL DATE	TAX YEAR					
400-020.	09/20/2023						
SCHU		B&(7 IA SE CENTER INC		то	AN # 336-1 TAL PARCEI		SCL CODE:104 1.41
JOHN	ISON VT 056	56			FOR	INCOME TAX H	PURPOSES
ASS	SESSED VALUE						
REAL		2,213,000					
TOTAL TAXABLE V.	ALUE	2,213,000					
GRAND LIST VALU	ES	22,130.00					
TAX RATE NAME	MUNICIPAL TAXES TAX RATE x G		TAXES	TAX RATE NAM		EDUCATION TAXES	
VILL TAX	0.1805	x22,130.00=	3,994.4	See ro tax ra Payments 1 08/15/20 2 /	/		MMARY
MUNI	TOTAL MUNICIF CIPAL STATE F NICIPAL NET T	AYMENT AX DUE	3,994.4		TOTAL	TOTAL TAX STATE PAYMENT NET TAX DUE	3,994.47

PAYMENT DUE	TAX YEAR							
08/15/2023	2023							
OWNER NAME								
VERMONT STUDIO CENTER INC	VERMONT STUDIO CENTER INC							
PARCEL ID								
400-020-								
AMOUNT								
DUE								
AMOUNT								
PAID								

PAYABLE MAIL				JAGE PO B JOHNSON	OX	603		NSON
	DTT			802-6	35-3	2611		
PARCEL	ID	BILL DAT	E TAX YEA	R				
400-040.		09/20/202	23 2023	_				
Location: Descripti			ΊL					# 336-104-10636 SCL CODE:104 PARCEL ACRES 0.32
OWNER	PO BC	X 613	O CENTER IN 5656	1C				
	JOHNS	JON VI U	5050					FOR INCOME TAX PURPOSES
	ASSI	SSED VAL	UE					
REAL			237,10	0				
TOTAL TAX	ABLE VA	LUE	237,10	0				
GRAND LIS	T VALUE	S	2,371.0	0				
TAX RATE NAM		NICIPAL TA TAX RATE :	XES K GRAND LIST :	= TAXE:	s tax	RATE N	AME	EDUCATION TAXES TAX RATE x GRAND LIST = TAXES
VILL TAX		0.1805	x2,371.00=	427.	97	See	revers	se side for education
						tax	rate ca	alculation information.
					1	Payment 08/15		EDUCATION STATE PAYMENT
					2		/ /	TAX SUMMARY Municipal + Education
	MUNIC	OTAL MUNIC IPAL STATI ICIPAL NET	E PAYMENT	427.			/ /	TOTAL TAX 427.97 TOTAL STATE PAYMENT TOTAL NET TAX DUE
			CH THE STUB	BELOW AND	RETUR	N WITH	YOUR	

PAYMENT DUE	TAX YEAR							
08/15/2023	2023							
OWNER NAME	•							
VERMONT STUDIO CENTER INC	VERMONT STUDIO CENTER INC							
PARCEL ID								
400-040-								
AMOUNT								
DUE								
AMOUNT								
PAID								

PAYABLE TO MAIL TO TAX	:	7	JC JC	AGE PO E PHNSON	30X 6	03		NSON	I		
	БТПП			802-6	535-2	611					
PARCEL ID	BILL	DATE 1	TAX YEAR								
405-020.	09/20/	2023 2	023								
Location: 24 Description:	-	DWL PI	EARL HOUS	E & IA	410-00			# 336-10 PARCEL	94-11168 ACRES	SCL CODI	E:104 0.34
:	VERMONT STU PEARL HOUSI PO BOX 613 JOHNSON VT	2	ENTER INC								
	ACCECCED	73 7 777						FOR I	NCOME TAX	C PURPOSES	
REAL	ASSESSED	VALUE	386,400								
TOTAL TAXABI	E VALUE		386,400								
GRAND LIST V			3,864.00								
TAX RATE NAME	MUNICIPAL TAX RAT	TAXES	ND LIST =	I TAXE	S TAX F	RATE N	IAME		DUCATION TA K RATE x G		TAXES
VILL TAX	0.180)5 x	3,864.00=	697	.45				education		
								alculation	information.		
					1	08/19	5/2023	EDUCATIO	ON STATE P.	AYMENT	
					2		/ /	P	funicipal	SUMMARY + Educatio	
	TOTAL MUNICIPAL S' MUNICIPAL S'	TATE PAY	YMENT	697.			/ /		TOTAL TA TATE PAYME NET TAX D	NT	697.45
			N DOE HE STUB BE	LOW AND	RETURN	WITH	YOUR	1		-	

PAYMENT DUE	TAX YEAR							
08/15/2023	2023							
OWNER NAME	•							
VERMONT STUDIO CENTER INC	VERMONT STUDIO CENTER INC							
PARCEL ID								
405-020-								
AMOUNT	NT							
DUE								
AMOUNT	T							
PAID								

MAIL TO:

VILLAGE OF JOHNSON PO BOX 603

JOHNSON VT 05656

TAX BILL

802-635-2611

PARCEL ID	BILL DATE	TAX YEAR
600-020.	09/20/2023	2023

Location: 20 LOWER MAIN W & 31 PEARL ST Description: 0.3 AC, 2 APT BLDG & WRITERS HOUSE

OWNER VERMONT STUDIO CENTER INC MAVERICK STUDIO & DINEYS HOUSE PO BOX 613 JOHNSON VT 05656

SPAN # 336-104-10073 SCL CODE: 104 TOTAL PARCEL ACRES

0.30

FOR INCOME TAX PURPOSES

\bigcap	ASSESSED VA	LUE								
REAL		281,100								
TOTAL TA	XABLE VALUE	281,100								
GRAND LI	ST VALUES	2,811.00								
TAX RATE NA	MUNICIPAL I ME TAX RATE	AXES x GRAND LIST =	TAX	ES TA	X RATE NAME		DUCATIO	N TAXES x GRAND	LIST =	TAXES
VILL TAX	0.1805	x2,811.00=	50	7.39		se side for alculation :				
				1	Payments 08/15/2023	EDUCATIC	N STAT	TE PAYME	NT	
				2		М	lunici	AX SUMM pal + E L TAX	IARY ducation	507.39
	TOTAL MUN MUNICIPAL STA MUNICIPAL N		507	.39	/ /	TOTAL ST	ATE PA	AYMENT		507.39
\square		ACH THE STUB BE								

PAYMENT DUE	TAX YEAR						
08/15/2023	2023						
OWNER NAME							
VERMONT STUDIO CENTER INC							
PARCEL ID							
600-020-							
AMOUNT	T						
DUE							
AMOUNT							
PAID							

		JC	HNSON	VT 056	556				
TAX BI	n n		802-63	5-2611	-				
PARCEL ID	BILL DATE	TAX YEAR							
600-030.	09/20/2023	2023							
Location: 30 LOW Description: 0.2		HURCH				# 336-104-11 . PARCEL ACR			104
CHUR PO BO	ONT STUDIO (CH STUDIO OX 613 SON VT 056					FOR INCOM	ie tax i	PURPOSES	
ASS	ESSED VALUE								
REAL		217,400							
TOTAL TAXABLE VA	LUE	217,400							
GRAND LIST VALUE	S	2,174.00							
M TAX RATE NAME VILL TAX	UNICIPAL TAXES TAX RATE x G 0.1805		TAXES 392.41	TAX RATE I	NAME		ION TAXES E x GRAN	S ND LIST =	TAXES
						se side for educa alculation inform			
				Paymer 1 08/1	n ts 5/2023	EDUCATION ST	ATE PAYI	MENT	
	OTAL MUNICIP	АІ. ТАХ	392.41	2	/ /		TAX SU Cipal + TAL TAX	MMARY Education	392.41
MUNIC	CIPAL STATE F ICIPAL NET T	AYMENT	572.11	4	/ /	TOTAL STATE TOTAL NET			
		THE STUB BE	LOW AND RE	TURN WITH	I YOUR				

VILLAGE OF JOHNSON PO BOX 603

PAYABLE TO: MAIL TO:

PAYMENT DUE	TAX YEAR						
08/15/2023	2023						
OWNER NAME							
VERMONT STUDIO CENTER INC							
PARCEL ID							
600-030-							
AMOUNT							
DUE							
AMOUNT							
PAID							

			JC	HNSON	\mathbf{VT}	05656					
TAX	BII	L		802-6	35-2	611					
PARCEL I	D	BILL DATE	TAX YEAR								
410-042.	C	09/20/2023	2023								
Location: A Description							# 336-1 PARCEI		'1 S	CL CODE:	104).33
OWNER	VERMO PO BO JOHNS						FOR	INCOME	TAX PU	RPOSES	
	ASSE	SSED VALUE									
REAL			10,000								
TOTAL TAXA			10,000								
GRAND LIST			100.00								
TAX RATE NAME		NICIPAL TAXES FAX RATE x G		TAXES	TAX I	RATE NAME		EDUCATION		LIST =	TAXES
VILL TAX		0.1805	x100.00=	18.	E 1 2	See revers tax rate ca Payments 08/15/2023 / /	alculation EDUCATI	ON STAT	ion. E PAYME AX SUMM Dal + E		
	MUNIC	DTAL MUNICIE IPAL STATE E ICIPAL NET I	PAYMENT AX DUE	18.0	4		TOTAL	TATE PA			18.05
		DETACH	THE STUB BE	LOW AND I	RETURN	WITH YOUR	PAYMENI				

VILLAGE OF JOHNSON PO BOX 603

PAYABLE TO: MAIL TO:

PAYMENT DUE	TAX YEAR						
08/15/2023	2023						
OWNER NAME							
VERMONT STUDIO SCHOOL INC							
PARCEL ID							
410-042-							
AMOUNT							
DUE							
AMOUNT							
PAID							

PAYABLE T MAIL T TAX	0:			DAGE PO E JOHNSON 802-6	OX VT	603 056	56	NSON			
				<u> </u>	35-	70T1	-				
PARCEL I	D	BILL DAT	TE TAX YEA	R							
800-900.		09/20/20:	23 2023	J							
Location: Description			5 (UE)				SPAN	# 336 - 104·	-11837	SCL CODE	5:104
OWNER	366 P	NT TRANS INNACLE ND VT 0	RIDGE RD								
								FOR INC	COME TAX	PURPOSES	
	ASSE	SSED VAL	JUE								
REAL TOTAL TAXA	BLE VA	LUE	252,60 252,60	_							
GRAND LIST	VALUES	3	2,526.0	0							
		NICIPAL TA							CATION TAX		
TAX RATE NAME		TAX RATE :	<u>x GRAND LIST :</u> x2,526.00=	= TAXE 455		tax Paymer	e revers rate ca	se side for ea alculation in EDUCATION	ducation formation. STATE PA TAX S	AND LIST = YMENT UMMARY + Educatic	TAXES
	MUNIC	IPAL STAT	CIPAL TAX E PAYMENT T TAX DUE CH THE STUB	455. BELOW AND	4	N WITH	/ / / /	TOTAL STAT	TOTAL TAX	х Т	455.94

PAYMENT DUE	TAX YEAR							
08/15/2023	2023							
OWNER NAME								
VERMONT TRANSCO LLC								
PARCEL ID								
800-900-								
AMOUNT								
DUE								
AMOUNT								
PAID								

PAYABLE T MAIL T	0:		JC JC	AGE PO BO DHNSON	DX 6	503		NSON	
TAX	BTT	ملر		802-63	85-2	2611			
PARCEL I	D	BILL DATE	TAX YEAR						
133-045.		09/20/2023							
Location: '	79 KATY	WIN W				ſ		HOUSESITE TAX INFORMATION	
Description	n: 1988	3 HOLLY PAF	RK MH			S	SPAN :	# 336-104-10326 SCL CODE:104	
OWNER VOLPONE DEANNA 79 W KATY WIN DR					H	IOUSE	ESITE VALUE 18,100 ESITE EDUCATION TAX		
JOHNSON VT 05656			56					ESITE MUNICIPAL TAX 32.6 ESITE TOTAL TAX 32.6 FOR INCOME TAX PURPOSES	
	ASSE	SSED VALUE					-		=
TOTAL TAXA	BLE VA	LUE	18,100						
GRAND LIST	VALUE	5	181.00						
	-	NICIPAL TAXES						EDUCATION TAXES	XES
TAX RATE NAME		TAX RATE X G	x181.00=	<u>TAXES</u> 32.6	7		revers rate ca	TAX RATE x GRAND LIST = TZ rse side for education ralculation information. EDUCATION STATE PAYMENT	LES
	MUNIC	OTAL MUNICIE IPAL STATE I ICIPAL NET 1	PAYMENT	32.6	2 3 7 4		/ /	TAX SUMMARY Municipal + Education TOTAL TAX 32 TOTAL STATE PAYMENT TOTAL NET TAX DUE	2.67

PAYMENT DUE	TAX YEAR							
08/15/2023	2023							
WNER NAME								
VOLPONE DEANNA								
PARCEL ID								
133-045-								
AMOUNT	AMOUNT							
DUE	E							
AMOUNT								
PAID								

MAIL TO:

VILLAGE OF JOHNSON PO BOX 603

JOHNSON VT 05656

TAX BILL

802-635-2611


PARCEL ID	BILL DATE	TAX	YEAR
131-040.	09/20/2023	2023	

Location: 138 KATY WIN RD Description: 2004 REDMAN MH

OWNER VREELAND CRAIG & CAROL PO BOX 143 JOHNSON VT 05656

HOUSESITE TAX INFORMATION	1
SPAN # 336-104-11713 SCL COD	E:104
HOUSESITE VALUE	43,400
HOUSESITE EDUCATION TAX	
HOUSESITE MUNICIPAL TAX	78.34
HOUSESITE TOTAL TAX	78.34
FOR INCOME TAX PURPOSES	

ASSESSED VA	ALUE			
REAL	43,400			
	,			
TOTAL TAXABLE VALUE	43,400			
GRAND LIST VALUES	434.00			
MUNICIPAL	TAXES		EDUCATION TAXES	
TAX RATE NAME TAX RATE	x GRAND LIST =	TAXES TAX RATE NAME	TAX RATE x GRAND LIST =	TAXES
VILL TAX 0.1805	x434.00=	78.34		



DETACH THE STUB BELOW AND RETURN WITH YOUR PAYMENT

PAYMENT DUE	TAX YEAR								
08/15/2023	2023								
OWNER NAME	OWNER NAME								
VREELAND CRAIG & CAROL									
PARCEL ID									
131-040-									
AMOUNT									
DUE									
AMOUNT									
PAID									

PAYABLE TO MAIL TO TAX		L	JC VILLZ		X 603 VT 05	656	NSON		
PARCEL I			TAX YEAR	002-0.))-201	±			
131-050.		BILL DATE 9/20/2023							
Location: 1 Description			MH			SPAN	# 336-104-1118) SCL CODE: 1	L04
OWNER	VREELA PO BOX JOHNSC	-							
							FOR INCOME 7	TAX PURPOSES	
(ASSES	SED VALUE	7,200						
TOTAL TAXA	BLE VAL	UE	7,200						
GRAND LIST	VALUES		72.00						
		ICIPAL TAXES		1			EDUCATION	TAXES	\equiv
TAX RATE NAME	Tž	AX RATE x G	RAND LIST =	TAXES	TAX RATE	NAME	TAX RATE	K GRAND LIST =	TAXES
VILL TAX		0.1805	x72.00=	13.0	ta Payme	ix rate c		on.	
	TO	TAL MUNICIP	AL TAX	13.00	3	/ /	TOTAL	TAX	13.00
		PAL STATE P			4	/ /	TOTAL STATE PAY	MENT	
l	MUNIC	CIPAL NET T	AX DUE	_			TOTAL NET TAX	DUE	
		DETACH	THE STUB BE	LOW AND R	ETURN WIT	TH YOUR	PAYMENT		

PAYMENT DUE	TAX YEAR						
08/15/2023	2023						
OWNER NAME							
VREELAND CRAIG & CAROL	VREELAND CRAIG & CAROL						
PARCEL ID							
131-050-							
AMOUNT							
DUE	DUE						
AMOUNT							
PAID							

PAYABLE TO MAIL TO TAX	0:	I.	JC VILL	PO E DHNSON	SOX V V	C 603 T 05	656	NSON
				802-6	535	5-261	1	
PARCEL I	D	BILL DATE	TAX YEAR					
200-120.	C	9/20/2023	2023					
Location: N Description			AC VILLAG	E				# 336-104-10072 SCL CODE: 104 L PARCEL ACRES 68.30
OWNER	C/O AI 697 31 MAILBO	E 100C LLC DAM BENOWI RD AVE DX 324						
		ORK NY 100	017				\square	FOR INCOME TAX PURPOSES
REAL	ASSE	SSED VALUE	54,900					I
TOTAL TAXA	BLE VAI	.UE	54,900					
GRAND LIST	VALUES		549.00					
TAX RATE NAME		NICIPAL TAXES AX RATE x G		TAXI	IS I	TAX RATE	NAME	EDUCATION TAXES TAX RATE x GRAND LIST = TAXES
VILL TAX		0.1805	x549.00=	99	.09	ta Payme 08/	x rate ca	EDUCATION STATE PAYMENT
					3	3	/ /	Municipal + Education TOTAL TAX 99.09
		TAL MUNICIP PAL STATE P		99.				TOTAL STATE PAYMENT
		CIPAL STATE P			4	:	/ /	TOTAL NET TAX DUE
			THE STUB BE	LOW AND	RET	URN WIT	H YOUR	PAYMENT

PAYMENT DUE	TAX YEAR				
08/15/2023	2023				
OWNER NAME	· ·				
VT RTE 100C LLC					
PARCEL ID					
200-120-					
AMOUNT					
DUE					
AMOUNT					
PAID					

MAIL TO:

VILLAGE OF JOHNSON PO BOX 603

JOHNSON VT 05656

TAX BILL

802-635-2611

PARCEL ID	BILL DATE	TAX YEAR
520-019.	09/20/2023	2023

Location: 161 RIVER RD W Description: 0.25 AC & DWL

OWNER WALLACE DENNIS & BECKY 161 RIVER RD W JOHNSON VT 05656

(HOUSESITE TAX INFORMATION	1
SPAN # 336-104-11182 SCL COD	E:104
TOTAL PARCEL ACRES	0.25
HOUSESITE VALUE 13	34,500
HOUSESITE EDUCATION TAX	
HOUSESITE MUNICIPAL TAX	242.77
HOUSESITE TOTAL TAX	242.77
FOR INCOME TAX PURPOSES	

	ASSESSED VA	LUE						
REAL		134,500						
TOTAL T	AXABLE VALUE	134,500						
GRAND L	IST VALUES	1,345.00						
\geq	MUNICIPAL T	AXES	•		EDU	JCATION TAXES		\equiv
TAX RATE N		AXES x GRAND LIST =	TAXES	5 TAX RATE NAME		JCATION TAXES RATE x GRAND	LIST =	TAXES
TAX RATE N			TAXES 242.				LIST =	TAXES
	NAME TAX RATE	x GRAND LIST =					LIST =	TAXES
	NAME TAX RATE	x GRAND LIST =		77	TAX	RATE x GRAND	LIST =	TAXES
	NAME TAX RATE	x GRAND LIST =		77 See revers		RATE x GRAND	LIST =	TAXES
	NAME TAX RATE	x GRAND LIST =		See revers tax rate ca	TAX	RATE x GRAND	LIST =	TAXES
	NAME TAX RATE	x GRAND LIST =		77 See revers	TAX	RATE x GRAND		TAXES

	2 / /	TAX SUMMARY
		Municipal + Education
TOTAL MUNICIPAL TAX 242.77	3 / /	TOTAL TAX 242.77
MUNICIPAL STATE PAYMENT	4	TOTAL STATE PAYMENT
MUNICIPAL NET TAX DUE	1 / /	TOTAL NET TAX DUE
	1	

DETACH THE STUB BELOW AND RETURN WITH YOUR PAYMENT

PAYMENT DUE	TAX YEAR					
08/15/2023	2023					
OWNER NAME	•					
WALLACE DENNIS & BECKY						
PARCEL ID						
520-019-						
AMOUNT						
DUE						
AMOUNT						
PAID						

PAYABLE TO: MAIL TO:		VILLA JC		X 603		NSON	
TAX B	ILL		802-63	85-261	1		
PARCEL ID	BILL DATE	TAX YEAR			_		
615-016.	09/20/2023	2023					
Location: 40 H	ARK ST				\bigcap	HOUSESITE TAX INFORMAT	ION
Description: 1	.988 FAIRMONT	MH			SPAN	# 336-104-10363 SCL (CODE: 104
40	LLACE SHIRLEY PARK ST				HOUSE	SITE VALUE SITE EDUCATION TAX	10,200
Of	HNSON VT 056	656				SITE MUNICIPAL TAX SITE TOTAL TAX FOR INCOME TAX PURPOS	18.41 18.41 ES
A	SSESSED VALUE	E					
TOTAL TAXABLE	VALUE -	10,200					
GRAND LIST VAI	LUES	102.00					
TAX RATE NAME	MUNICIPAL TAXE TAX RATE x		TAXES	TAX RATE	NAME	EDUCATION TAXES TAX RATE x GRAND LIST	= TAXES
VILL TAX	0.1805	x102.00=	18.4	1 t. Paym	See revers ax rate ca	e side for education alculation information. EDUCATION STATE PAYMENT	
1							
			10 4	2	/ /	TAX SUMMARY Municipal + Educa TOTAL TAX	tion 18.41
MU	TOTAL MUNICI NICIPAL STATE		18.4	3		Municipal + Educa	

PAYMENT DUE	TAX YEAR				
08/15/2023	2023				
OWNER NAME					
WALLACE SHIRLEY					
PARCEL ID					
615-016-					
AMOUNT					
DUE					
AMOUNT					
PAID					

PAYABLE TO: MAIL TO: TAX BI	LL	JC	AGE PO BO DHNSON 802-6	OX 6 VT	03 05656	NSON	I		
			002-0	35-2	011				
PARCEL ID 100-015.	BILL DATE 09/20/2023								
Location: 17 LC Description: 0.						# 336-10 PARCEL	4-11190 ACRES	SCL CODE	:104 0.30
C/O 930	ERMAN LODGE : STEVE ENGEL CLAY HILL RI NSON VT 0561	ס				FOR I	NCOME TAX	PURPOSES	
AS	SESSED VALUE								
REAL EXEMPTION CONT	RACT –	195,700 195,700					_		
TOTAL TAXABLE V	/ALUE	0							
GRAND LIST VALU	JES	0.00							
TAX RATE NAME	MUNICIPAL TAXES TAX RATE x G		TAXES	3 TAX R	ATE NAME		DUCATION TAXI K RATE x GRA		TAXES
						se side for alculation	education information.		
				Р	ayments 08/15/2023	EDUCATIO	ON STATE PAT	YMENT	
				2	/ /		TAX SU Municipal · TOTAL TAX		n 0.00
	TOTAL MUNICIP ICIPAL STATE P JNIC <mark>IPAL NET T</mark>	AYMENT	0.0	4	/ /	-	NET TAX DU		
	DETACH	THE STUB BE	LOW AND I	RETURN	WITH YOUR	PAYMENT			

PAYMENT DUE	TAX YEAR					
08/15/2023	2023					
OWNER NAME						
WATERMAN LODGE #83 LLC						
PARCEL ID						
100-015-						
AMOUNT						
DUE	2					
AMOUNT	T					
PAID						

		JC	HNSON	VT 05	656		
TAX BI			802-6	35-261	1		
PARCEL ID	BILL DATE	TAX YEAR					
212-050.	09/20/2023	2023					
Location: 34 LOG Description: 0.2		EX				# 336-104-10943 SCL CODE: 104 L PARCEL ACRES 0.28	
SACC0 628 (HERS SCOTT DCCIO MIKAE CONSTITUTIO INGTON DC	N AVE, NE,	APT. 2			FOR INCOME TAX PURPOSES	
ASS	ESSED VALUE						
REAL		110,100					
TOTAL TAXABLE VA	LUE	110,100					
GRAND LIST VALUE	S	1,101.00					
M TAX RATE NAME VILL TAX	UNICIPAL TAXES TAX RATE x G 0.1805		TAXES		NAME	EDUCATION TAXES TAX RATE x GRAND LIST = TAX	XES
				ta Payme	ax rate ca	se side for education alculation information. EDUCATION STATE PAYMENT	
MUNIC	OTAL MUNICIP TIPAL STATE P NICIPAL NET T	AYMENT	198.7	4	/ /	TAX SUMMARYMunicipal + EducationTOTAL TAX198TOTAL STATE PAYMENT198TOTAL NET TAX DUE198	.73

VILLAGE OF JOHNSON PO BOX 603

PAYABLE TO: MAIL TO:

PAYMENT DUE	TAX YEAR					
08/15/2023	2023					
OWNER NAME						
WEATHERS SCOTT						
PARCEL ID						
212-050-						
AMOUNT						
DUE						
AMOUNT	OUNT					
PAID						

PAYABLE 2 MAIL 2	-			LAGE PO H JOHNSON	зох	603		NSON				
TAV	DT.			802-6	535-2	2611						
PARCEL	ID	BILL DA	TE TAX YEAD	2								
134-020.		09/20/20	23 2023]								
Location:	28 KAT	Y WIN E					\bigcap					
Descriptio	on: 199	7 ASTRO 3	DW				SPAN	# 336-104	1120	2 SCL	CODE:1	04
OWNER		M DANIEI TY WIN F	L B & MARY E E									
	JOHNS	SON VT (05656									
								FOR IN	ICOME	TAX PURPO	SES	
(ASSI	SSED VA	LUE									
REAL			38,90									
TOTAL TAX	ABLE VA	LUE	38,90	0								
GRAND LIST	r value	S	389.0	0								
		NICIPAL TZ		TAXI		RATE 1	TA ME		UCATION			TAXES
TAX RATE NAME	5	0.1805	x GRAND LIST = x389.00=		.21	RATE	NAME		RAIE	x GRAND LIS	<u> </u>	TAXES
								se side for alculation i				
					1	Paymer 08/1	1 ts 5/2023	EDUCATION	N STAT	E PAYMENT		
					2		/ /	Mu		X SUMMARY al + Educ		
	т	OTAL MUNI	CIPAL TAX	70.	. 21 3		/ /		TOTAI	L TAX		70.21
			TE PAYMENT		4		/ /	TOTAL STA	ATE PAT	YMENT		
l	MUN	ICIPAL NE	T TAX DUE					TOTAL N	NET TA	X DUE		J
		DETA	ACH THE STUB	BELOW AND	RETUR	N WITH	YOUR	PAYMENT				

PAYMENT DUE	TAX YEAR					
08/15/2023	2023					
OWNER NAME	•					
WESCOM DANIEL B & MARY E						
PARCEL ID						
134-020-	134-020-					
AMOUNT						
DUE						
AMOUNT						
PAID						

MAIL TO:

VILLAGE OF JOHNSON PO BOX 603

JOHNSON VT 05656

TAX BILL

	802-635-2611
1	

PARCEL ID	BILL DATE	TAX YEAR
609-015.	09/20/2023	2023
l		

Location: 35 DRAG LOT Description: 10.2 AC & MH - 9.7 AC VILLAGE

OWNER WESCOM DARRELL & BILLIE JO 35 DRAG LOT RD JOHNSON VT 05656

TOTAL MUNICIPAL TAX

MUNICIPAL STATE PAYMENT MUNICIPAL NET TAX DUE

HOUSESITE TAX INFORMATIC	N
SPAN # 336-104-11203 SCL CO	DE:104
TOTAL PARCEL ACRES	10.20
HOUSESITE VALUE	L06 , 900
HOUSESITE EDUCATION TAX	
HOUSESITE MUNICIPAL TAX	192.95
HOUSESITE TOTAL TAX	192.95
FOR INCOME TAX PURPOSES	5

TOTAL STATE PAYMENT

TOTAL NET TAX DUE

\bigcap		ASSESSED V	ALUE							
REAL			125,87	0						
TOTAL	TAXAE	BLE VALUE	125,87	0						
GRAND	LIST	VALUES	1,258.7	0						
		MUNICIPAL	TAXES						EDUCATION TAXES	
TAX RATI	E NAME	TAX RATE	x GRAND LIST =	T7	AXES	TAX	RATE NAME		TAX RATE x GRAND LIST = TAX	AXES
VILL TAX		0.1805	x1,258.70=	2	27.20					
									side for education culation information.	
							tax iate	Cai		
							Payments			
						1	08/15/202	3 E	EDUCATION STATE PAYMENT	
						2	/	/	TAX SUMMARY	
									Municipal + Education	
					07 00	3	/	/		7.20

DETACH THE STUB BELOW AND RETURN WITH YOUR PAYMENT

227.20

PAYMENT DUE	TAX YEAR					
08/15/2023	2023					
OWNER NAME	•					
WESCOM DARRELL & BILLIE JO						
PARCEL ID						
609-015-	609-015-					
AMOUNT	AMOUNT					
DUE						
AMOUNT						
PAID						

PAYABLE TO: MAIL TO: TAX B	I.I.	JO	PO BO HNSON	OF JOH X 603 VT 05656 5-2611	INSON	
PARCEL ID	BILL DATE			5 2011		
625-065.	09/20/2023					
Location: 65 E Description: 1				SPA	HOUSESITE TAX INFO N # 336-104-11204	DRMATION SCL CODE: 104
65	COM DONNA L EAST HIGHLAN INSON VT 056			нои нои	SESITE VALUE SESITE EDUCATION TAX SESITE MUNICIPAL TAX SESITE TOTAL TAX	15,800 28.52
					FOR INCOME TAX PU	28.52 JRPOSES
As	SESSED VALUE	:				
REAL TOTAL TAXABLE	VALUE –	15,800 15,800				
GRAND LIST VAL	UES	158.00				
TAX RATE NAME	MUNICIPAL TAXES TAX RATE x (TAXES	TAX RATE NAME	EDUCATION TAXES TAX RATE x GRAND	LIST = TAXES
VILL TAX	0.1805	x158.00=	28.52	See rev		MARY
	TOTAL MUNICI IICIPAL STATE : UNICIPAL NET :	PAYMENT	28.52	4 /	/ TOTAL TAX TOTAL STATE PAYMENT / TOTAL NET TAX DUE	28.5

PAYMENT DUE	TAX YEAR					
08/15/2023	2023					
OWNER NAME						
WESCOM DONNA L						
PARCEL ID						
625-065-						
AMOUNT						
DUE	DUE					
AMOUNT	NT					
PAID						

PAYABLE TO: MAIL TO:		VILL	PO BC	X 60	3	NSON
		JC	OHNSON	VT O	5656	
TAX B	LLL.		802-63	85-26	511	
PARCEL ID	BILL DAT	E TAX YEAR)			
600-198.	09/20/202	3 2023				
Location: 594	LOWER MAIN N	N				HOUSESITE TAX INFORMATION
Description: 1	1.3 AC, 1983	l skyline mh	[& (IA 60	0-190) SPAN	# 336-104-11205 SCL CODE: 104
					TOTAL	L PARCEL ACRES 11.30
	COM LORETTA LOWER MAIN	A – LIFE ESTA W	ATE			ESITE VALUE 79,000 ESITE EDUCATION TAX
JOH	INSON VT 05	656				ESITE MUNICIPAL TAX 142.60
					HOUSE	ESITE TOTAL TAX 142.60
						FOR INCOME TAX PURPOSES
AS	SESSED VALU	JE				
TOTAL TAXABLE		116,500				
GRAND LIST VAL		1,165.00				
	MUNICIPAL TAX	ES	I			EDUCATION TAXES
TAX RATE NAME	TAX RATE x	GRAND LIST =	TAXES	TAX RA	TE NAME	TAX RATE x GRAND LIST = TAX
/ILL TAX	0.1805	x1,165.00=	210.2			rse side for education calculation information.
				1	08/15/2023	EDUCATION STATE PAYMENT
				2	/ /	TAX SUMMARY
						Municipal + Education
	TOTAL MINTO		210 28	3	/ /	
	TOTAL MUNIC		210.28	-		Municipal + Education

PAYMENT DUE	TAX YEAR								
08/15/2023	2023								
OWNER NAME									
WESCOM LORETTA - LIFE ESTATE									
PARCEL ID									
600-198-									
AMOUNT									
DUE									
AMOUNT									
PAID									

PAYABLE TO: MAIL TO: TAX 1		JC VILLZ	AGE POB POHNSON 802-6	OX 6 VT	03 05656	NSON			
PARCEL ID		TAX YEAR	002-0	55-2	011				
200-220.	BILL DATE 09/20/2023								
	2 VT RTE 100C .5 AC & DWL (.16 AC IN V	IL)			# 336-104-1 PARCEL AC		CL CODE: 1	L04 .50
C	WESCOM TIMOTHY CODY JAE & LAME PO BOX 194 JOHNSON VT 056	-				FOR INCO	ME TAX PU	POSES	
	ASSESSED VALU	3							$ \longrightarrow$
REAL		4,800							
TOTAL TAXABL	E VALUE	4,800							
GRAND LIST V	ALUES	48.00							
TAX RATE NAME	MUNICIPAL TAXE TAX RATE X 0.1805		TAXE	S TAX I	RATE NAME		TION TAXES TE x GRAND	LIST =	TAXES
						se side for educ alculation info: EDUCATION S	rmation.	ЛТ	
1	TOTAL MUNICI MUNICIPAL STATE MUNICIPAL NET	PAYMENT	8.	4	/ / / / / /	TOTAL STATE TOTAL NET			8.66

PAYMENT DUE	TAX YEAR								
08/15/2023	2023								
OWNER NAME									
WESCOM TIMOTHY	WESCOM TIMOTHY								
PARCEL ID									
200-220-									
AMOUNT									
DUE									
AMOUNT									
PAID									

PAYABLE MAIL	T0:		VILL J	AGE PO E OHNSON	BOX (603		NSON	ſ			
'I'AX	BI			802-6	35-2	261	1					
PARCEL	ID	BILL DA	TE TAX YEAR)								
600-206.		09/20/20	23 2023]								
Location:	620 LO	WER MAIN	W									
Descripti	on: 0.6	7 AC & D	WL					# 336-10 DARCEL			CL CODE:	104).67
OWNER	C/0 I	OM WAYNE ROLAND WE	SCOM SR									
		LOWER MAI										
	JOHN	SON VT (12020					EOD T	NCOME	TAX PU		
	290	ESSED VAI						FOR I	NCOME	IAA PU	KPU5E5	$ \longrightarrow$
REAL	ADD		129,200									
TOTAL TAX	ABI.E VA	LUE	129,200	_								
GRAND LIS		_	1,292.00									
	-	UNICIPAL TZ	-						DUCATIO			$ \longrightarrow $
TAX RATE NAM			x GRAND LIST =	TAXE	S TAX	RATE	NAME			x GRAND	LIST =	TAXES
VILL TAX		0.1805	x1,292.00=	233		ta: Payme	x rate ca	se side for alculation EDUCATIO	informat	ion.		
					3				funici		ducation	233.21
			CIPAL TAX	233.	21			TOTAL ST	-			233.21
			'E PAYMENT T TAX DUE		4		/ /		NET TA			
	HON		ACH THE STUB B	ELOW_AND	RETHE	N WTT	H YOUR			U		
		DEIF	CH INE SIUB B	ELOW AND	KEIUK	N WII.	H IOOK	PAIMENI				

PAYMENT DUE	TAX YEAR									
08/15/2023	2023									
OWNER NAME	OWNER NAME									
WESCOM WAYNE ET AL	WESCOM WAYNE ET AL									
PARCEL ID										
600-206-										
AMOUNT										
DUE										
AMOUNT										
PAID										

MAIL TO:

VILLAGE OF JOHNSON PO BOX 603

JOHNSON VT 05656

TAX BILL

802-635-2611

	PARCE	L ID	BILL	DATE	TAX	YEAR
105-	065.		09/20	/2023	2023	
_						

Location: 99 ST JOHNS ST Description: 0.22 AC, DWL & GARAGE APT

OWNER WEST JASON 99 ST JOHNS ST JOHNSON VT 05656

HOUSESITE TAX INFORMATION	
SPAN # 336-104-10447 SCL CODE: 104	
TOTAL PARCEL ACRES 0.22	
HOUSESITE VALUE 70,500	
HOUSESITE EDUCATION TAX	
HOUSESITE MUNICIPAL TAX 127.25	
HOUSESITE TOTAL TAX 127.25	
FOR INCOME TAX PURPOSES	

		ASSESSED VA	LUE									
REAL			191,300									
TOTAL	TAXABL	E VALUE	191,300									
GRAND	LIST V	ALUES	1,913.00									
\equiv		MUNICIPAL T	AXES				E	DUCATIO	N TAXES			
TAX RATE	E NAME	TAX RATE	x GRAND LIST =	TAX	ŒS	TAX RATE NAME	TAX	K RATE	x GRAND	LIST	=	TAXES
VILL TAX		0.1805	x1,913.00=	34	5.30							
						See reverse	aido for	odugoti				
						see reverse	side lor	euucati	.011			

See	reve	erse	sıae	IOT	education	
tax	rate	calc	ulati	lon	information.	

Payments EDUCATION STATE PAYMENT 08/15/2023 1 2 TAX SUMMARY 1 1 Municipal + Education 3 / 1 TOTAL TAX 345.30 TOTAL MUNICIPAL TAX 345.30 TOTAL STATE PAYMENT MUNICIPAL STATE PAYMENT 4 MUNICIPAL NET TAX DUE TOTAL NET TAX DUE DETACH THE STUB BELOW AND RETURN WITH YOUR PAYMENT

PAYMENT DUE	TAX YEAR
08/15/2023	2023
OWNER NAME	-
WEST JASON	
PARCEL ID	
105-065-	
AMOUNT	
DUE	
AMOUNT	
PAID	

PAYABLE MAIL TAX		11	VILL.	AGE PO B DHNSON 802-6	OX (VT	603 056	556	NSON	ſ			
PARCEL	тр	BILL DATE	E TAX YEAR))			-					
410-105.		09/20/2023	-	-								
Location: Descripti		HOOL ST 9 AC & DWL		, ,				# 336-10 PARCEL		-	SCL CODE	3.59
OWNER	WHITE 134 C	EHILL III, EHILL, JOA EEDAR LAKE ELLE NJ 0	NNE E S WEST					FOR I	NCOME	TAX PI	JRPOSES	
	ASSI	ESSED VALU	E									
REAL TOTAL TAX	ABLE VA	LUE	154,800 154,800	-								
GRAND LIS	T VALUE	S	1,548.00									
TAX RATE NAM		NICIPAL TAX		TAXE	- may	RATE	NAME		DUCATIO	N TAXES x GRANI		TAXES
VILL TAX		0.1805	GRAND LIST = x1,548.00=	279.	41	Se tax	e revers rate ca	se side for alculation	educati	on	<u> </u>	TALLS
					1 2	Paymer 08/1	hts 5/2023 / /	EDUCATIO	Т	AX SUM		n
	MUNIC	OTAL MUNICI IPAL STATE ICIPAL NET	PAYMENT	279.4 ELOW AND	4	N WITH	/ / / / H YOUR	TOTAL SI TOTAL	TOTA	L TAX YMENT		279.41

PAYMENT DUE	TAX YEAR						
08/15/2023	2023						
OWNER NAME							
WHITEHILL III, NORMAN J							
PARCEL ID	PARCEL ID						
410-105-							
AMOUNT							
DUE							
AMOUNT							
PAID							

PAYABLE TO: MAIL TO:	T T	JO VILLZ	AGE PO BO HNSON	OX (603		NSON			
TAX BI	ىلىل		802-63	35-2	2611					
PARCEL ID	BILL DATE	TAX YEAR								
500-245.	09/20/2023	2023								
		A					# 336-104 PARCEL 2		SCL COD	DE:104 1.02
MOSS	SISVILLE VT	05661								
ASS	SESSED VALUE				(FOR IN	COME TAX	C PURPOSES	
REAL		20,100								
TOTAL TAXABLE V	ALUE —	20,100								
GRAND LIST VALU	ES	201.00								
TAX RATE NAME	MUNICIPAL TAXES TAX RATE x G		TAXES	TAX	RATE N	AME		ICATION TA RATE x G	XES RAND LIST =	TAXES
VILL TAX	0.1805	x201.00=	36.2	28 1 2 3		rate ca t s	se side for e alculation ir EDUCATION	nformation. I STATE P. TAX S Inicipal	SUMMARY + Educati	
	TOTAL MUNICIP		36.2	8		, ,	TOTAL STA	TOTAL TA		36.28
	CIPAL STATE P			4		/ /		ET TAX D		
	DETACH	THE STUB BEI	LOW AND R	ETURI	N WITH	YOUR	PAYMENT			

PAYMENT DUE	TAX YEAR						
08/15/2023	2023						
OWNER NAME							
WHITEHILL JOSHUA	WHITEHILL JOSHUA						
PARCEL ID							
500-245-							
AMOUNT							
DUE							
AMOUNT							
PAID							

MAIL TO:

VILLAGE OF JOHNSON PO BOX 603

JOHNSON VT 05656

TAX BILL

				802-635-2611
PARCEL ID	BILL DATE	TAX	YEAR)
504-020.	09/20/2023	2023		

Location: 32 LIBRARY ST Description: 1.24 AC & DWL

OWNER WILLIAMS JERRY T 32 LIBRARY ST JOHNSON VT 05656

HOUSESITE TAX INFORMATION	
SPAN # 336-104-11245 SCL CODE: 104	
TOTAL PARCEL ACRES 1.24	
HOUSESITE VALUE 213,600	
HOUSESITE EDUCATION TAX	
HOUSESITE MUNICIPAL TAX 385.55	
HOUSESITE TOTAL TAX 385.55	
FOR INCOME TAX PURPOSES	

EDUCATION STATE PAYMENT

TOTAL STATE PAYMENT

TOTAL NET TAX DUE

TAX SUMMARY

Municipal + Education

385.55

TOTAL TAX

(A	SSESSED VA	LUE							
REAL			213,600							
TOTAL	TAXABLE	VALUE	213,600							
GRAND	LIST VA	LUES	2,136.00							
		MUNICIPAL T	AXES			Е	DUCATIO	N TAXES		
TAX RATE	E NAME	TAX RATE	x GRAND LIST =	TAXE	S TAX RATE NAME	TA	X RATE	x GRAND	LIST =	TAXES
VILL TAX		0.1805	x2,136.00=	385.	. 55					
					See revers	e side for	educati	ion		
					tax rate ca					
					Payments					

1

2

3

4

385.55

DETACH THE STUB BELOW AND RETURN WITH YOUR PAYMENT

08/15/2023

1 1

1 1

VILLAGE OF JOHNSON

TOTAL MUNICIPAL TAX

MUNICIPAL STATE PAYMENT

MUNICIPAL NET TAX DUE

PAYMENT DUE	TAX YEAR						
08/15/2023	2023						
OWNER NAME	-						
WILLIAMS JERRY T							
PARCEL ID							
504-020-							
AMOUNT							
DUE							
AMOUNT							
PAID							

MAIL TO:

VILLAGE OF JOHNSON PO BOX 603

JOHNSON VT 05656

TAX BILL

802-635-2611

TAX	BILL DATE	PARCEL ID
2023	09/20/2023	576-025.
2023	09/20/2023	576-025.

Location: 93 CREAMERY RD Description: 0.416 AC & DWL

OWNER WISELL EDWARD & GLORIA LIFE ESTATE IRWIN GRETCHEN A & KITTELL COURTNEY W 93 CREAMERY RD JOHNSON VT 05656

HOUSESITE TAX INFORMATION	1
SPAN # 336-104-11250 SCL COD	E:104
TOTAL PARCEL ACRES	0.42
HOUSESITE VALUE 15	50,100
HOUSESITE EDUCATION TAX	
HOUSESITE MUNICIPAL TAX	270.93
HOUSESITE TOTAL TAX	270.93
FOR INCOME TAX PURPOSES	

ASSESSED	VALUE		
REAL	150,100		
TOTAL TAXABLE VALUE	150,100		
GRAND LIST VALUES	1,501.00		
MUNICIPAL			EDUCATION TAXES
TAX RATE NAME TAX RAT	E x GRAND LIST =	TA	AXES TAX RATE NAME TAX RATE x GRAND LIST = TAXES
VILL TAX 0.18	05 x1,501.00=	21	See reverse side for education tax rate calculation information.
			Payments
			1 08/15/2023 EDUCATION STATE PAYMENT
			2 / / TAX SUMMARY Municipal + Education
_	UNICIPAL TAX TATE PAYMENT	27(3 / TOTAL TAX 270.9 4 / / TOTAL STATE PAYMENT 270.9
MUNICIPAL	NET TAX DUE		TOTAL NET TAX DUE

DETACH THE STUB BELOW AND RETURN WITH YOUR PAYMENT

	PAYMENT DUE	TAX YEAR						
08	3/15/2023	2023						
OWNER NAM	OWNER NAME							
WISELL E	WISELL EDWARD & GLORIA LIFE ESTATE							
PARCEL II	PARCEL ID							
576-025-	576-025-							
AMOUNT								
DUE								
AMOUNT								
PAID								

MAIL TO:

VILLAGE OF JOHNSON PO BOX 603

JOHNSON VT 05656

TAX BILL

802-635-2611

		-			-	
PARCEL ID	BILL DATE	TAX YEAR				
134-055.	09/20/2023	2023				
Location: 63 KA	TY WIN E					\bigcap
Description: 19	80 OXFORD MH	[SPAN #
PO	D EUGENE & K. BOX 526 NSON VT 056					HOUSES HOUSES HOUSES HOUSES
As	SESSED VALUE					
REAL		10,100				
TOTAL TAXABLE V	/ALUE	10,100				
GRAND LIST VALU	IES	101.00				
TAX RATE NAME	MUNICIPAL TAXES TAX RATE x G	RAND LIST =	TAXES	TAX	RATE	NAME
VILL TAX	0.1805	x101.00=	18.2	23		

HOUSESITE TAX INFORMATION	N
SPAN # 336-104-10455 SCL COD	E:104
	10,100
HOUSESITE EDUCATION TAX	
HOUSESITE MUNICIPAL TAX	18.23
HOUSESITE TOTAL TAX	18.23
FOR INCOME TAX PURPOSES	

REAL			10,10	0									
TOTAL	TAXABLE VALUE		10,10	0									
GRAND	LIST VALUES		101.0	0									
=		IPAL TA	XES						EDUCAT				
TAX RATE	NAME TAX	RATE 2	x GRAND LIST	= ΤΑΣ	CES	TAX R	ATE NAME		TAX RAT	Ех	GRAND LIST	Г =	TAXES
VILL TAX		0.1805	x101.00=	1	8.23								
							See rever tax rate c						
						P 1	ayments 08/15/2023	EDUCAT	rion si	ATE	PAYMENT		
						2	1 1		Muni		K SUMMARY al + Educ		
	TOTA	L MUNIC	CIPAL TAX	18	3.23	3	/ /		TC	TAL	TAX		18.23
	-		E PAYMENT			4	/ /	TOTAL	STATE	PAY	MENT		
	MUNICI	PAL NET	TAX DUE				/ /	TOTZ	L NET	TAX	DUE		
		DETA	CH THE STUB	BELOW AND) RE	THRN	WITH YOUR	PAYMEN	J.L.				

PAYMENT DUE	TAX YEAR								
08/15/2023	2023								
OWNER NAME	WNER NAME								
WOOD EUGENE & KAREN	WOOD EUGENE & KAREN								
PARCEL ID									
134-055-									
AMOUNT									
DUE									
AMOUNT									
PAID									

MAIL TO:

VILLAGE OF JOHNSON PO BOX 603

JOHNSON VT 05656

TAX BILL

802-635-2611

PARCEL	ID	BILL 1	DATE	TAX	YEAR
500-150.		09/20/	2023	2023	
Location:	224 RA	ILROAD	ST		

Description: 0.58 AC & 3 APT

OWNER WOODWARD KRYSTAL 224 RAILROAD ST JOHNSON VT 05656

HOUSESITE TAX INFORMATION	
SPAN # 336-104-10990 SCL CODE: 104	
TOTAL PARCEL ACRES 0.58	
HOUSESITE VALUE 80,500	
HOUSESITE EDUCATION TAX	
HOUSESITE MUNICIPAL TAX 145.30	
HOUSESITE TOTAL TAX 145.30	
FOR INCOME TAX PURPOSES	

(ASSESSED VA	LUE					
REAL		201,200					
TOTAL	TAXABLE VALUE	201,200					
GRAND	LIST VALUES	2,012.00					
	MUNICIPAL	TAXES			EDUCATIO	ON TAXES	
TAX RATE		TAXES x GRAND LIST =	TAXE	S TAX RATE NAME	EDUCATIO TAX RATE	ON TAXES x GRAND LIST =	TAXES
TAX RATE		x GRAND LIST =	TAXE 363				TAXES
	NAME TAX RATE	x GRAND LIST =					TAXES
	NAME TAX RATE	x GRAND LIST =		.17		x GRAND LIST =	TAXES
	NAME TAX RATE	x GRAND LIST =		.17 See rever	TAX RATE	x GRAND LIST =	TAXES
	NAME TAX RATE	x GRAND LIST =		.17 See rever tax rate c	TAX RATE	x GRAND LIST =	TAXES
	NAME TAX RATE	x GRAND LIST =		.17 See rever	TAX RATE	x GRAND LIST =	TAXES

	2 / /	TAX SUMMARY	
	2	Municipal + Education	l
TOTAL MUNICIPAL TAX 363.17	3 / /	TOTAL TAX	363.1
MUNICIPAL STATE PAYMENT	4 / /	TOTAL STATE PAYMENT	
MUNICIPAL NET TAX DUE		TOTAL NET TAX DUE	
DETACH THE STUB BELOW AND RE	TURN WITH YOUR	PAYMENT	

PAYMENT DUE	TAX YEAR								
08/15/2023	2023								
OWNER NAME	ER NAME								
WOODWARD KRYSTAL	WOODWARD KRYSTAL								
PARCEL ID									
500-150-									
AMOUNT									
DUE									
AMOUNT									
PAID									

PAYABLE T MAIL T	0:		JC VILL	AGE PO BO DHNSON) XC	603		NSON			
TAX	BIL	L		802-6	35-3	2611	L				
PARCEL I	DE	BILL DATE	TAX YEAR								
600-074.		0/20/2023									
Location: ' Description								# 336-10 . PARCEL	-	9 SCL C	ODE:104 0.80
OWNER	110 WO	RD MARK ODWARD DR N VT 056									
								FOR I	NCOME	TAX PURPOSI	ES
(ASSES	SED VALUE	2								
TOTAL TAXA	BLE VALU	JE —	531,900								
GRAND LIST	VALUES		5,319.00								
		CIPAL TAXE	-						UCATION	TAXES	
TAX RATE NAME		-	GRAND LIST =	TAXES	TAX	RATE	NAME			x GRAND LIST	= TAXES
VILL TAX		0.1805	x5,319.00=	960.0	1	tax Paymer	<pre>< rate ca nts 15/2023 / /</pre>		informati N STATI TA		tion
	<u>т</u> От	AL MUNICI	Р ат. та у	960.0	3		/ /		TOTAI		960.08
	-	PAL STATE		200.0	4		/ /	TOTAL ST	ATE PAT	YMENT	
		IPAL NET					/ /	TOTAL	NET TAX	K DUE	
		DETACH	THE STUB BE	LOW AND R	ETUR	N WITI	H YOUR	PAYMENT			

PAYMENT DUE	TAX YEAR								
08/15/2023	2023								
OWNER NAME									
WOODWARD MARK	WOODWARD MARK								
PARCEL ID									
600-074-									
AMOUNT									
DUE	DUE								
AMOUNT									
PAID									

PAYABLE MAIL	<i>TO</i> :		VILL)	AGE PO BO DHNSON	OX (603		NSON	I			
TAX	K BII	L L		802-63	35-2	2611	1					
PARCEL	ID	BILL DATE	TAX YEAR)		-						
600-161.		09/20/2023)								
	on: 0.1.	WER MAIN W 8 AC & 3 AI VARD MARK						# 336-10 . PARCEL		-	SCL CO	DE:104 0.18
		VOODWARD DR SON VT 056										
								FOR I	NCOME	TAX F	URPOSE	5
	ASSI	ESSED VALUE	:									
REAL			120,500									
TOTAL TAX	KABLE VA	LUE –	120,500									
GRAND LIS	ST VALUE	S	1,205.00									
\geq		JNICIPAL TAXES		•					DUCATION			
TAX RATE NAM	1E	TAX RATE x C	x1,205.00=	TAXES 217.5		RATE	NAME	TA2	(RATE	x GRAN	D LIST =	TAXES
								se side for alculation				
					1	Payme : 08/1	nts 15/2023	EDUCATIO	ON STAT	E PAYN	IENT	
					2		/ /	Ν	funicip		MARY Educat	
		OTAL MUNICI		217.5	-		, ,	TOTAL ST	-	L TAX		217.50
		IPAL STATE			4		/ /		NET TA			
	MUN	ICIPAL NET	TAX DUE THE STUB BE		 				NEI TA	A DUE		
			ING SIGD DI				II IOOK					

PAYMENT DUE	TAX YEAR							
08/15/2023	2023							
OWNER NAME	OWNER NAME							
WOODWARD MARK								
PARCEL ID								
600-161-								
AMOUNT								
DUE								
AMOUNT								
PAID								

		JC	HNSON	VT	0565	56					
TAX BI	ىلىل		802-63	35-2	2611						
PARCEL ID	BILL DATE	TAX YEAR									
600-050.	09/20/2023	2023									
Location: 50 LOU Description: 0.2			PTS				# 336-10 PARCEL			SCL COD	DE:104 0.19
PO E	SOX 411 ISON VT 056										
						-	FOR I	NCOME	TAX P	URPOSES	
REAL	SESSED VALUE	268,900									
TOTAL TAXABLE V	AT.IIF	268,900									
GRAND LIST VALU		2,689.00									
	MUNICIPAL TAXES	-					E	DUCATIO	N TAXES		
TAX RATE NAME	TAX RATE x G	RAND LIST =	TAXES	TAX I	RATE NA	ME	TAX	K RATE	x GRAN	D LIST =	TAXES
VILL TAX	0.1805	x2,689.00=	485.3			ate ca	e side for lculation				
				1	08/15/	/ /	EDUCATIO		e paym Ax sun		
	TOTAL MUNICIP		485.3	3 6		/ /	_	Munici TOTA	pal + L TAX	Educati	on 485.3
	CIPAL STATE P NICIPAL NET T		LOW AND -	4	WTTH-	/ /		NET TA			
	DEHMON										

VILLAGE OF JOHNSON PO BOX 603

PAYABLE TO: MAIL TO:

PAYMENT DUE	TAX YEAR						
08/15/2023	2023						
OWNER NAME							
WOODYS BUILDING LLC							
PARCEL ID							
600-050-							
AMOUNT							
DUE							
AMOUNT							
PAID							

MAIL TO:

VILLAGE OF JOHNSON PO BOX 603

JOHNSON VT 05656

802-635-2611

TAX BILL

PARCEL ID	BILL DATE	TAX YEAR
604-015.	09/20/2023	2023

Location: 25 GOULD HILL Description: 0.47 AC & DWL

OWNER YETMAN MELISSA MASTERSON 25 GOULD HILL JOHNSON VT 05656

HOUSESITE TAX INFORMATION	
SPAN # 336-104-10808 SCL CODE: 104	
TOTAL PARCEL ACRES 0.47	
HOUSESITE VALUE 85,900	
HOUSESITE EDUCATION TAX	
HOUSESITE MUNICIPAL TAX 155.05	
HOUSESITE TOTAL TAX 155.05	
FOR INCOME TAX PURPOSES	

\bigcap	ASSESSED VA	LUE					
REAL		139,800					
	TAXABLE VALUE	139,800					
GRAND							
\bigcap	MUNICIPAL 1				EDUCATIO		
TAX RATE	E NAME TAX RATE	x GRAND LIST =	TAXES	TAX RATE NAME	TAX RATE	x GRAND LIST =	TAXES
VILL TAX	0.1805	x1,398.00=	252.3	See revers	se side for educati alculation informat		
				1 08/15/2023	EDUCATION STAT	E PAYMENT	
				2 / /	Л	AX SUMMARY	

	2 / /	TAX SUMMARY
		Municipal + Education
TOTAL MUNICIPAL TAX 252.34	3 / /	TOTAL TAX 252.34
MUNICIPAL STATE PAYMENT		TOTAL STATE PAYMENT
MUNICIPAL NET TAX DUE	, , ,	TOTAL NET TAX DUE
DETACH THE STUB BELOW AND RE	TURN WITH YOUR	PAYMENT

PAYMENT DUE	TAX YEAR
08/15/2023	2023
OWNER NAME	
YETMAN MELISSA MASTERSON	
PARCEL ID	
604-015-	
AMOUNT	
DUE	
AMOUNT	
PAID	

PAYABLE TO: MAIL TO:		VILL2	AGE PO BC DHNSON	X 60)3	NSON	
TAX B	ILL		802-63	-			
PARCEL ID	BILL DATE	E TAX YEAR					
515-050.	09/20/2023	3 2023					
Location: 84 C	LARK AVE					HOUSESITE TAX INFORM	ATION
Description: 0	.37 AC & DWL	L			SPAN	# 336-104-10411 SC	L CODE:104
					TOTAL	PARCEL ACRES	0.37
	USEY ELLEN M					SITE VALUE	142,400
	USEY III JAM	ES R				SITE EDUCATION TAX	
-	CLARK AVE HNSON VT 05	656				SITE MUNICIPAL TAX	257.03
00		050				FOR INCOME TAX PURE	257.03 POSES
Δ	SSESSED VALU	E					
TOTAL TAXABLE	VATUE	142,400					
GRAND LIST VAI		1,424.00					
GRAND HIST VAL	MUNICIPAL TAX	-				EDUCATION TAXES	
TAX RATE NAME		GRAND LIST =	TAXES	TAX RA	TE NAME	TAX RATE x GRAND L	IST = TAXES
VILL TAX	0.1805	x1,424.00=	257.0	3		se side for education alculation information.	
					tax face c		
					yments	EDUCATION STATE PAYMENT	
				1	08/15/2023	EDUCATION STATE FAIMENT	
				2	/ /	TAX SUMMA Municipal + Edu	ucation
	TOTAL MUNICI		257.03	-	/ /	TOTAL TAX	257.03
MU	NICIPAL STATE	PAYMENT		4	/ /	TOTAL STATE PAYMENT	
-	MUNICIPAL NET					TOTAL NET TAX DUE	

PAYMENT DUE	TAX YEAR
08/15/2023	2023
OWNER NAME	·
YOUSEY ELLEN M	
PARCEL ID	
515-050-	
AMOUNT	
DUE	
AMOUNT	
PAID	

PAYABLE MAIL			JC VILL	PO E	OX 6	JOH 503 05656	INSON	1		
				802-6	35-2	2611				
PARCEL	ID	BILL DAT	E TAX YEAR							
405-115.		09/20/202	3 2023							
Location: Descripti			APT BLDG				N # 336-10 AL PARCEL	04-11454 ACRES	SCL CODE	1.82
OWNER	PO BO	TH APARTMI DX 337 SON VT 0!	ENTS LLC							
							FOR 1	INCOME TAX	PURPOSES	
	ASS	ESSED VAL	JE							
REAL			299,000							
TOTAL TAX	KABLE VA	LUE	299,000							
GRAND LIS	ST VALUE	S	2,990.00							
TAX RATE NAM		JNICIPAL TAX TAX RATE X	KES : GRAND LIST =	TAXE	S TAX	RATE NAME		EDUCATION TAX X RATE x GR		TAXES
VILL TAX		0.1805	x2,990.00=	539.		tax rate Payments		r education information. ON STATE PA	YMENT	
					1 2	08/15/202	/		UMMARY	n
	MUNIC	OTAL MUNIC	E PAYMENT TAX DUE	539.	4	/	TOTAL S TOTAL	TOTAL TAX TATE PAYMEN NET TAX DU	т	539.70
		DETAC	CH THE STUB BE	LOW AND	RETURN	WITH YOU	JR PAYMENT			

PAYMENT DUE	TAX YEAR						
08/15/2023	2023						
OWNER NAME							
ZENITH APARTMENTS LLC							
PARCEL ID							
405-115-							
AMOUNT							
DUE							
AMOUNT							
PAID							

Location: 517 CLAY HILL Description: 0.53 AC & DWL OWNER ZLOTUCHA MICHAEL E PO BOX 281 JOHNSON VT 05656 REAL 170,200 GRAND LIST VALUE 170,200 MUNICIPAL TAXES TAX RATE NAME TAX RATE x GRAND LIST = TAXES TAX RATE NAME TAX RATE x GRAND LIST = TAXES	PAYABLE TO MAIL TO	:	VILL.	AGE PO BO DHNSON)X (603		NSON	1					
405-145. 09/20/2023 2023 Location: 517 CLAY HILL SPAN # 336-104-11451 SCL CODE:104 Description: 0.53 AC & DWL SPAN # 336-104-11451 SCL CODE:104 OWNER ZLOTUCHA MICHAEL E 0.53 0.53 FOR INCOME TAX PURPOSES FOR INCOME TAX PURPOSES FOR INCOME TAX PURPOSES ASSESSED VALUE REAL 170,200 GRAND LIST VALUES 1,702.00 RUNCIPAL TAXES EDUCATION TAXES ASSESSED VALUE TOTAL TAXABLE VALUE 170,200 GRAND LIST VALUES 1,702.00 EDUCATION TAXES EDUCATION TAXES TOTAL MUNICIPAL TAX OUTOTAL MUNICIPAL TAX TOTAL MUNICIPAL TAX TOTAL MUNICIPAL TAX MUNICIPAL TAX TOTAL MUNICIPAL TAX MUNICIPAL TAX TOTAL MUNICIPAL TAX TOTAL MUNICIPAL TAX TOTAL MUNICIPAL TAX MUNICIPAL TAX <td <="" colspan="2" th=""><th></th><th></th><th></th><th>802-63</th><th>5-2</th><th>2611</th><th>L</th><th></th><th></th><th></th><th></th><th></th></td>	<th></th> <th></th> <th></th> <th>802-63</th> <th>5-2</th> <th>2611</th> <th>L</th> <th></th> <th></th> <th></th> <th></th> <th></th>					802-63	5-2	2611	L					
Location: 517 CLAY HILL Description: 0.53 AC & DWL OWNER ZLOTUCHA MICHAEL E PO BOX 281 JOHNSON VT 05656 ASSESSED VALUE REAL 170,200 GRAND LIST VALUE 170,200 GRAND LIST VALUE 170,200 GRAND LIST VALUE 170,200 TOTAL TAXABLE VALUE 170,200 See reverse side for education tax rate occulation information. Fayments 1 08/15/2023 2 / / MUNICIPAL TAX MUNICIPAL TAX 307.21 TOTAL MUNICIPAL TAX MUNICIPAL STATE PAYMENT TOTAL STATE PAYMENT TOTAL STATE PAYMENT	PARCEL ID	BILL DATE	TAX YEAR)										
Description: 0.53 AC & DWL Description: D	405-145.	09/20/2023	3 2023											
PO BOX 281 JOHNSON VT 05656 ASSESSED VALUE REAL 170,200 GRAND LIST VALUES 1,702.00 TOTAL TAXABLE VALUE 170,200 MUNICIPAL TAXES 1,702.00 VILL TAX 0.1805 x1,702.00 VILL TAX 0.1805 x1,702.00 TOTAL MUNICIPAL TAX 307.21 TOTAL MUNICIPAL TAX 307.21 TOTAL MUNICIPAL TAX 307.21 MUNICIPAL STATE PAYMENT 307.21 TOTAL MUNICIPAL TAX 307.21 MUNICIPAL STATE PAYMENT 307.21 TOTAL STATE PAYMENT 307.21 MUNICIPAL STATE PAYMENT											SCL CODI			
ASSESSED VALUE REAL 170,200 TOTAL TAXABLE VALUE 170,200 GRAND LIST VALUES 1,702.00 TAX RATE NAME TAX RATE x GRAND LIST = TAX RATE NAME TAX RATE x GRAND LIST = VILL TAX 0.1805 x1,702.00= 307.21 See reverse side for education taxes tax rate calculation information. Payments EDUCATION STATE PAYMENT TOTAL MUNICIPAL TAX 307.21 TOTAL MUNICIPAL STATE PAYMENT 307.21 TOTAL MUNICIPAL STATE PAYMENT 307.21	:	PO BOX 281												
REAL 170,200 TOTAL TAXABLE VALUE 170,200 GRAND LIST VALUES 1,702.00 TAX RATE NAME TAX RATE x GRAND LIST = TAX RATE x GRAND LIST = TAXES VILL TAX 0.1805 x1,702.00= 307.21 See reverse side for education taxes EDUCATION STATE PAYMENT See reverse side for education taxes TOTAL MUNICIPAL TAX 307.21 TOTAL MUNICIPAL TAX 307.21 TOTAL MUNICIPAL TAX 307.21 TOTAL MUNICIPAL TAX 307.21								FOR	INCOME	TAX PI	JRPOSES			
TOTAL TAXABLE VALUE 170,200 MUNICIPAL TAXES EDUCATION TAXES TAX RATE NAME TAX RATE x GRAND LIST = TAXES TAX RATE NAME EDUCATION TAXES VILL TAX 0.1805 x1,702.00= 307.21 See reverse side for education TAX RATE x GRAND LIST = TAXES MUNICIPAL TAX 0.1805 x1,702.00= 307.21 See reverse side for education tax rate calculation information. Payments 1 08/15/2023 EDUCATION STATE PAYMENT TOTAL MUNICIPAL TAX 307.21 TOTAL MUNICIPAL TAX 30		ASSESSED VALU	E											
GRAND LIST VALUES 1,702.00 MUNICIPAL TAXES EDUCATION TAXES TAX RATE NAME TAX RATE x GRAND LIST = TAXES TAX RATE NAME TAX RATE x GRAND LIST = TAXES VILL TAX 0.1805 x1,702.00= 307.21 See reverse side for education tax rate calculation information. Payments 1 08/15/2023 EDUCATION STATE PAYMENT Payments TOTAL MUNICIPAL TAX 307.21 307.21 TAX SUMMARY MUNICIPAL STATE PAYMENT 307.21 307.21 TOTAL STATE PAYMENT	TOTAL TAYABI	F VALUE	170 200											
MUNICIPAL TAXES EDUCATION TAXES TAX RATE NAME TAX RATE x GRAND LIST = TAXES TAX RATE NAME TAX RATE x GRAND LIST = TAXES VILL TAX 0.1805 x1,702.00= 307.21 See reverse side for education tax rate calculation information. Payments 1 08/15/2023 EDUCATION STATE PAYMENT TOTAL MUNICIPAL TAX 307.21 307.21 TOTAL MUNICIPAL TAX 307.21 MUNICIPAL STATE PAYMENT 307.21 307.21 TOTAL STATE PAYMENT 307.21	-	-												
TAX RATE NAME TAX RATE x GRAND LIST = TAXES TAX RATE NAME TAX RATE x GRAND LIST = TAXES VILL TAX 0.1805 x1,702.00= 307.21 See reverse side for education information. See reverse side for education information. See reverse side for education information. VILL TAX 0.1805 x1,702.00= 307.21 See reverse side for education information. See reverse side for education information. VILL TAX 0.1805 x1,702.00= 307.21 Payments EDUCATION STATE PAYMENT 2 / / / TAX SUMMARY Municipal + Education 307.21 TOTAL MUNICIPAL TAX 307.21 307.21 307.21 TOTAL STATE PAYMENT	GRAND 1151 V		-											
See reverse side for education tax rate calculation information. Payments 1 08/15/2023 EDUCATION STATE PAYMENT 2 / / 3 / / TOTAL MUNICIPAL TAX 307.21 3 / / 4 / / 4 / /	TAX RATE NAME			TAXES	TAX	RATE	NAME				LIST =	TAXE		
1 08/15/2023 EDUCATION STATE PAYMENT 2 / / / TAX SUMMARY Municipal + Education Municipal + Education TOTAL MUNICIPAL TAX 307.21 3 / / / 4 / / /	VILL TAX	0.1805	x1,702.00=	307.2		tax	c rate c							
TOTAL MUNICIPAL TAX 307.21 3 / / TOTAL TAX 307.2 MUNICIPAL STATE PAYMENT 4 / / TOTAL STATE PAYMENT 307.2					1		15/2023		T	AX SUMI	MARY	on		
DETACH THE STUB BELOW AND RETURN WITH YOUR PAYMENT		MUNICIPAL STATE MUNICIPAL NET	PAYMENT TAX DUE		4		/ /	TOTAL S TOTAL	TOTA TATE PA NET TA	L TAX YMENT				

PAYMENT DUE	TAX YEAR
08/15/2023	2023
OWNER NAME	
ZLOTUCHA MICHAEL E	
PARCEL ID	
405-145-	
AMOUNT	
DUE	
AMOUNT	
PAID	